


Annex 2: Audit Survey Data



Contents

Balfour Map of audited spaces Score breakdown sheet	1 2
Individual surveys: Gasworks Pierhead Shapinsay Community School	3 8 13
Brinyan Map of audited spaces Score breakdown sheet Individual surveys: Cemetery Heritage Centre Pier Road Amenity Space War memorial	18 19 20 25 30 35
Burnside Flotta Map of audited spaces Score breakdown sheet Individual surveys: Burnside Flotta housing Burnside Flotta play area Flotta Community Centre Putting green	40 41 42 48 53 59
Burnside Harray Map of audited spaces Score breakdown sheet Individual surveys: Harray Community Centre	64 65 66
Burray Village Map of audited spaces Score breakdown sheet Individual surveys: Burray playground Burray Primary School Langatang Westlinks	71 72 73 79 84 89
Dounby Map of audited spaces Score breakdown sheets Quality score map Accessibility map Secondary code Playspace for children & teenagers map Natural space map Open space 2ha and over map Individual surveys: Dounby Primary School	94 95 97 98 99 100 101 102

Dounby Show Park Dounby Village Green Grip of Grunkahowe Ingleside Market Green Open space across from Post Office Open space at bus stop Quilco Smithfield	108 113 119 124 129 134 139 144 149
Eday Community School Map of audited spaces Score breakdown sheet Individual surveys: Eday Community School	154 155 156
Evie School Map of audited spaces Score breakdown sheet Individual surveys: Evie Primary School	161 162 163
Evie Village Map of audited spaces Score breakdown sheet Individual surveys: Evie churchyard Evie graveyard	168 169 170 175
Finstown Map of audited spaces Score breakdown sheets Quality score map Accessibility map Secondary code Playspace for children & teenagers map Natural space map Open space 2ha and over map Individual surveys: Acre Lea Evie Road Finstown cemetery Finstown community garden Finstown football pitches Finstown slip Firth Community Centre Firth Primary School Grimond Road junction Heddle Road Parkside	180 181 183 184 185 186 187 188 189 194 199 204 209 214 219 224 229 234 239
Kirkwall Map of audited spaces Score breakdown sheets Quality score map	244 245 252

Accessibility map	253
Secondary code	254
Playspace for children & teenagers map	255
Natural space map	256
Open space 2ha and over map	257
Individual surveys:	050
Back of Clumly	258
Back of Isbister Road and Wasdale Crescent	263
Bellevue Park	268
Berstane Road	273
Bignold Park	279
Brandyquoy Park Broadsands Play Area	284 289
Carters Park	294
Clumly	299
The Crafty	304
Crafty residential car park	309
Cromwell Road Banks	314
Earl's Palace	319
East Hill Quarry	326
East Road	331
Glaitness Primary School	336
Grainshore Road	341
Hordaland	346
Islands View Play Area	351
Islands View Road	356
King Haakon Street	362
Kirk Green	367
Kirkwall Library	372
Lynn Crescent	377
Lynn Park amenity area	382
Manse Road	387
The Meadows	392
Muddisdale Woods	398
Orkney College	403
Papdale East	408
Papdale East (tree planting)	413
Papdale Halls of Residence	418
Papdale Place	423
Papdale School	428
Papdale Wood The Peedie Sea	433
	438 443
Pickaguoy Loan Play Park	443 448
Pickaquoy Loan Play Park The Quadrant	453
Reid Crescent	458
Rope Walk	463
Royal Oak Road space	468
Rugby pitch	473
Sabiston Cresent	479
Scapa Crescent	485
Soulisquoy Place	490
St Magnus Churchyard	495
Summerdale Play Area	500
Sutherland	506

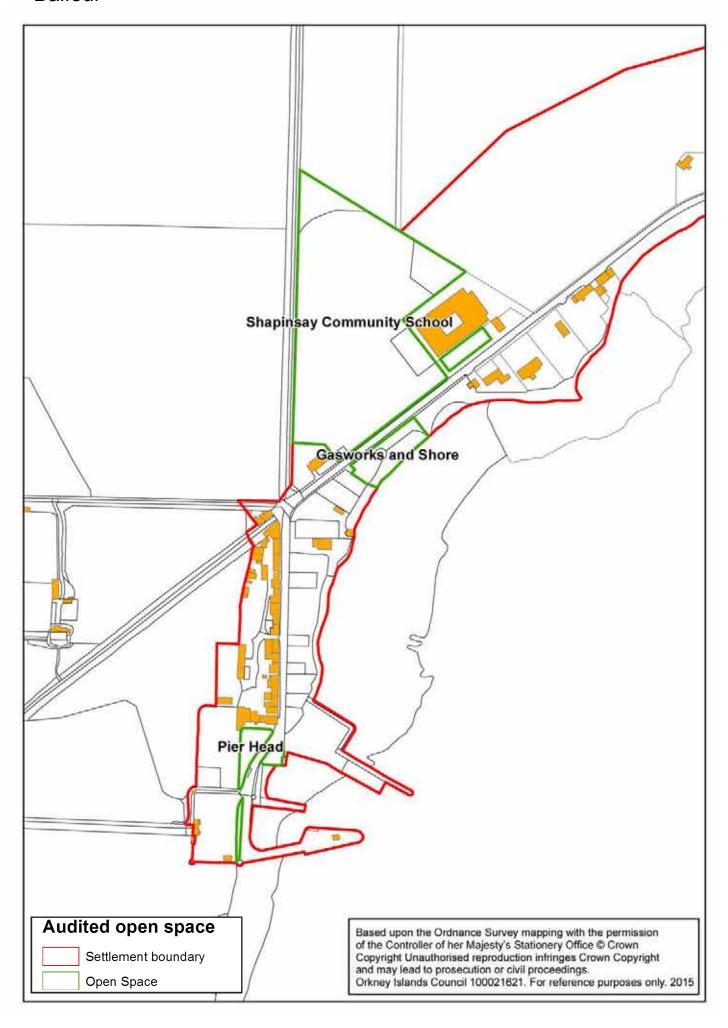
Sutherland Park Tankerness House Gardens Top of the Clay Loan Victoria Road Allotments Warrenfield Weyland Bay Weyland Bay amenity Willowburn	511 516 521 526 531 536 541 546
Lady Map of audited spaces Score breakdown sheet Individual surveys: War memorial	551 552 553
Longhope Map of audited spaces Score breakdown sheet Individual surveys: Community Hall Hoy and South Wall Health Centre St Colm's Play Park St Colm's Quadrant	558 559 560 565 570 575
Lyness Map of audited spaces Score breakdown sheet Individual surveys: Lyness Naval War Musuem Lyness Royal Naval Cemetery	580 581 582 587
Lyron Map of audited spaces Score breakdown sheet Individual surveys: Rendall Community Centre	592 593 594
North Walls Community School Map of audited spaces Score breakdown sheet Individual surveys: North Walls Community School	599 600 601
Orphir Village Map of audited spaces Score breakdown sheet Individual surveys: Millennium Garden Orphir Community Primary School Orphir Parish Church	606 607 608 613 618
The Palace Map of audited spaces Score breakdown sheet	623 624

Individual surveys:	
The Earl's Palace	625
St Magnus Churchyard	630
Pierowall Map of audited spaces Score breakdown sheet Individual surveys:	635 636
Gillpier Road Howanbrek and Lastigar Lady Kirk Graveyard	637 642 647
Pierowall shoreline Westray Community School Westray Heritage Centre	652 657 662
Rousay Community School Map of audited spaces	667
Score breakdown sheet Individual surveys:	668
Rousay Community School	669
Sanday Community School Map of audited spaces	675
Score breakdown sheet Individual surveys:	676
Sanday Community School	677
St Margaret's Hope Map of audited spaces	682
Score breakdown sheets Quality score map	683 684
Accessibility map Secondary code	685 686
Playspace for children & teenagers map Open space 2ha and over map	687 688
Individual surveys: Hope Community Play Park	689
Hope Community Flay Fark Hope Community School Marengo Community Garden	695 700
Thorfinn Place	705
St Mary's	
Map of audited spaces Score breakdown sheet	711 712
Individual surveys:	712
Bay of Ayre Graeme Park	718
Holm Play Park The Pier	723 728
Rockworks Football Pitch	733
Stenness Map of audited spaces	739
Score breakdown sheet	740

Individual surveys: Stenness Community Primary School	741
Stromness Map of audited spaces Score breakdown sheets Quality score map Accessibility map Secondary code Playspace for children & teenagers map	746 747 751 752 753 754
Natural space map Open space 2ha and over map Individual surveys:	755 756
Alfred Street Alfred Terrrace Allotments Back Road Citadel Citadel Crescent Citadel Drive Community Centre Play Area Croval Faravel amenity space Faravel Play Area Ferry Road Garson open space George Mackay Brown Memorial Garden Grieveship Brae Guardhouse Corner Hamnavoe Play Area Hamnavoe Shore Hillside Hillside Road Login's Well Lower Brinkies Brae Market Green playing fields Marwick Park Play Area Marwick playing fields Mayburn Court The Mill Burn Ness Ness Road North End Road Ogalby Pier Arts Centre Pumpwell Park South End Play Area Springfield Crescent Stromness Academy Stromness Community Centre	757 762 768 774 779 784 789 795 800 806 812 818 823 828 833 844 849 854 859 865 875 881 886 892 907 913 918 924 929 935 940 945 950
Stronsay Junior High School Map of audited spaces Score breakdown sheet	955 956

Individual surveys: Stronsay Junior High School	957
Toab Map of audited spaces	963
Score breakdown sheet Individual surveys:	964
St Andrews Primary School Toab Show Park	965 971
	971
Whitehall	
Map of audited spaces	976
Score breakdown sheet	977
Individual surveys:	
Amenity space	978
Play area	984
Additional material	
Open space survey template	989
Individual score criteria	994

Balfour



Balfour											
Reference	Name of Site	Management	PAN65 Typology	Sub Category	Scc	re crite	eria brea	Score criteria breakdown %	%	Overall Overall	Overall
					AWC	AA	BD	РА	CB	Score	score %
BA01	Gasworks	Unmanaged	6.7 Natural/Semi-	6.72 Open Semi-	7.5	25	20	25	99	27/26	48
			natural	natural							
			Greenspace								
BA02	Pier Head	Council	6.3 Amenity	6.33 Transport	75	63	95	63	45	44/76	28
			Greenspace								
BA03	Shapinsay	Council	6.2 Private	6.22 Schools	29	64	52	83	09	96/59	89
	Community		Gardens or								
	School		Grounds								
			6.4 Playspace for	1							
			Children and								
			Teenagers								
			6.5 Sports Areas	6.51 Playing Field							
				6.55 Other Sports							

Score criteria key:

AWC - Accessible and well connected; AA- Attractive and appealing; BD- Bio diverse supporting ecological networks; PA- Promote activity, health and wellbeing; and CB- Community benefits.

Open Space Survey Form

Site Description

Open Space: gasworks and	shore	Surve	yed by: Charlotte Slater
•	Managed by: Currently unmanaged?	y	Area: Shapinsay

Type of open space:

6.1 Public Parks and Gardens	6.6 Green Corridors	
6.2 Private Gardens or Grounds	6.7 Natural/Semi-Natural Greenspace	Х
6.3 Amenity Greenspace	6.8 Other Functional Greenspace	
6.4 Playspace for Children and Teenagers	6.9 Civic Space	
6.5 Sports Areas	6.10 Other Open Space	

Description:

Area of shore and rough grass next to the old gas works tower.



Boundary Features	The sea
• Wall	
Fence	
 Planting 	
 Landscape feature 	
Surfacing	Rough grass and rocky beach
• Hard	
Soft	
Landscaping/natural	The sea
features	
 Planting / vegetation / habitat 	
 Geology 	
Water body	

Other built features Club House Maintenance shed Play Equipment	Gas works tower
Facilities	n/a
• Sports grounds	
Toilets/ Changing roomSlipway	
Furniture	
Bins / Dog waste disposal	
Access/entrances	Open access
 Open Access 	
Gates (type)	
 Stiles 	
Paths	n/a
 Gravel 	
 Sealed 	
 Informal / desire lines 	
Car Parking	Area that could be used for parking next to the tower,
 Within the open spaces 	parking at the school across the road as well.
 In close proximity 	
None	
Signage	n/a
 Welcome 	
 Regulatory 	
Informative /	
interpretation	

Open Space Function:

Recreation Sports/Games Walking/Jogging/Running	walking
Art Education	wildlife
Sports/GamesWildlife/PlantsPlay formal / informalSocial	Wilding .
EventsLocal Agricultural ShowsMusic EventsTournaments / leagues	Bonfire night?

Visual Amenity Views within the site Views out of the site Open space provides a beneficial setting	Nice view out across the bay
Biodiversity Planted areas Natural areas	Shore line
Cultural/HistoricalWithin the siteView out of the siteOpen space provides a beneficial setting	Gas works tower built around 1856 to light the village and the castle. Some of the stone used to build the tower came from Notland Castle in Westray

Usage:

Usage:					
User Group:			X	Comments	
Children	Children			Not really used.	
Teenager/ Young Adult					
Adults					
Families					
Elderly					
When space is used:	X	Comments			
Morning		Not really u	ised		
Afternoon					
,					
Evening					
Seasonal Use:	X	Comments			
Spring		Not really u	ised		
Summer					
Autumn		-			
Winter					

Site Scoring - Quality Assessment

Scoring System:

4- Excellent	3. Good condition	2. Fair condition,	1. Poor condition,	0. Not fit for
condition, no	no immediate	minor maintenance	immediate	purpose/unsafe,
improvement	improvements.	required. See	maintenance	major action
necessary. Review	Review in 5yrs time.	actions.	required. See	required before use.
in 10yrs time.			actions.	See actions
-				immediately.

Accessible and well connected	Score	Comment	Potential Action
Well located, close to community	4	Across from school.	None required.
Disabled access	n/a	Disabled access not achievable on a site of this type.	None required.
Quality Paths, fit for purpose	n/a	No paths expected.	None required.
Accessible entrances in the right places	n/a	Open access.	None required.
Connected to path network/ core path	2	Path on the other side of the road but no safety issue on a quiet road	None required.
Good signage	n/a	No information needed.	None required.
Attractive and Appealing	Score	Comment	Potential Action
Attractive with positive image	3	Limited noise but on a quiet road, very little evidence of litter or vandalism.	None required.
Quality materials used	n/a	Not relevant.	None required.
Quality furniture Bins Cycle stands Seating	0	No furniture.	Seating could be considered
Quality equipment	n/a	None required.	None required.
Provide built facilities in clean, safe and usable condition	n/a	None required.	None required.
Contains attractive plants and landscape elements	1	Planting is mainly rough grass.	Could include various species of wild flowers to give colour to the space.
Well maintained (natural features)	1	Just left as rough grass.	More maintenance could be necessary if planted up.

Bio diverse supporting ecological networks	Score	Comment	Potential Action
Contribute positively to biodiversity (habitats and species)	1	Semi natural area in need of some maintenance.	Include more variety in the planting.
Contribute positively to landscape setting	2	Adequate relationship.	Planting could increase use of space and natural elements.
Connect with wider green networks	3	Integrated well into wider green network.	None required.
Promote activity, health and well being	Score	Comment	Potential Action
Provide diverse play, sport and recreational facilities	n/a	Not relevant.	None required.
Provide places for social interaction	1	Very little social interaction.	Creating seating area and planting area could increase social interaction within space.
Contains high quality appropriate and carefully sited facilities to meet user needs	n/a	None required.	None required.
Community benefits	Score	Comment	Potential Action
Safe and welcoming	4	No areas of poor visibility or entrapment points.	None required.
Appropriate lighting levels	n/a	None required.	None required.
Provide good routes to wider community facilities	2	Not connected to designated routes but quiet roads.	None required.
Sense of local identity and place	3	Good sense of local identity on site (gasworks) and through views to the surrounding area.	None required.
Opportunities for community involvement in management	0	No community involvement.	Community involvement could bring down maintenance costs.

Additional Comments:

Site has potential to be an interesting Greenspace with seating which leads on to the shore.

Open Space Survey Form

Site Description

Open Space: Pier head		Surve	yed by: Charlotte Slater
Ownership: Public	Managed by: Council		Area: Shapinsay

Type of open space:

6.1 Public Parks and Gardens		6.6 Green Corridors	
6.2 Private Gardens or Grounds		6.7 Natural/Semi-Natural Greenspace	
6.3 Amenity Greenspace	X	6.8 Other Functional Greenspace	
6.4 Playspace for Children and Teenagers		6.9 Civic Space	
6.5 Sports Areas		6.10 Other Open Space	

Description:Area of grass at the top of the pier



Boundary Features	Small bollards, stone wall
• Wall	
Fence	
 Planting 	
Landscape feature	
Surfacing	grass
Hard	
Soft	
Landscaping/natural	Sea
features	
 Planting / vegetation / habitat 	
 Geology 	
 Water body 	

Other built features Club House Maintenance shed Play Equipment	Ferry waiting room close by
Facilities Sports grounds Toilets/ Changing room Slipway Furniture Bins / Dog waste disposal	Toilets close by, seating
Access/entrances Open Access Gates (type) Stiles	Open access
PathsGravelSealedInformal / desire lines	n/a
Car ParkingWithin the open spacesIn close proximityNone	Parking on per and next to gatehouse
Signage Welcome Regulatory Informative / interpretation	Sign for waiting room and toilets.

Open Space Function:

Recreation	n/a
Education Sports/Games Wildlife/Plants Play formal / informal Social	Informal play, social, wildlife
Events Local Agricultural Shows Music Events Tournaments / leagues	n/a

Visual Amenity Views within the site Views out of the site Open space provides a beneficial setting	Views out across the bay
BiodiversityPlanted areasNatural areas	Only grass
Cultural/HistoricalWithin the siteView out of the siteOpen space provides a beneficial setting	Cannons for some historical significance, view to the gatehouse and douche.

Usage:

Usage:				
User Group:			X	Comments
Children			Not sure if space is really used much	
Teenager/ Young Adult				
Adults				-
Families				
Elderly				
When space is used:	X	Comments		I
Morning		Not sure if s	space is	s really used much
Afternoon				
Evening				
Seasonal Use:	X	Comments		
Spring		Not sure if s	space is	s really used much
Summer				
Autumn		_		
Winter				

Site Scoring - Quality Assessment

Scoring System:

4- Excellent	3. Good condition	2. Fair condition,	1. Poor condition,	0. Not fit for
condition, no	no immediate	minor maintenance	immediate	purpose/unsafe,
improvement	improvements.	required. See	maintenance	major action
necessary. Review	Review in 5yrs time.	actions.	required. See	required before use.
in 10yrs time.			actions.	See actions
-				immediately.

Accessible and well connected	Score	Comment	Potential Action	
Well located, close to community	4	At the top of the pier.	None required	
Disabled access	3	Good disabled access.	None required	
Quality Paths, fit for purpose	n/a	No paths but quiet road.	None required	
Accessible entrances in the right places	n/a	Open access.	None required	
Connected to path network/ core path	n/a	No paths but quiet roads.	None required	
Good signage	2	Information for the waiting room and toilets.	None required	
Attractive and Appealing	Score	Comment	Potential Action	
Attractive with positive image	3	Limited noise but on a quiet road, very little evidence of litter or vandalism	None required	
Quality materials used	2	Suitable materials used.	None required	
Quality furniture Bins Cycle stands Seating	3	Good provision of seating and bins in adequate condition.	None required	
Quality equipment	n/a	Not relevant.	None required	
Provide built facilities in clean, safe and usable condition	3	Toilets and waiting room in good condition.	None required	
Contains attractive plants and landscape elements	1	Mainly grass.	Incorporating more planting in space.	
Well maintained (natural features)	3	Grass well maintained.	None required	

Bio diverse supporting ecological networks	Score	Comment	Potential Action
Contribute positively to biodiversity (habitats and species)	0	Opportunity to support biodiversity not taken, mainly grass.	Including more planting in space.
Contribute positively to landscape setting	2	Adequate relationship.	Including more planting could create a better balance between elements.
Connect with wider green networks	4	Integrated well.	None required
Promote activity, health and well being	Score	Comment	Potential Action
Provide diverse play, sport and recreational facilities	n/a	Not relevant.	None required
Provide places for social interaction	2	Some social interaction	None required currently.
Contains high quality appropriate and carefully sited facilities to meet user needs	3	Good facilities sited appropriately for most users.	None required
Community benefits	Score	Comment	Potential Action
Safe and welcoming	4	No areas of poor visibility or entrapment points.	None required
Appropriate lighting levels	0	No lighting.	Something quite interesting could be done with lighting in the area.
Provide good routes to wider community facilities	2	Not connected to designated routes but quiet roads.	None required
Sense of local identity and place	3	Good sense of local identity and place on site and through views to surrounding area.	None required
Opportunities for community involvement in management	0	No community involvement.	Community involvement could reduce maintenance costs.

Additional Comments:

Is pleasant enough but some planting could bring a bit of variety into the space.

Open Space Survey Form

Site Description

Open Space: Shapinsay Community School			Surveyed by: Charlotte Slater	
Ownership: Public	wnership: Public Managed by: Council		Area: Shapinsay	

Type of open space:

6.1 Public Parks and Gardens		6.6 Green Corridors	
6.2 Private Gardens or Grounds		6.7 Natural/Semi-Natural Greenspace	
6.3 Amenity Greenspace		6.8 Other Functional Greenspace	
6.4 Playspace for Children and Teenagers	Х	6.9 Civic Space	
6.5 Sports Areas	Х	6.10 Other Open Space	

Description:
Playing field, play area and netball court.



Boundary FeaturesWallFencePlantingLandscape feature	Stone/ concrete block wall
Surfacing • Hard • Soft	Grass, tarmac
Landscaping/natural features Planting / vegetation / habitat Geology Water body	Shrubs, hedging

Other built features Club House Maintenance shed Play Equipment	Play equipment
Facilities Sports grounds Toilets/ Changing room Slipway Furniture Bins / Dog waste disposal	Playing field, netball court, toilets/ changing rooms in school.
Access/entrances Open Access Gates (type) Stiles	Gates
Paths Gravel Sealed Informal / desire lines	Tarmac
Car ParkingWithin the open spacesIn close proximityNone	At the front and side of the school
SignageWelcomeRegulatoryInformative / interpretation	Signs for the school.

Open Space Function:

Recreation Sports/Games Walking/Jogging/Running Art	Sports/games
Education Sports/Games Wildlife/Plants Play formal / informal Social	Sports/games, play, social
EventsLocal Agricultural ShowsMusic EventsTournaments / leagues	Football, Agricultural show

Visual Amenity Views within the site Views out of the site Open space provides a beneficial setting	Nice views out across the bay
Biodiversity	
Planted areasNatural areas	
• Natural areas	
Cultural/Historical	Annual agricultural show
Within the site	
 View out of the site 	
 Open space provides a 	
beneficial setting	

Usage:

Usage:				
User Group:			X	Comments
Children		Х	Mainly children but used by all user groups	
Teenager/ Young Adult			Х	during the show.
Adults			Х	
Families			Х	
Elderly			Х	
When space is used:	X	Comments		
Morning	Х	Mainly durin	ng brea	ks
Afternoon	X	_		
Evening				
Seasonal Use:	X	Comments		
Spring	Х	All year rou	nd	
Summer	X			
Autumn	X	_		
Winter	X			

Site Scoring - Quality Assessment

Scoring System:

4- Excellent	3. Good condition	2. Fair condition,	1. Poor condition,	0. Not fit for
condition, no	no immediate	minor maintenance	immediate	purpose/unsafe,
improvement	improvements.	required. See	maintenance	major action
necessary. Review	Review in 5yrs time.	actions.	required. See	required before use.
in 10yrs time.			actions.	See actions
				immediately.

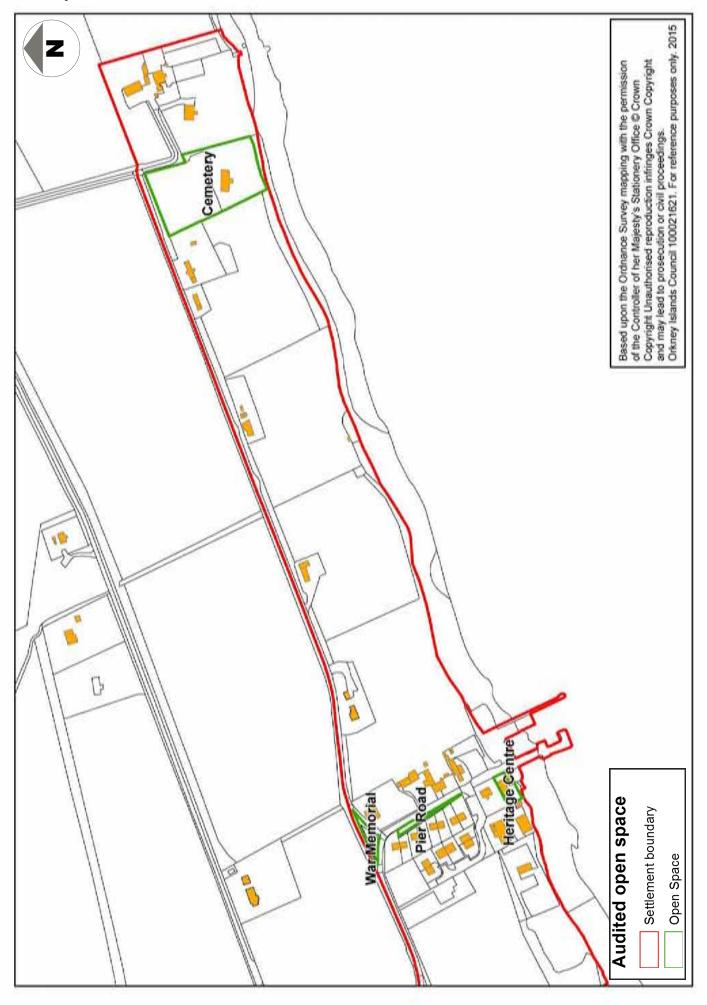
Accessible and well connected	Score	Comment	Potential Action
Well located, close to community	3	On the edge of the village.	None required.
Disabled access	3	Good disabled access.	None required.
Quality Paths, fit for purpose	2	Suitable materials.	None required.
Accessible entrances in the right places	3	Entry points in good location, accessible and in good condition,	None required.
Connected to path network/ core path	3	Paths to and through the site, some road crossing but no safety issues.	None required.
Good signage	2	Signage for the school building, signs on one gate for play area.	None required currently.
Attractive and Appealing	Score	Comment	Potential Action
Attractive with positive image	3	Right next to a road but quiet road.	None required.
Quality materials used	3	Good quality materials used.	None required.
Quality furniture Bins Cycle stands Seating	2	Seating and bins in average condition.	None required.
Quality equipment	3	Equipment and surface in good condition.	None required.
Provide built facilities in clean, safe and usable condition	3	Toilets within school None required. building.	
Contains attractive plants and landscape elements	2	Some variety of planting but could be improved. More variety in pla	
Well maintained (natural features)	2	Grass cut well but many of the young saplings being over grown or coming through tree guards.	Some maintenance on the trees needed.

Bio diverse supporting ecological networks	Score	Comment	Potential Action
Contribute positively to biodiversity (habitats and species)	2	Vegetation mainly managed for informal amenity, in adequate condition.	Maintenance on trees needed, additional species of planting could be added.
Contribute positively to landscape setting	3	Good balance between elements.	None required.
Connect with wider green networks	4	Integrated well into wider green network.	None required.
Dromate activity, health and	Coore	Commont	Potential Action
Promote activity, health and well being	Score	Comment	Potential Action
Provide diverse play, sport and recreational facilities	4	Very good balance of activities for various user groups.	None required.
Provide places for social interaction	3	Good opportunity for social interaction.	None required.
Contains high quality appropriate and carefully sited facilities to meet user needs	3	Good facilities sited appropriately for most users.	None required.
Community benefits	Score	Comment	Potential Action
Safe and welcoming		No areas of poor visibility or entrapment points.	None required.
Appropriate lighting levels	2	Appropriate lighting at entrance points and along main routes.	
Provide good routes to wider	3	Good connection to	None required.
community facilities		designated routes.	
Sense of local identity and place	3	Good sense of local identity and place on site and through views to surrounding area.	None required.
Opportunities for community involvement in management	0?	No community involvement.	Community involvement could reduce maintenance costs.

Additional Comments:

Additional Comments.
Good school ground, natural area in need of some maintenance.

Brinyan



Brinyan											
Reference	Name of Site	Management	PAN65 Typology	Sub Category	າວຽ	ore crite	Score criteria breakdown %	kdown	%		Overall
					AWC	AA	BD	РА	CB	Score	score %
BR01	Cemetery	Private	6.7 Natural/Semi-	6.72 Open Semi-	69	9	20	25	99	40/68	29
			natural	natural							
			Greenspace								
			6.8 Other								
			Functional	6.83 Cemetery							
			Greenspace								
BRO2	Heritage Centre	Council	6.9 Civic Space	-	02	75	28	63	99	23/80	99
BRO3	Pier Road	Council	6.3 Amenity	6.31 Residential	69	20	38	20	20	34/64	53
	Amenity Space		Greenspace								
BR04	War Memorial	Council	6.10 Other Open	-	<u> </u>	45	28	25	20	38/72	53
			Space								

Score criteria key:

AWC - Accessible and well connected; **AA**- Attractive and appealing; **BD**- Bio diverse supporting ecological networks; **PA**- Promote activity, health and wellbeing; and **CB**- Community benefits.

Open Space Survey Form

Site Description

Open Space: Cemetery		Surveyed by: Alan Muir	
Ownership: Private	Managed by: Private		Area: Brinyan

Type of open space:

6.1 Public Parks and Gardens	6.6 Green Corridors	
6.2 Private Gardens or Grounds	6.7 Natural/Semi-Natural Greenspace	Х
6.3 Amenity Greenspace	6.8 Other Functional Greenspace	Х
6.4 Playspace for Children and Teenagers	6.9 Civic Space	
6.5 Sports Areas	6.10 Other Open Space	

Description:Cemetery along from harbour.



Boundary Features • Wall • Fence • Planting • Landscape feature	Mainly stone wall with edge along coast open.
Surfacing	Mainly grass with some concrete plinths.
Hard	
• Soft	
Landscaping/natural	Mainly grass with areas of flowering to the south
features	including Heather.
 Planting / vegetation / habitat 	
Geology	
 Water body 	

Other built features Club House Maintenance shed Play Equipment	Stone building for sale on the site. Gravestones too.
Facilities	N/A
 Sports grounds 	
Toilets/ Changing room Slipwoy	
SlipwayFurniture	
Bins / Dog waste disposal	
Access/entrances	Aluminium gate fixed in place by rope.
 Open Access 	
Gates (type)	
Stiles	
Paths	N/A
 Gravel 	
 Sealed 	
 Informal / desire lines 	
Car Parking	None within close proximity.
 Within the open spaces 	
 In close proximity 	
None	
Signage	Writing on gravestones.
• Welcome	
 Regulatory 	
Informative /	
interpretation	

Open Space Function:

Recreation Sports/Games Walking/Jogging/Running Art	Walking.
Education Sports/Games Wildlife/Plants Play formal / informal Social	N/A
Events Local Agricultural Shows Music Events Tournaments / leagues	Funerals.

 Visual Amenity Views within the site Views out of the site Open space provides a beneficial setting 	Of coast and wider landscape.
BiodiversityPlanted areasNatural areas	Semi-natural area to the south. Otherwise mainly grass with some flowers at various gravestones.
 Cultural/Historical Within the site View out of the site Open space provides a beneficial setting 	View of coast and opposing harbour of Wyre

Usage:

Usage:				
User Group:			X	Comments
Children				Does not look used.
Teenager/ Young Adult				
Adults				
Families				
Elderly				
When space is used:	Х	Comments		1
Morning				
Afternoon				
Alternoon				
Evening				
Seasonal Use:	X	Comments		
Spring				
Summer				
Autumn				
Winter				

Site Scoring - Quality Assessment

Scoring System:

4- Excellent	3. Good condition	2. Fair condition,	1. Poor condition,	0. Not fit for
condition, no	no immediate	minor maintenance	immediate	purpose/unsafe,
improvement	improvements.	required. See	maintenance	major action
necessary. Review	Review in 5yrs time.	actions.	required. See	required before use.
in 10yrs time.			actions.	See actions
-				immediately.

Accessible and well connected	Score	Comment	Potential Action
Well located, close to community	3	Bus stop not realistic for isle context.	None required.
Disabled access	2	Level access but grass may be difficult when wet.	Addition of harder surfacing may be unrealistic in natural context.
Quality Paths, fit for purpose	N/A	Not relevant.	None required.
Accessible entrances in the right places	3	Lack of a fixed gate/ This has since been resolved and replaced.	None required.
Connected to path network/ core path	3	Lack of pavement route in keeping with surrounding context.	None required.
Good signage	N/A	Not relevant as gravestones are of a private nature.	None required.
Attractive and Appelling	Score	Comment	Potential Action
Attractive and Appealing			
Attractive with positive image	4	Very tranquil space off sea.	None required.
Quality materials used	3	Range of gravestones and boundary materials to a good standard.	None required.
Quality furniture Bins Cycle stands Seating	1	Could enhance space with some form of seating to take advantage of context.	Addition of seating.
Quality equipment	N/A	Not relevant.	None required.
Provide built facilities in clean, safe and usable condition	N/A	Not relevant.	None required.
Contains attractive plants and landscape elements	2	Semi-natural flowering adds to space but could be enhanced.	Add planting to semi-natural area.
Well maintained (natural features)	3	Overall grass is well maintained with some weeds.	None required.

Bio diverse supporting ecological networks	Score	Comment	Potential Action
Contribute positively to biodiversity (habitats and species)	2	Additional planting throughout space should enhance this.	Additional planting.
Contribute positively to landscape setting	1	Difficult due to connotations of graveyard.	Seating and planting actions should aid this.
Connect with wider green networks	3	A bit distant from harbour but well connected.	None required.
Promote activity, health and well being	Score	Comment	Potential Action
Provide diverse play, sport and recreational facilities	N/A	Not relevant.	None required.
Provide places for social interaction	1	Graveyard context hinders this.	Seating and planting actions should help this.
Contains high quality appropriate and carefully sited facilities to meet user needs	N/A	Not relevant.	None required.
Community benefits	Score	Comment	Potential Action
Safe and welcoming	3	Building obscures visibility within otherwise open space.	None required.
Appropriate lighting levels	N/A	Not relevant.	None required.
Provide good routes to wider community facilities	2	Public transport links less applicable within isle context albeit space is a short walk from harbour.	None required.
Sense of local identity and place	3	Views aid this.	None required.
Opportunities for community involvement in management	1	In terms of tending to gravestones. Could be useful to determine how best to use the space.	Check feasibility with community.

Additional Comments:

Despite being a cemetery, the natural context of the space in terms of the expanse of grass, semi-natural flowering and coastal views provide a unique setting. Some form of encouragement towards the coastal part of the space whether through an informal stone/gravel path, potentially running from the main gated entry point, could provide a pleasant seating opportunity. Otherwise additional planting the only potential action to be considered.

Open Space Survey Form

Site Description

Open Space: Heritage Centre			Surveyed by: Charlotte Slater	
·	Managed by: Orkney Islands Council?		Area: Brinyan	

Type of open space:

6.1 Public Parks and Gardens	6.6 Green Corridors	
6.2 Private Gardens or Grounds	6.7 Natural/Semi-Natural Greenspace	
6.3 Amenity Greenspace	6.8 Other Functional Greenspace	
6.4 Playspace for Children and Teenagers	6.9 Civic Space	Х
6.5 Sports Areas	6.10 Other Open Space	

Description:

Area of paving, seating and shrubs at the back of the heritage centre.



Boundary FeaturesWallFencePlantingLandscape feature	Shrubs and rope fence
Surfacing • Hard • Soft	Paving slabs
Landscaping/natural features Planting / vegetation / habitat Geology Water body	Shrubs.

Other built features Club House Maintenance shed Play Equipment	n/a
Facilities Sports grounds Toilets/ Changing room Slipway Furniture Bins / Dog waste disposal	Picnic bench
Access/entrances Open Access Gates (type) Stiles	Open access
PathsGravelSealedInformal / desire lines	Paving slabs
Car ParkingWithin the open spacesIn close proximityNone	In close proximity.
Signage Welcome Regulatory Informative / interpretation	Signage for heritage centre.

Open Space Function:

opon opass i anstrom	
Recreation Sports/Games Walking/Jogging/Running Art	n/a
Education Sports/Games Wildlife/Plants Play formal / informal Social	n/a
Events Local Agricultural Shows Music Events Tournaments / leagues	n/a

Visual Amenity Views within the site Views out of the site Open space provides a beneficial setting	Shrubs give some amenity, views out to sea.
Biodiversity Planted areas Natural areas	Shrubs.
Cultural/HistoricalWithin the siteView out of the siteOpen space provides a beneficial setting	n/a

Usage:					
User Group:			X	Comments	
Children				Mainly by tourists I would think, but not	
Teenager/ Young Adult				actually signposted.	
Adults					
Families					
Elderly					
When space is used:	X	Comments			
Morning		A sun trap around lunch time			
Afternoon	X				
Evening					
Seasonal Use:	X	Comments			
Spring		Mainly in su	mmer.		
Summer	X	_			
Autumn					
Winter		_			
Winter					

Site Scoring - Quality Assessment

Scoring System:

4- Excellent	3. Good condition	2. Fair condition,	1. Poor condition,	0. Not fit for
condition, no	no immediate	minor maintenance	immediate	purpose/unsafe,
improvement	improvements.	required. See	maintenance	major action
necessary. Review	Review in 5yrs time.	actions.	required. See	required before use.
in 10yrs time.			actions.	See actions
-				immediately.

Accessible and well connected	Score	Comment	Potential Action
Well located, close to community	4	In the centre of the village.	None required.
Disabled access	3	Disabled access, no designate disabled bays, good surfacing.	None required.
Quality Paths, fit for purpose	3	Path generally very good	None required.
Accessible entrances in the right places	n/a	Open access.	None required.
Connected to path network/ core path	2	Path within site.	None required.
Good signage	2	Sign for heritage centre and toilets.	None required currently.
Attractive and Appealing	Score		Potential Action
Attractive with positive image	3	Site located away from roads, very little evidence of vandalism/ litter.	None required.
Quality materials used	3	Good quality materials used.	None required.
Quality furniture Bins Cycle stands Seating	2	Picnic bench in good condition, no bins provided.	A bin could be provided but no essential.
Quality equipment	n/a	Not relevant.	None required.
Provide built facilities in clean, safe and usable condition	4	Toilets inside the heritage centre.	None required.
Contains attractive plants and landscape elements	3	Planting is appealing and varied and gives quality to the space.	None required.
Well maintained (natural features)	3	Planting well maintained, grass cleanly cut.	None required.

Bio diverse supporting ecological networks	Score	Comment	Potential Action
Contribute positively to biodiversity (habitats and species)	2	Vegetation mainly for informal amenity.	Could do more planting for biodiversity at the front of the centre.
Contribute positively to landscape setting	2	Adequate relationship.	None required.
Connect with wider green networks	3	Integrated well into wider green network.	None required.
Promote activity, health and well being	Score	Comment	Potential Action
Provide diverse play, sport and recreational facilities	n/a	Not relevant.	None required.
Provide places for social interaction	2	Some social interaction.	None required.
Contains high quality appropriate and carefully sited facilities to meet user needs	3	Good facilities sited appropriately for most users.	None required.
Community benefits	Score	Comment	Potential Action
Safe and welcoming	4	No areas of poor visibility or entrapment points.	None required.
Appropriate lighting levels	n/a	None required.	None required.
Provide good routes to wider community facilities	2	Not connected to designated routes but quiet roads.	None required.
Sense of local identity and place	3	Good sense of local None require identity and place on site and through views to surrounding area.	
Opportunities for community involvement in management	0	No community involvement.	Could be community involvement in planting up the area at the front of the heritage centre.

Additional Comments:

A nice suntrap with a good view of the pier. Heritage centre has interesting displays about the island.

Open Space Survey Form

Site Description

Open Space: Pier Road Amenity Space			Surveyed by: Charlotte Slater		
Ownership: Public	Managed by: Council		Area: Brinyan		

Type of open space:

6.1 Public Parks and Gardens		6.6 Green Corridors	
6.2 Private Gardens or Grounds		6.7 Natural/Semi-Natural Greenspace	
6.3 Amenity Greenspace	Х	6.8 Other Functional Greenspace	
6.4 Playspace for Children and Teenagers		6.9 Civic Space	
6.5 Sports Areas		6.10 Other Open Space	

Description:

Linear area of grass in front of housing.



 Wall Fence Planting Landscape feature	Garden fences
Surfacing • Hard • Soft	Grass, tarmac
Landscaping/natural	Grass
features	
Planting / vegetation / habitat	
 Geology 	
 Water body 	

Other built features Club House Maintenance shed Play Equipment	n/a
 Facilities Sports grounds Toilets/ Changing room Slipway Furniture Bins / Dog waste disposal 	n/a
	Open access
PathsGravelSealedInformal / desire lines	Tarmac
Car ParkingWithin the open spacesIn close proximityNone	Residential parking close by
Signage Welcome Regulatory Informative / interpretation	n/a

Open Space Function:

open opace i anotion.	-
Recreation Sports/Games Walking/Jogging/Running Art	Walking
Education Sports/Games Wildlife/Plants Play formal / informal Social	n/a
Events Local Agricultural Shows Music Events Tournaments / leagues	n/a

Visual Amenity Views within the site Views out of the site Open space provides a beneficial setting	Some views to surrounding countryside
BiodiversityPlanted areasNatural areas	Only grass
Cultural/HistoricalWithin the siteView out of the siteOpen space provides a beneficial setting	n/a

Usage:				
User Group:			X	Comments
Children				Path will be used by residents.
Teenager/ Young Adult				
Adults				
Families				
Elderly				-
When space is used:	X	Comments		
Morning		Not really u	sed.	
Afternoon				
Evening		_		
Seasonal Use:	X	Comments		
Spring		Not really u	sed.	
Summer				
Autumn				
Winter				
		1		

Site Scoring - Quality Assessment

Scoring System:

4- Excellent	3. Good condition	2. Fair condition,	1. Poor condition,	0. Not fit for
condition, no	no immediate	minor maintenance	immediate	purpose/unsafe,
improvement	improvements.	required. See	maintenance	major action
necessary. Review	Review in 5yrs time.	actions.	required. See	required before use.
in 10yrs time.			actions.	See actions
-				immediately.

Accessible and well connected	Score	Comment	Potential Action
Well located, close to community	4	In the front of housing.	None required.
Disabled access	2	Some disabled access.	None required.
Quality Paths, fit for purpose	3	Path generally good.	None required.
Accessible entrances in the right places	n/a	Open access.	None required.
Connected to path network/ core path	2	Path through site.	None required.
Good signage	n/a	No information needed.	None required.
Attractive and Appealing	Score	Comment	Potential Action
Attractive with positive image	3	Some noise, located right next to a road, no evidence of litter/vandalism.	None required.
Quality materials used	2	Suitable materials used.	None required.
Quality furniture Bins Cycle stands Seating	n/a	None required.	None required.
Quality equipment	n/a	None required.	None required.
Provide built facilities in clean, safe and usable condition	n/a	Not relevant.	None required.
Contains attractive plants and landscape elements	0	Only grass. Could consider altern planting.	
Well maintained (natural features)	3	Grass cut well.	None required.

Bio diverse supporting ecological networks	Score	Comment	Potential Action
Contribute positively to biodiversity (habitats and species)	0	Only grass.	Including other planting could improve biodiversity of site.
Contribute positively to landscape setting	n/a	None relevant.	None required.
Connect with wider green networks	3	Integrated well.	None required.
Promote activity, health and well being	Score	Comment	Potential Action
Provide diverse play, sport and recreational facilities	n/a	Not purpose of site.	None required.
Provide places for social interaction	2	Some social interaction.	None required.
Contains high quality appropriate and carefully sited facilities to meet user needs	n/a	Not relevant.	None required.
Community benefits	Score	Comment	Potential Action
Safe and welcoming	4	No areas of poor visibility None required or entrapment points.	
Appropriate lighting levels	2	Lighting over road gives some lighting on the path.	None required.
Provide good routes to wider community facilities	2	Not connected to None require designated routes but quite roads.	
Sense of local identity and place	2	Small sense of local identity and place through views to surrounding area. Including planting in s give it a sense of plate identity.	
Opportunities for community involvement in management	0	No community involvement.	None required currently.

Additional Comments:

Some planting could brighten up space, not really big enough to do much else with.

Open Space Survey Form

Site Description

Open Space: War Memorial			Surveyed by: Alan Muir		
Ownership: Council	Ownership: Council Managed by: Council				

Type of open space:

6.1 Public Parks and Gardens	6.6 Green Corridors	
6.2 Private Gardens or Grounds	6.7 Natural/Semi-Natural Greenspace	
6.3 Amenity Greenspace	6.8 Other Functional Greenspace	
6.4 Playspace for Children and Teenagers	6.9 Civic Space	
6.5 Sports Areas	6.10 Other Open Space	Х

Description:
Enclosed area composed of trees around war memorial.



Boundary Features	Stone wall with coping stones and wrought iron railings.
• Wall	
Fence	
 Planting 	
 Landscape feature 	
Surfacing	Planting situated around concrete plinth of war
Hard	memorial.
Soft	
Landscaping/natural	Various flowering amongst trees.
features	
 Planting / vegetation / habitat 	
 Geology 	
Water body	

Other built features Club House Maintenance shed Play Equipment	War memorial commemorating first and second world wars.
Facilities Sports grounds Toilets/ Changing room Slipway Furniture Bins / Dog waste disposal	N/A
Access/entrances Open Access Gates (type) Stiles	Wrought iron gate.
PathsGravelSealedInformal / desire lines	Concrete surface around war memorial.
Car ParkingWithin the open spacesIn close proximityNone	Within driveway of nearby house.
SignageWelcomeRegulatoryInformative / interpretation	Writing on war memorial.

Open Space Function:

opon opaco i anonom	
Recreation	N/A
Education Sports/Games Wildlife/Plants Play formal / informal Social	N/A
EventsLocal Agricultural ShowsMusic EventsTournaments / leagues	Remembrance day.

 Visual Amenity Views within the site Views out of the site Open space provides a beneficial setting 	Can view wider open landscape in between trees.
BiodiversityPlanted areasNatural areas	Trees and flowering.
Cultural/HistoricalWithin the siteView out of the siteOpen space provides a beneficial setting	War memorial.

Usage:

Usage:				
User Group:			X	Comments
Children				Does not look used with remembrance day only exception possibly.
Teenager/ Young Adult				
Adults				
Families				
Elderly				
When space is used:	X	Comments		
Morning				
Afternoon				
Evening				
Seasonal Use:	X	Comments		
Spring				
Summer				
Autumn				
Winter				

Site Scoring - Quality Assessment

Scoring System:

4- Excellent	3. Good condition	2. Fair condition,	1. Poor condition,	0. Not fit for
condition, no	no immediate	minor maintenance	immediate	purpose/unsafe,
improvement	improvements.	required. See	maintenance	major action
necessary. Review	Review in 5yrs time.	actions.	required. See	required before use.
in 10yrs time.			actions.	See actions
				immediately.

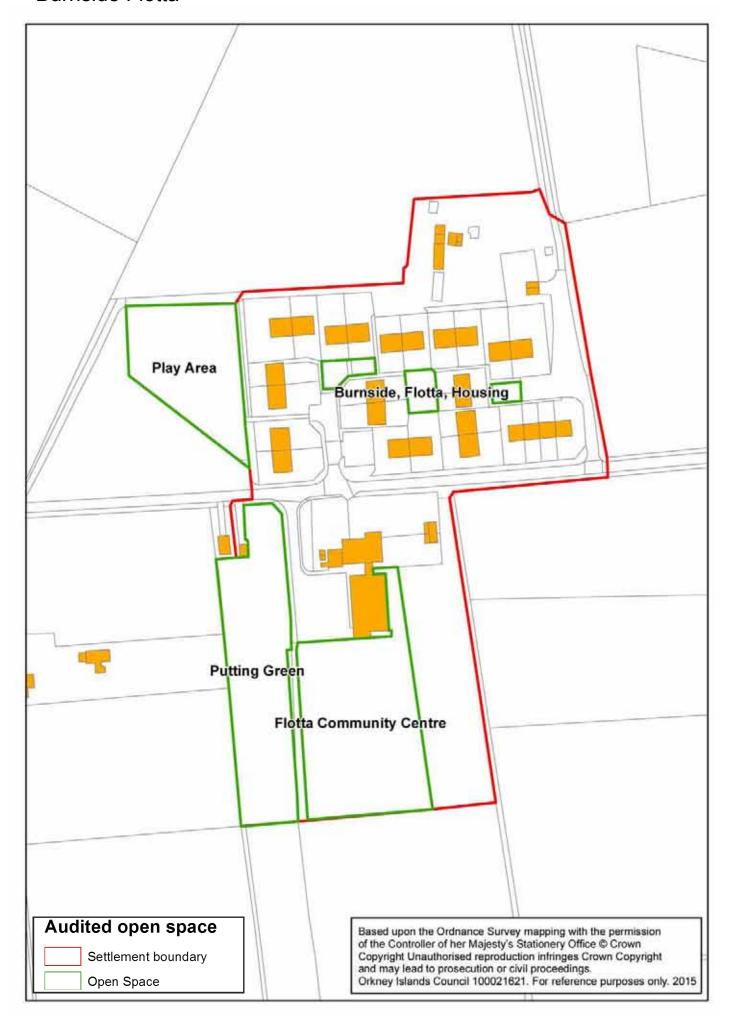
Accessible and well	Score	Comment	Potential Action
connected			
Well located, close to community	3	Close to harbour. Lack of bus link not realistic for isle context.	None required.
Disabled access	N/A	Scale of site makes this difficult to achieve without significant alterations.	None required.
Quality Paths, fit for purpose	2	Cracks and overgrown vegetation an issue.	Infill cracks in concrete.
Accessible entrances in the right places	2	Steps restrict accessibility.	Could add ramp or create level access from rear.
Connected to path network/ core path	3	Lack of pavements in keeping with surrounding context.	None required.
Good signage	3	Information on war memorial albeit some writing faded.	Enquire about possible restoration work.
Attractive and Appealing	Score		Potential Action
Attractive with positive image	3	Overgrown planting detracts from otherwise peaceful space.	Maintain planting.
Quality materials used	2	Cracking in concrete.	Infill cracks.
Quality furniture Bins Cycle stands Seating	1	Seating could be added in what is a rare naturally sheltered enclosed space off the harbour.	Add bench either side of memorial.
Quality equipment	N/A	Not relevant.	None required.
Provide built facilities in clean, safe and usable condition	N/A	Not relevant.	None required.
Contains attractive plants and landscape elements	2	Numerous weeds and overgrowth detract from pleasing flower elements.	Maintain planting.
Well maintained (natural features)	1	Looks neglected, requires maintenance.	Resolve maintenance issues.

Bio diverse supporting ecological networks	Score	Comment	Potential Action
Contribute positively to biodiversity (habitats and species)	2	Variety of planting is good but needs maintenance which could allow further planting to be added.	Additional planting once maintenance issues are resolved.
Contribute positively to landscape setting	1	Could benefit from encouraging people to use the space.	Seating and maintenance actions should aid this.
Connect with wider green networks	4	Grass verges connect to nearby spaces.	None required.
Promote activity, health and well being	Score	Comment	Potential Action
Provide diverse play, sport and recreational facilities	N/A	Not relevant.	None required.
Provide places for social interaction	1	Nature of isle context makes this difficult but could be improved.	Seating and maintenance actions should aid this.
Contains high quality appropriate and carefully sited facilities to meet user needs	N/A	Not relevant.	None required.
Community bondito	Score	Comment	Potential Action
Community benefits Safe and welcoming	3	Trees obscure space but only to a limited extent.	None required.
Appropriate lighting levels	N/A	Not relevant.	None required.
Provide good routes to wider community facilities	3	Public transport less applicable, but space is near ferry terminal.	None required.
Sense of local identity and place	2	Limited views. Could aid with local information.	Map/information about area beyond memorial and harbour.
Opportunities for community involvement in management	0	Potential to be informal community garden space albeit at a small scale.	Check feasibility with local community.

Additional Comments:

Quality of concrete plinth surface and maintenance of planting are key issues. Surrounding trees may be reason behind fading signage due to run off in wet conditions. Repairing memorial writing, adding seating and local information in conjunction with these should enable a good sheltered space to be created. Some community involvement would help this further.

Burnside Flotta



Burnside Flotta	lotta										
Reference	Name of Site	Management	PAN65 Typology	Sub Category	Sci	ore crite	Score criteria breakdown %	kdown	%	Overall Overall	Overall
					AWC	AA	ВД	PA	CB	score	score %
FL01	Burnside Flotta	Council	6.3 Amenity	6.31 Residential	20	32	33	20	22	32/72	44
	Housing		Greenspace								
FL02	Burnside Flotta	Council	6.4 Playspace for	_	20	29	22	75	81	56/84	29
	Play Area		Children and								
			Teenagers								
FL03	Flotta	Flotta	6.5 Sports Areas	6.51 Playing Field	71	89	89	75	88	58/84	69
	Community	Community									
	Centre	Association									
FL04	Putting Green	Flotta	6.5 Sports Areas	6.52 Golf Course	69	22	2 9	75	81	62/84	74
		Community									
		Council									

Score criteria key:

AWC - Accessible and well connected; AA- Attractive and appealing; BD- Bio diverse supporting ecological networks; PA- Promote activity, health and wellbeing; and CB- Community benefits.

41

Open Space Survey Form

Site Description

			Surveyed by: Alan Muir	
Ownership: Council	Managed by: Council		Area: Burnside Flotta	

Type of open space:

6.1 Public Parks and Gardens		6.6 Green Corridors	
6.2 Private Gardens or Grounds		6.7 Natural/Semi-Natural Greenspace	
6.3 Amenity Greenspace	X	6.8 Other Functional Greenspace	
6.4 Playspace for Children and Teenagers		6.9 Civic Space	
6.5 Sports Areas		6.10 Other Open Space	

Description:

Small spaces amongst housing area.



Boundary FeaturesWallFencePlantingLandscape feature	Timber fencing and walls of surrounding properties.
Surfacing • Hard • Soft	Grass and concrete.
Landscaping/natural	Grass
features	
 Planting / vegetation / habitat 	
 Geology 	
 Water body 	

Other built features Club House Maintenance shed Play Equipment	N/A
Facilities Sports grounds Toilets/ Changing room Slipway Furniture Bins / Dog waste disposal	Grit containers.
Access/entrances Open Access Gates (type) Stiles	Open access.
PathsGravelSealedInformal / desire lines	Concrete
Car Parking Within the open spaces In close proximity None	In close proximity.
Signage Welcome Regulatory Informative / interpretation	N/A

Open Space Function:

Recreation Sports/Games Walking/Jogging/Running Art	Could be used for games, walking, jogging and running to a limited extent.
Education Sports/Games Wildlife/Plants Play formal / informal Social	Informal play and social.
Events Local Agricultural Shows Music Events Tournaments / leagues	N/A

 Visual Amenity Views within the site Views out of the site Open space provides a beneficial setting 	Limited views of surrounding context out with immediate housing.
Biodiversity Planted areas Natural areas	Grass only.
 Cultural/Historical Within the site View out of the site Open space provides a beneficial setting 	N/A

Usage:

User Group:			X	Comments
Children				Not in use at time. Tennis ball suggests usage.
Teenager/ Young Adult				33 3
Adults				
Families				
Elderly				
When space is used:	X	Comments		1
Morning	Х			
Afternoon	X			
Evening	X			
Seasonal Use:	X	Comments		
Spring	X			
Summer	X	More likely	in drie	er seasons.
Autumn				
Winter				

Site Scoring - Quality Assessment

Scoring System:

4- Excellent	3. Good condition	2. Fair condition,	1. Poor condition,	0. Not fit for
condition, no	no immediate	minor maintenance	immediate	purpose/unsafe,
improvement	improvements.	required. See	maintenance	major action
necessary. Review	Review in 5yrs time.	actions.	required. See	required before use.
in 10yrs time.			actions.	See actions
-				immediately.

Accessible and well connected	Score	Comment	Potential Action
Well located, close to community	3	Bus stop criteria not applicable to isle context.	None required.
Disabled access	1	Lack of dropped kerbs makes access difficult.	Introduce dropped kerbs/minimal ramp.
Quality Paths, fit for purpose	2	Some overgrowth along edge.	Trim edges.
Accessible entrances in the right places	N/A	Not relevant.	None required.
Connected to path network/ core path	2	Paths are satisfactory but cracking evident.	Infill/repair cracks.
Good signage	N/A	Not relevant.	None required.
Attractive and Appealing	Score	Comment	Potential Action
Attractive with positive image	3	Overall attractiveness let down by condition of areas.	Tidy up/enhance spaces.
Quality materials used	2	Concrete suitable choice but requires maintenance.	Infill/repair cracks.
Quality furniture Bins Cycle stands Seating	0	Addition of seating, especially large concrete paved area, could encourage use.	Addition of seating within enhanced large paved area. Bins if appropriate.
Quality equipment	N/A	Not relevant.	None required.
Provide built facilities in clean, safe and usable condition	N/A	Not relevant.	None required.
Contains attractive plants and landscape elements	1	Just grass.	Addition of planting.
Well maintained (natural features)	1	Mainly in relation to overgrowth within large paved area.	Trim overgrown areas.

Bio diverse supporting ecological networks	Score	Comment	Potential Action
Contribute positively to biodiversity (habitats and species)	1	Additional planting should help this.	Additional planting.
Contribute positively to landscape setting	0	Despite proximity to housing spaces lack incentive to use.	Enhance spaces through planting and potential changes.
Connect with wider green networks	3	Connect via grass verges and proximity to other spaces.	None required.
Promote activity, health and well being	Score	Comment	Potential Action
Provide diverse play, sport and recreational facilities	N/A	Not relevant.	None required.
Provide places for social interaction	2	Aided by proximity of housing. Other actions should enhance this.	None required.
Contains high quality appropriate and carefully sited facilities to meet user needs	N/A	Not relevant.	None required.
Community benefits	Score	Comment	Potential Action
Safe and welcoming	3	Layout of houses can obscure but only minimal and overlooked by other houses.	None required.
Appropriate lighting levels	3	Street lights throughout area. Low-level lighting could enhance links or key space.	None required.
Provide good routes to wider community facilities	3	Public transport criteria less applicable to isle context.	None required.
Sense of local identity and place	1	local connection i.e. artwork or material use would improve this.	Introduce local connections as suggested.
Opportunities for community involvement in management	1	Surrounding properties contribute to image of spaces. This could be encouraged to create better place.	Check feasibility.

Additional Comments:

Series of spaces that could be improved even if grass areas are left as is and work concentrates on larger paved space. This could include removing the paving and replacing with a furnished breakout space with some form of link to context i.e. black shiny stone to reflect oil terminal as well as having an object/facility that people will make use of. Otherwise main issues include disabled access onto

paths, planting to add colour to the area, repairing path cracks and overgrowths.

Open Space Survey Form

Site Description

Open Space: Burnside Flotta Play Area			yed by: Alan Muir
Ownership: Council	Managed by: Council		Area: Burnside Flotta

Type of open space:

6.1 Public Parks and Gardens		6.6 Green Corridors	
6.2 Private Gardens or Grounds		6.7 Natural/Semi-Natural Greenspace	
6.3 Amenity Greenspace		6.8 Other Functional Greenspace	
6.4 Playspace for Children and Teenagers	Х	6.9 Civic Space	
6.5 Sports Areas		6.10 Other Open Space	

Description:

Play area near housing and disused school.



Boundary Features • Wall • Fence • Planting • Landscape feature	Wire mesh with timber posts. Adjacent to semi-natural area.
Surfacing • Hard • Soft	Grass, rubber matting and concrete (plinth for picnic bench).
Landscaping/natural features Planting / vegetation / habitat Geology Water body	Trees and plants along edges, Bushes in corner. Wooden flower pots at entry off main road and at picnic bench.

Other built features Club House Maintenance shed Play Equipment	Seated roundabout, swings, see-saw, flying fox and playhouse with slide and climbing net.
Facilities Sports grounds Toilets/ Changing room Slipway Furniture Bins / Dog waste disposal	Benches, bin at entry.
Access/entrances Open Access Gates (type) Stiles	Self-closing timber kissing gates with latches. Latch for main entry seized by rust but gate can still be opened.
Paths Gravel Sealed Informal / desire lines	Grass, timber bridge with mesh spans over dyke on path from housing area.
Car ParkingWithin the open spacesIn close proximityNone	Out of site within housing area.
Signage Welcome Regulatory Informative / interpretation	Faded away so are unreadable.

Open Space Function:

Recreation Sports/Games Walking/Jogging/Running Art	Games, walking, jogging and running.
Education Sports/Games Wildlife/Plants Play formal / informal Social	Play (formal and informal) and social.
EventsLocal Agricultural ShowsMusic EventsTournaments / leagues	N/A

 Visual Amenity Views within the site Views out of the site Open space provides a beneficial setting 	Flame of oil terminal tower, surrounding houses and sea.
Biodiversity Planted areas Natural areas	Bushes, trees and shrubs.
Cultural/HistoricalWithin the siteView out of the siteOpen space provides a beneficial setting	N/A

Usage:				
User Group:			X	Comments
Children			Χ	Not in use at time.
Teenager/ Young Adult			Χ	
Adults			Χ	
Families			Χ	
Elderly			Χ	
When space is used:	Х	Comments		1
Morning	Х			
Afternoon	X			
Evening	X			
Seasonal Use:	X	Comments		
Spring	Х			
Summer	X			
Autumn		With majority of space grass, lends itself to dryer seasons.		
Winter				
	1			

Site Scoring - Quality Assessment

Scoring System:

4- Excellent	3. Good condition	2. Fair condition,	1. Poor condition,	0. Not fit for
condition, no	no immediate	minor maintenance	immediate	purpose/unsafe,
improvement	improvements.	required. See	maintenance	major action
necessary. Review	Review in 5yrs time.	actions.	required. See	required before use.
in 10yrs time.			actions.	See actions
				immediately.

Accessible and well connected	Score	Comment	Potential Action
Well located, close to community	3	Lack of bus links but isle context makes this inapplicable.	None required.
Disabled access	2	Grass may not be suitable in wet conditions.	Could introduce harder surfacing to picnic bench from main road access.
Quality Paths, fit for purpose	2	Grass may cause issues when wet.	See above.
Accessible entrances in the right places	2	Entry points satisfactory.	Introduce harder surfacing for access off main road.
Connected to path network/ core path	3	Crossing of roads required but no issues.	None required.
Good signage	0	Signage faded to extent they are unreadable.	Replace signs.
Attractive and Appealing	Score	Comment	Potential Action
Attractive with positive image	4	Subtle bird noise. Otherwise no litter or vandalism.	None required.
Quality materials used	2	Timber for gates in need of re-staining.	Re-stain gates.
Quality furniture Bins Cycle stands Seating	3	No cycle stand or dog waste bins (not applicable). Cycle stand not necessary but would encourage use. Seating in good condition.	Addition of cycle stand.
Quality equipment	2	Majority in good condition except for swings which have severe rust. Some overgrowth in between rubber matting.	Repair swings.
Provide built facilities in clean, safe and usable condition		Not relevant.	None required.
Contains attractive plants and landscape elements	2	Planting still has time to develop so additional varieties to add colour to	Introduce new planting species.

		the space may not be needed.	
Well maintained (natural features)	3	Few weeds, grass well cut.	None required.
Bio diverse supporting ecological networks	Score	Comment	Potential Action
Contribute positively to biodiversity (habitats and species)	3	Aided by proximity to semi-natural areas.	None required.
Contribute positively to landscape setting	3	Good balance especially once planting given time to develop.	None required.
Connect with wider green networks	3	Well connected via grass verges and pathways.	None required.
Promote activity, health and well being	Score	Comment	Potential Action
Provide diverse play, sport and recreational facilities	3	Picnic bench ideal for older users.	None required.
Provide places for social interaction	3	Location ideal near housing.	None required.
Contains high quality appropriate and carefully sited facilities to meet user needs	N/A	Not relevant.	None required.
Community benefits	Score	Comment	Potential Action
Safe and welcoming	3	Mound causes visual obstruction but minimal.	None required.
Appropriate lighting levels	N/A	Not relevant.	None required.
Provide good routes to wider community facilities	3	Public transport aspects less applicable on isle context.	None required.
Sense of local identity and place	3	Aided by views. Could be enhanced through information panel.	None required.
Opportunities for community involvement in management	4	Current form developed through work of Flotta Play Park Action Group.	None required.

Additional Comments:

Provides a wide range of equipment with main issues involving condition of the swings, timber gates and feasibility of harder surfacing for easier access and a cycle stand.

Open Space Survey Form

Site Description

Open Space: Flotta Community Centre			yed by: Alan Muir
•	Managed by: Flotta Community Association		Area: Burnside Flotta

Type of open space:

6.1 Public Parks and Gardens		6.6 Green Corridors	
6.2 Private Gardens or Grounds		6.7 Natural/Semi-Natural Greenspace	
6.3 Amenity Greenspace		6.8 Other Functional Greenspace	
6.4 Playspace for Children and Teenagers		6.9 Civic Space	
6.5 Sports Areas	X	6.10 Other Open Space	

Description:

Football pitch beside community centre. **Boundary Features** Timber posts and mesh. Green metal mesh along rear. Wall Fence Planting Landscape feature Surfacing Grass Hard Soft Landscaping/natural Grass, planting at side. features Planting / vegetation / habitat Geology Water body

Other built features Club House Maintenance shed Play Equipment	Community centre.
Facilities Sports grounds Toilets/ Changing room Slipway Furniture Bins / Dog waste disposal	Football goals.
Access/entrances Open Access Gates (type) Stiles	Open access.
PathsGravelSealedInformal / desire lines	Concrete and tarmac along car park area.
Car ParkingWithin the open spacesIn close proximityNone	In close proximity at edge.
Signage Welcome Regulatory Informative / interpretation	N/A

Open Space Function:

opon opaco i anotioni	
Recreation	Sports, walking, jogging and running.
Education Sports/Games Wildlife/Plants Play formal / informal Social	Sports, formal play and social.
Events Local Agricultural Shows Music Events Tournaments / leagues	Within community centre.

 Visual Amenity Views within the site Views out of the site Open space provides a beneficial setting 	Sea and war building.
BiodiversityPlanted areasNatural areas	Trees along side.
 Cultural/Historical Within the site View out of the site Open space provides a beneficial setting 	View of coastal battery to the southeast.

Usage:

Usage:				
User Group:			Х	Comments
Children			Χ	Not in use at time.
Teenager/ Young Adult			Х	
Adults			Χ	
Families			Х	
Elderly			Х	
When space is used:	X	Comments		
Morning				
A 44 a 111 a 2 a 2 a 2				
Afternoon	X			
Evening	X	In relation to community centre activities.		
Seasonal Use:	X	Comments		
Spring	Х			
Summer	X			
Autumn	X	In relation to community centre activities.		
Winter	X			

Site Scoring - Quality Assessment

Scoring System:

4- Excellent	3. Good condition	2. Fair condition,	1. Poor condition,	0. Not fit for
condition, no	no immediate	minor maintenance	immediate	purpose/unsafe,
improvement	improvements.	required. See	maintenance	major action
necessary. Review	Review in 5yrs time.	actions.	required. See	required before use.
in 10yrs time.			actions.	See actions
				immediately.

Accessible and well Score Co		Comment	Potential Action
Well located, close to community	3	Lack of bus links but isle context makes this inapplicable.	None required.
Disabled access	2	Grass may be unsuitable when wet. Nature of site as football pitch makes introducing harder surfacing impractical. Ramp access provided. Non-designated parking.	None required.
Quality Paths, fit for purpose	3	Minimal path from main road has some overgrowth but only minor.	Trim overgrowth.
Accessible entrances in the right places	4	In relation to community centre.	None required.
Connected to path network/ core path	3	Isle context makes this less applicable in terms of paved routes to the site.	None required.
Good signage	2	With regards to community centre access. Could provide information panel highlighting facilities and surrounding views.	Provide information panel.
Attractive and Appealing	Score	Comment	Potential Action
Attractive with positive image	4	Subtle bird noise. Otherwise no litter or vandalism.	None required.
Quality materials used	2	Goalposts rusted. Parking area tarmac could be better.	Treat/ re-paint goalposts.
Quality furniture Bins Cycle stands Seating	2	Picnic bench under sheltered extent of roof. No bins or cycle stand.	Enhance picnic bench area and add litter bin.

Quality equipment	1	Goalposts rusted and nets burst.	Treat/re-paint goalposts unless replacement is necessary. Repair nets.
Provide built facilities in clean, safe and usable condition	N/A	Community centre not accessible at time of survey.	None required.
Contains attractive plants and landscape elements	2	Planting along the side still in development. Further planting could be added in the future.	None required.
Well maintained (natural features)	3	Playing surface in good condition.	None required.
Bio diverse supporting ecological networks	Score	Comment	Potential Action
Contribute positively to biodiversity (habitats and species)	2	Planting still in development. Needs time to grow.	None required.
Contribute positively to landscape setting	2	Complimented by community centre activities. Planting still in development.	None required.
Connect with wider green networks	3	Links via grass verges and surrounding spaces.	None required.
Promote activity, health and well being	Score	Comment	Potential Action
Provide diverse play, sport and recreational facilities	3	Aided by community centre.	None required.
Provide places for social interaction	3	Not evident but should bode well with converging uses.	None required.
Contains high quality appropriate and carefully sited facilities to meet user needs	N/A	Not relevant.	None required.
Community benefits	Score	Comment	Potential Action
Safe and welcoming	4	Nature of open field.	None required.
Sale and welcoming	4	Nature of open field.	None required.
Appropriate lighting levels	N/A	Could prolong usage of football pitch but would increase unnecessary light pollution.	None required.
Provide good routes to wider community facilities	3	Public transport aspects less applicable on isle context.	None required.
Sense of local identity and place	3	Aided by views. Could be enhanced through information panel.	None required.
Opportunities for community involvement in management	4	As part of community centre and associated activities.	None required.

Additional Comments:

Provides a large space within close proximity of settlement housing which is complimented by nearby community centre. Main issues surround condition of goalposts and nets which may need replacing if repairs will not suffice. Picnic bench area could be enhanced to become a more attractive place for visitors to spend time.

Open Space Survey Form

Site Description

Open Space: Putting green			Surveyed by: Alan Muir		
Ownership: Council Managed by: Flotta Community Council			Area: Burnside Flotta		

Type of open space:

6.1 Public Parks and Gardens		6.6 Green Corridors	
6.2 Private Gardens or Grounds		6.7 Natural/Semi-Natural Greenspace	
6.3 Amenity Greenspace		6.8 Other Functional Greenspace	
6.4 Playspace for Children and Teenagers		6.9 Civic Space	
6.5 Sports Areas	Х	6.10 Other Open Space	

Description:

Putting green funded through the Community Development Fund. Donations can be made to help with maintenance.



Boundary FeaturesWallFencePlantingLandscape feature	Timber posts and mesh.
Surfacing Hard Soft	Grass, gravel at entry.
Landscaping/natural features Planting / vegetation / habitat Geology Water body	Grass

Other built features Club House Maintenance shed Play Equipment	Storage shed.
Facilities Sports grounds Toilets/ Changing room Slipway Furniture Bins / Dog waste disposal	Nine hole putting green with flags. Equipment which includes putters, balls and scorecards kept in shed. Bin also provided.
Access/entrances Open Access Gates (type) Stiles	Open access.
PathsGravelSealedInformal / desire lines	N/A
Car ParkingWithin the open spacesIn close proximityNone	In adjacent community centre car park.
Signage Welcome Regulatory Informative / interpretation	Informal sign to convey putting green is open for use.

Open Space Function:

opon opaso i anonom	
Recreation Sports/Games Walking/Jogging/Running Art	Sports and walking.
Education Sports/Games Wildlife/Plants Play formal / informal Social	Sports, formal play and social.
EventsLocal Agricultural ShowsMusic EventsTournaments / leagues	N/A

 Visual Amenity Views within the site Views out of the site Open space provides a beneficial setting 	Views of coastal battery and surrounding context including the sea.
Biodiversity Planted areas Natural areas	Just grass.
 Cultural/Historical Within the site View out of the site Open space provides a beneficial setting 	View of coastal battery and sea.

Usage:

Usage:				
User Group:	Jser Group:		X	Comments
Children			Х	
Teenager/ Young Adult			Х	
Adults			Х	
Families			Х	
Elderly			Х	
When space is used:	Х	Comments		
Morning	Х	Not in use at time.		
Afternoon	X			
Evening	X			
Seasonal Use:	X	Comments		
Spring	X			
Summer	X			
Autumn	X			
Winter	X	Can be use	ed all	year round.

Site Scoring - Quality Assessment

Scoring System:

4- Excellent	3. Good condition	2. Fair condition,	1. Poor condition,	0. Not fit for
condition, no	no immediate	minor maintenance	immediate	purpose/unsafe,
improvement	improvements.	required. See	maintenance	major action
necessary. Review	Review in 5yrs time.	actions.	required. See	required before use.
in 10yrs time.			actions.	See actions
-				immediately.

Accessible and well connected	Score	Comment	Potential Action
Well located, close to community	3	Bus links less applicable on isle context.	None required.
Disabled access	2	Grass may be difficult in wet conditions. Nature of putting green makes introducing hard surfaces impractical.	None required.
Quality Paths, fit for purpose	N/A	Not relevant.	None required.
Accessible entrances in the right places	N/A	Not relevant.	None required.
Connected to path network/ core path	3	Isle context makes this less applicable in terms of paved routes to the site.	None required.
Good signage	3	At entry and within shed.	None required.
	0	0	Detential Action
Attractive and Appealing	Score	Comment	Potential Action
Attractive with positive image	4	No litter or vandalism. Subtle bird noise only.	None required.
Quality materials used	3	Shed materials to a good standard.	None required.
Quality furniture Bins Cycle stands Seating	3	Bin and seating within shed to a good standard.	None required.
Quality equipment	3	Equipment provided in good condition.	None required.
Provide built facilities in clean, safe and usable condition	3	Shed in good condition. May be difficult for disabled access. Introducing a ramp may not be feasible.	None required.
Contains attractive plants and landscape elements	2	Greens to a good standard. Further planting could enhance.	Additional planting.

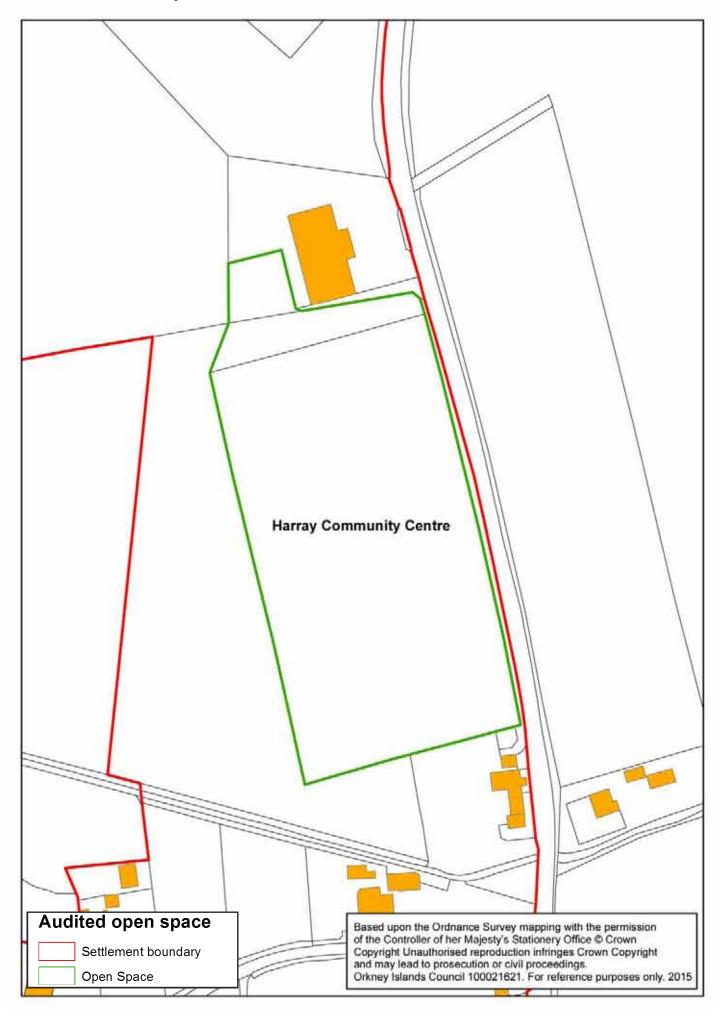
Well maintained (natural features)	3	Greens well cut.	None required.
Bio diverse supporting ecological networks	Score	Comment	Potential Action
Contribute positively to biodiversity (habitats and species)	2	Further planting should aid this.	Additional planting.
Contribute positively to landscape setting	3	Can be enhanced further with planting as per other actions.	None required.
Connect with wider green networks	3	Linked via grass verges and close to other spaces.	None required.
Promote activity, health and well being	Score	Comment	Potential Action
Provide diverse play, sport and recreational facilities	3	Seating in shed provides flexibility to sit inside or out whilst others play.	None required.
Provide places for social interaction	3	Due to proximity to community centre.	None required.
Contains high quality appropriate and carefully sited facilities to meet user needs	3	Shed in good condition. May need re-stained.	Re-stain shed.
Community benefits	Score	Comment	Potential Action
Safe and welcoming	3	Shed only concern but minimal.	None required.
Appropriate lighting levels	N/A	Could extend usage times at cost of light pollution.	None required.
Provide good routes to wider community facilities	3	Public transport criteria less applicable on isle context.	None required.
Sense of local identity and place	3	Views of surroundings and key features including coastal battery.	None required.
Opportunities for community involvement in management	4	Already play key role in management of space.	None required.

Additional Comments:

Overall a pleasant surprise to come across as a visitor. Due to how space is funded and incidentally maintained, adding planting to the space may be impractical even if concentrated to area near the road or around the shed. Otherwise re-staining the shed is only other issue of significance.

One aspect that could be utilised depending on potential usage as a result, would be to provide lighting along the edge in between the putting green and football pitch to benefit both spaces without necessarily needing full floodlight provisions.

Burnside Harray



Burnside Harray	array										
Reference	Name of Site	Management	Management PAN65 Typology	Sub Category	ာၭ	ore crite	Score criteria breakdown %	ıkdown			Overall
					AWC	AA	AWC AA BD PA CB	PA	CB	Score	score %
BH01	Harray	Community	6.1 Public parks	-	99	75	29	29	75	56 75 67 67 75 52/80	65
	Community	Association	or gardens								
	Centre		6.5 Sports Areas	6.51 Playing Fields							

Score criteria key:

AWC - Accessible and well connected; AA- Attractive and appealing; BD- Bio diverse supporting ecological networks; PA- Promote activity, health and wellbeing; and CB- Community benefits.

Site Description

Open Space: Harray Comm	unity Centre	Surve	yed by: Charlotte Slater
•	Managed by: Commur Association	nity	Area: Burnside Harray

Type of open space:

6.1 Public Parks and Gardens	X	6.6 Green Corridors	
6.2 Private Gardens or Grounds		6.7 Natural/Semi-Natural Greenspace	
6.3 Amenity Greenspace		6.8 Other Functional Greenspace	
6.4 Playspace for Children and Teenagers		6.9 Civic Space	
6.5 Sports Areas	Х	6.10 Other Open Space	

Description:

Small garden at the back of the community centre and a football pitch.



Boundary Features • Wall • Fence • Planting • Landscape feature	Wooden fence around garden, wire fence around football pitch.
Surfacing • Hard • Soft	grass
Landscaping/natural features Planting / vegetation / habitat Geology Water body	Hedging in garden, burn between pitch and hall.

Other built features Club House Maintenance shed	Community centre.
Play Equipment	
Facilities Sports grounds Toilets/ Changing room Slipway Furniture Bins / Dog waste disposal	Football pitch, community centre (toilets), benches, bins, BBQs
Access/entrances Open Access Gates (type) Stiles	Gates into pitch and garden.
PathsGravelSealedInformal / desire lines	n/a
Car ParkingWithin the open spacesIn close proximityNone	Parking round the community centre.
Signage Welcome Regulatory Informative / interpretation	Small sign for garden on road edge.

opon opaco i anotioni	
Recreation Sports/Games Walking/Jogging/Running Art	Football, informal games.
Education Sports/Games Wildlife/Plants Play formal / informal Social	Football, social
Events Local Agricultural Shows Music Events Tournaments / leagues	Football games.

Visual Amenity Views within the site Views out of the site Open space provides a beneficial setting	Garden has some visual amenity, views to surrounding countryside also give visual amenity.
Biodiversity Planted areas Natural areas	Various plants used for hedge.
 Cultural/Historical Within the site View out of the site Open space provides a beneficial setting 	n/a

Usage:				
User Group:			X	Comments
Children		,	Χ	Used by all user groups.
Teenager/ Young Adult			Χ	
Adults		2	Χ	-
Families			X	
Elderly			X	
When space is used:	X	Comments		
Morning		Used mainly af	tern	oons.
Afternoon	X			
		_		
Evening				
Seasonal Use:	X	Comments		
Spring		Used mainly in	sun	nmer
Summer	X	_		
Autumn		-		
Winter		-		

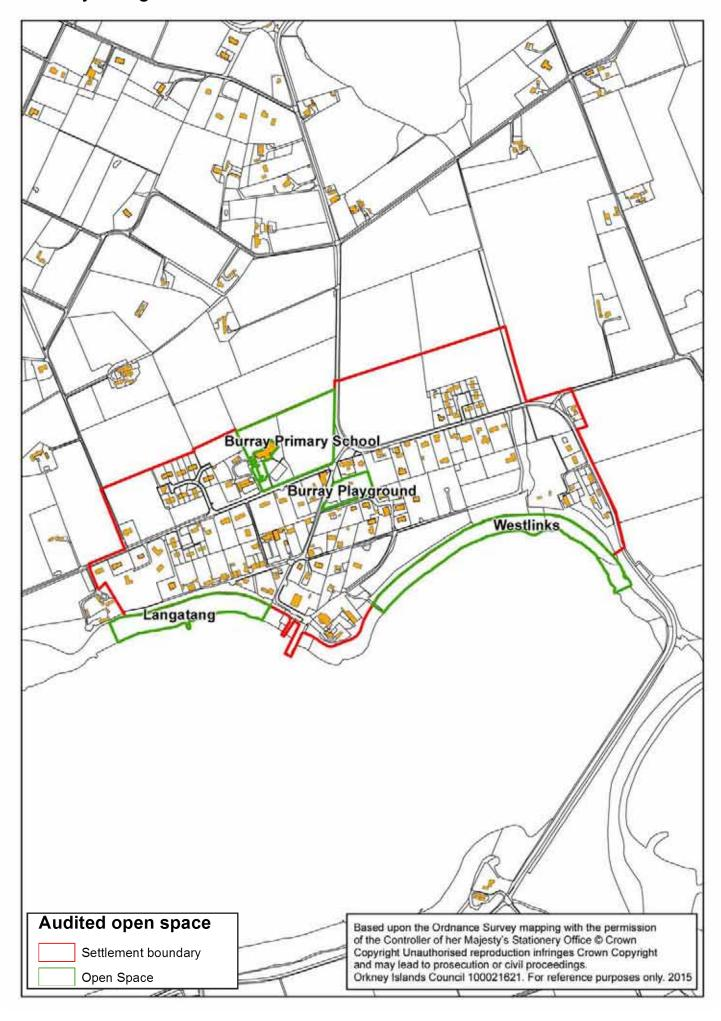
4- Excellent	3. Good condition	2. Fair condition,	1. Poor condition,	0. Not fit for
condition, no	no immediate	minor maintenance	immediate	purpose/unsafe,
improvement	improvements.	required. See	maintenance	major action
necessary. Review	Review in 5yrs time.	actions.	required. See	required before use.
in 10yrs time.			actions.	See actions
-				immediately.

Accessible and well connected	Score	Comment	Potential Action
Well located, close to community	3	Good location for community.	None required.
Disabled access	2	Some wheelchair access.	Creating easier access from the hall to the pitch (without going on the main road).
Quality Paths, fit for purpose	n/a	None required	None required currently.
Accessible entrances in the right places	3	In good location and in good condition.	None required.
Connected to path network/ core path	n/a	Not available in this location.	None required.
Good signage	1	Only a small sign on the road edge for the garden and it is damaged.	None required.
Attractive and Appealing	Score	Comment	Potential Action
Attractive with positive image	3	Limited noise but in a quiet area, little evidence of litter or vandalism.	None required.
Quality materials used	3	Good quality materials used, maintained to a good standard.	None required.
Quality furniture Bins Cycle stands Seating	3	Numerous benches and bins in good condition in the garden.	Some benches along the pitch could be considered.
Quality equipment	n/a	None required.	None required.
Provide built facilities in clean, safe and usable condition	3	Community centre provides toilets.	None required.
Contains attractive plants and landscape elements	2	Some variety of planting, but could be improved.	Include more plants in the garden and introduce planting along edges of the pitch.
Well maintained (natural features)	4	Very well maintained.	None required.

Bio diverse supporting ecological networks	Score	Comment	Potential Action
Contribute positively to biodiversity (habitats and species)	2	Vegetation mainly for informal amenity.	Creating wildlife planting around edges of pitch and around burn.
Contribute positively to landscape setting	3	Good balance between natural, amenity and recreational elements.	None required.
Connect with wider green networks	3	Good connection to wider green network.	None required.
Promote activity, health and well being	Score	Comment	Potential Action
Provide diverse play, sport and recreational facilities	2	Fair amount of activities for various user groups.	Could create more activities but not essential.
Provide places for social interaction	3	Good opportunity for social interaction.	None required.
Contains high quality appropriate and carefully sited facilities to meet user needs	3	Good facilities appropriate for most users.	None required.
Community benefits	Score	Comment	Potential Action
Safe and welcoming	4	No areas of poor visibility or entrapment points.	None required.
Appropriate lighting levels	n/a	None required.	None required.
Provide good routes to wider community facilities	2	Not connected to designated routes, but quiet roads.	None required.
Sense of local identity and place	3	Good sense of local identity and place on site and through views to the surrounding area.	None required.
Opportunities for community involvement in management	?		

Nice idea with the BBQs in the garden and lots of seating, some planting around the burn and pitch could be an improvement and creating a route direct from the hall to the pitch without having to walk on the main road could be considered.

Burray Village



Burray Village	age										
Reference	Name of Site	Management	PAN65 Typology	Sub Category	Sco	ore crite	Score criteria breakdown %	kdown	%	ı	Overall
					AWC	AA	BD	РА	СВ	score	score %
BU01	Burray	The Burray	6.4 Playspace for	-	33	39	33	28	69	41/92	45
	Playground	Community	Children and								
		Association	Teenagers.								
			6.5 Sports Areas	6.53 Tennis Court							
BU02	Burray Primary	Council	6.2 Private	6.22 Schools	28	29	75	63	09	26/88	64
	School		Gardens or								
			Grounds								
			6.5 Sports Areas	6.51 Playing Field							
				6.55 Other sports							
BU03	Langatang	Currently	6.7 Natural/Semi-	6.73 Open Space	38	31	75	20	83	29/22	99
		unmanaged	Natural								
			Greenspace								
BU04	Westlinks	Currently	6.7 Natural/Semi-	6.73 Open Space	20	42	83	20	83	31/48	65
		unmanaged	Natural								
			Greenspace								

AWC - Accessible and well connected; **AA**- Attractive and appealing; **BD**- Bio diverse supporting ecological networks; **PA**- Promote activity, health and wellbeing; and **CB**- Community benefits.

Score criteria key:

Site Description

Open Space: Burray Playground		Surveyed by: Alan Muir	
	, , , , , ,		Area: Burray

Type of open space:

6.1 Public Parks and Gardens		6.6 Green Corridors	
6.2 Private Gardens or Grounds		6.7 Natural/Semi-Natural Greenspace	
6.3 Amenity Greenspace		6.8 Other Functional Greenspace	
6.4 Playspace for Children and Teenagers	Х	6.9 Civic Space	
6.5 Sports Areas	Х	6.10 Other Open Space	

Description:

Area of land consisting of a tennis court, play equipment, picnic benches and toilet facilities.



Boundary FeaturesWallFencePlantingLandscape feature	Brick wall, wire fence and wooden fence around play equipment.
Surfacing • Hard • Soft	grass
Landscaping/natural features Planting / vegetation / habitat Geology Water body	Some tree planting, shrubs and area of thatched grass.

Other built features Club House Maintenance shed Play Equipment	Play equipment consisting of a playhouse with slide, swings, climbing frame, turnstile, dome structure and seesaw. Rusting evident in places with climbing parts broken off. Timber structure, likely intended for swings, lacks equipment with metal frame up at dome also lacking swings.
 Facilities Sports grounds Toilets/ Changing room Slipway Furniture Bins / Dog waste disposal 	Tennis court, toilets, various picnic benches and bin at entry off community hall.
Access/entrances Open Access Gates (type) Stiles Paths Gravel Sealed Informal / desire lines	Metal gates provide access from street with weeds/overgrowth evident at gate off community hall. Timber gate into play area has no latch and catches along grass when open/close. None but limited desire line leads to dome structure.
Car Parking Within the open spaces In close proximity None	Close proximity for both entry points.
SignageWelcomeRegulatoryInformative / interpretation	Painted no dogs allowed signs plus signage regarding community service involvement and the Foundation for Sports and the Arts.

opon opaso i anotion.	
Recreation Sports/Games Walking/Jogging/Running Art	Tennis, potential to encourage games but restricted by existing layout and equipment. Facilities focused towards young children with tennis court only exception to this.
Education Sports/Games Wildlife/Plants Play formal / informal Social	Tennis, social
Events Local Agricultural Shows Music Events Tournaments / leagues	n/a

Visual Amenity Views within the site Views out of the site Open space provides a beneficial setting	Some visual amenity in site from trees, shrubs and waterfront views.
Biodiversity Planted areas Natural areas	Tree planting and shrubs.
Cultural/HistoricalWithin the siteView out of the siteOpen space provides a beneficial setting	n/a

Usage:

Usage:				
User Group:			X	Comments
Children		Х	Mainly used by young children and	
Teenager/ Young Adult			Х	families. Tennis court the only provision for teenagers with demand to address this.
Adults				
Families			Х	
Elderly				
When space is used:	X	Comments	1	
Morning	Х			
Afternoon	X	_		
Alternoon	^			
Evening	Х			
Seasonal Use:	X	Comments		
Spring	Х	Existing fac seasons.	ilities a	nd extent of grass limits usage to dryer
Summer	X			
Autumn				
Winter				

4- Excellent	3. Good condition	2. Fair condition,	1. Poor condition,	0. Not fit for
condition, no	no immediate	minor maintenance	immediate	purpose/unsafe,
improvement	improvements.	required. See	maintenance	major action
necessary. Review	Review in 5yrs time.	actions.	required. See	required before use.
in 10yrs time.			actions.	See actions
				immediately.

Accessible and well	Score	Comment	Potential Action
connected			
Well located, close to community	3	Just on the edge of the	None required.
		village. Close proximity	
		to the hall and school.	
Disabled access	0	No disabled access.	Including paths through the site.
Quality Paths, fit for purpose	0	No paths and would be beneficial.	Constructing paths within the site.
Accessible entrances in the right places	1	In poor condition hindered by overgrowth.	Address issues at entry off community hall through better entry solution.
Connected to path network/ core path	2	Pavement access to the space. Potential to make connection to adjacent housing.	None required
Good signage	2	Limited information. Painted signage fulfils purpose but could be enhanced. Could be signposted off road to encourage further usage and increase awareness.	Better signage.
Attractive and Appealing	Score	Comment	Potential Action
Attractive with positive image	3	Limited noise but quiet roads, very little evidence of litter or vandalism.	None required
Quality materials used	1	Tennis net temporarily repaired, fencing and access from hall require improvement/maintenance.	Potential to re-stain fencing. Entry and net to be replaced or better resolution i.e. permanent alternative for net.
Quality furniture Bins Cycle stands Seating	1	Litter bin at entrance but could do with additional bins due to size of space near playspace. Seating faded requires maintenance to avoid need for replacement.	Could provide more bins and move some seating to better locations especially near play area to supervise children.

Quality equipment	1	Broken climbing frame needs replaced. Other equipment rusting. Lacks self-closing gates. Tennis court surface prone to mare's tail weed growth.	Replace/repair equipment and addition of suitable gate for play area. Tennis court surface of a suitable standard ideally for all weather use.
Provide built facilities in clean, safe and usable condition	2	On site toilets in good condition but not signposted or fully accessible.	Improvements to access within space in general before can address toilets which may only require minor modifications.
Contains attractive plants and landscape elements	2	Some variety of planting but could be improved.	Area that is rough grass currently could be developed into a wildlife area.
Well maintained (natural features)	1	Weeds an issue. Dome structure area could be easily missed due to lack of a clear path.	Better maintenance.
Bio diverse supporting ecological networks	Score	Comment	Potential Action
Contribute positively to biodiversity (habitats and species)	1	Mainly informal amenity which requires maintenance to be beneficial.	Further planting could be utilised especially to the rear towards the dome structure.
Contribute positively to landscape setting	1	Potential to be well balanced but quality of each element is lacking to achieve this.	Improvements to overall maintenance, recreational opportunities and planting elsewhere.
Connect with wider green networks	2	Connected in parts but could be improved.	More planting could integrate space better.
Promote activity, health and well being	Score	Comment	Potential Action
Provide diverse play, sport and recreational facilities	2	Facilities focused towards young children with majority in unsatisfactory condition.	Address tennis court condition i.e. resurface, net and try to make better use of space with high quality natural and equipment elements.
Provide places for social interaction		Good opportunity for social interaction.	None required
Contains high quality appropriate and carefully sited facilities to meet user needs	2	Access issues within site and toilets could be better resolved.	Implementing suitable paths for full access, but may be restricted by site topography.

Community benefits	Score	Comment	Potential Action
Safe and welcoming	2	Some concerns due to combination of level changes and planting obscuring sightlines potentially unsafe at dome structure area.	Minimising visual obstructions such as planting. Issues with effect of level changes, dome structure corner and toilets may be unrealistic to try and improve due to work entailed. Consolidating location of equipment into the same area may suffice.
Appropriate lighting levels	n/a	None required due to proximity to housing.	None required
Provide good routes to wider community facilities	2	Not connected to designated routes but quiet roads and bus stop short walk away.	None required
Sense of local identity and place	3	Good sense of local identity and place through views to surrounding area.	None required
Opportunities for community involvement in management	4	Active community involvement towards maintaining space, potential improvements and to keep the space in working order.	None required.

Aspects of the space including level changes, weeds, location of toilets and tennis court all impact how the space could be better developed. Resurfacing of the tennis court and providing a better range and quality of activities for young children and teenagers are key priorities. Planting could be enhanced but would have to be manageable in light of existing site issues regarding weeds and maintenance. Overall consolidating how areas of the space would be used is key in order to enable access issues to be addressed in a realistic manner. This could entail natural play elements in the area east of the tennis court such as an informal assault course so as not to become a neglected unused area whilst contributing in terms of natural landscaping.

Site Description

Open Space: Burray Primary School			Surveyed by: Charlotte Slater	
Ownership: Public Managed by: Council			Area: Burray	

Type of open space:

6.1 Public Parks and Gardens		6.6 Green Corridors	
6.2 Private Gardens or Grounds	Х	6.7 Natural/Semi-Natural Greenspace	
6.3 Amenity Greenspace		6.8 Other Functional Greenspace	
6.4 Playspace for Children and Teenagers		6.9 Civic Space	
6.5 Sports Areas	Х	6.10 Other Open Space	

Description:School grounds.



Boundary FeaturesWallFencePlantingLandscape feature	Wire fencing.
Surfacing • Hard • Soft	Grass, tarmac
Landscaping/natural features Planting / vegetation / habitat Geology Water body	Some small shrubs, trees and a wildlife pond.

Other built features Club House Maintenance shed Play Equipment	n/a
Facilities Sports grounds Toilets/ Changing room Slipway Furniture Bins / Dog waste disposal	Football pitch, court, some seating, dog waste bin on route to school.
Access/entrances Open Access Gates (type) Stiles	Gates
PathsGravelSealedInformal / desire lines	Concrete
Car ParkingWithin the open spacesIn close proximityNone	Within open space.
SignageWelcomeRegulatoryInformative / interpretation	n/a

Recreation Sports/Games Walking/Jogging/Running Art	Sports/games
Education Sports/Games Wildlife/Plants Play formal / informal Social	Sports/games, wildlife, play, social.
EventsLocal Agricultural ShowsMusic EventsTournaments / leagues	Football games?

Visual Amenity Views within the site Views out of the site Open space provides a beneficial setting	Nice views out of site to surrounding countryside. Some visual amenity within site.
Biodiversity Planted areas Natural areas	Wildlife pond, some planted areas, insect homes
Cultural/HistoricalWithin the siteView out of the siteOpen space provides a beneficial setting	n/a

Usage:					
User Group:			X	Comments	
Children			Х	Mainly children	
Teenager/ Young Adult					
Adults					
Families					
Elderly					
When space is used:	X	Comments			
Morning	Х	During brea	k times	S.	
Afternoon	X				
Evening		_			
Seasonal Use:	X	Comments			
Spring	Х	All year rou	nd.		
Summer	X				
Autumn	X	_			
Winter	X				

4- Excellent	3. Good condition	2. Fair condition,	1. Poor condition,	0. Not fit for
condition, no	no immediate	minor maintenance	immediate	purpose/unsafe,
improvement	improvements.	required. See	maintenance	major action
necessary. Review	Review in 5yrs time.	actions.	required. See	required before use.
in 10yrs time.			actions.	See actions
				immediately.

Accessible and well connected	Score	Comment	Potential Action
Well located, close to community	3	On the edge of the village.	None required.
Disabled access	2	Some disabled access.	Could be improved.
Quality Paths, fit for purpose	3	Paths generally good.	None required.
Accessible entrances in the right places	3	In good location and condition, accessible.	None required.
Connected to path network/ core path	3	Paths provided to and through site.	None required.
Good signage	0	No information	Info about the wildlife planting and a welcome sign would beneficial.
Attractive and Appealing	Score	Comment	Potential Action
Attractive with positive image	3	Limited noise but located away from roads, no evidence of litter or vandalism.	None required.
Quality materials used	3	Good quality materials used.	None required.
Quality furniture Bins Cycle stands Seating	2	Some seating, more could be provided, dog bin on route to school, no litter bins but no litter lying around either.	More seating.
Quality equipment	n/a	play park not far from the school although a natural play area could be considered.	None required currently.
Provide built facilities in clean, safe and usable condition	4	School well maintained.	None required.
Contains attractive plants and landscape elements	2	Some variety but could be improved.	Continue to develop wildlife planting.
Well maintained (natural features)	2	Maintained well, some weeds.	Better maintenance.

Bio diverse supporting ecological networks	Score	Comment	Potential Action
Contribute positively to biodiversity (habitats and species)	3	Actively managed for biodiversity.	Continue to develop area.
Contribute positively to landscape setting	3	Good balance between elements.	None required.
Connect with wider green networks	3	Integrated well.	None required.
Promote activity, health and well being	Score	Comment	Potential Action
Provide diverse play, sport and recreational facilities	2	Fair amount but more could be provided.	Play area could be considered.
Provide places for social interaction	3	Good opportunity for social interaction	None required.
Contains high quality appropriate and carefully sited facilities to meet user needs	n/a	Not relevant.	None required.
Community benefits	Score	Comment	Potential Action
Safe and welcoming	4	No areas of poor visibility or entrapment points.	None required.
Appropriate lighting levels	2	Lighting at entrance and along main route.	None required.
Provide good routes to wider community facilities	3	Good connection to designated routes.	None required.
Sense of local identity and place	3	Good sense of local identity and place on site and through views to surrounding area.	None required.
Opportunities for community involvement in management	0	No community involvement.	Community involvement could reduce maintenance costs.

Additional Comments.	
Wildlife areas need to be developed to include more planting.	

Site Description

Open Space: Langatang			Surveyed by: Charlotte Slater	
Ownership: Public	Managed by: Currently unmanaged	y	Area: Burray	

Type of open space:

6.1 Public Parks and Gardens	6.6 Green Corridors	
6.2 Private Gardens or Grounds	6.7 Natural/Semi-Natural Greenspace	Х
6.3 Amenity Greenspace	6.8 Other Functional Greenspace	
6.4 Playspace for Children and Teenagers	6.9 Civic Space	
6.5 Sports Areas	6.10 Other Open Space	

Description: Rocky Beach **Boundary Features** none Wall Fence Planting Landscape feature Surfacing Grass, pebbles Hard Soft Landscaping/natural Sea, grass features Planting / vegetation / habitat Geology Water body

Other built features Club House Maintenance shed Play Equipment	n/a
 Facilities Sports grounds Toilets/ Changing room Slipway Furniture Bins / Dog waste disposal 	n/a
Access/entrancesOpen AccessGates (type)Stiles	Open access
PathsGravelSealedInformal / desire lines	Desire lines
Car ParkingWithin the open spacesIn close proximityNone	Close by
Signage Welcome Regulatory Informative / interpretation	n/a

opon opaso i anonom	
Recreation Sports/Games Walking/Jogging/Running Art	Walking
Education Sports/Games Wildlife/Plants Play formal / informal Social	Wildlife
Events Local Agricultural Shows Music Events Tournaments / leagues	n/a

Visual Amenity Views within the site Views out of the site Open space provides a beneficial setting	Views out across the bay
BiodiversityPlanted areasNatural areas	Natural area
Cultural/HistoricalWithin the siteView out of the siteOpen space provides a beneficial setting	n/a

Usage:				
User Group:		X	Comments	
Children	Children		Χ	Used by all user groups
Teenager/ Young Adult			Χ	
Adults			Χ	
Families			Χ	_
Elderly			Χ	-
When space is used:	X	Comments		
Morning	X	Used at vari	ous po	oints throughout the year
Afternoon	X	_		
Evening	X			
Seasonal Use:	X	Comments		
Spring	X	Used all year	ır roun	d
Summer	X			
Autumn	X			
Winter	X			

4- Excellent	3. Good condition	2. Fair condition,	1. Poor condition,	0. Not fit for
condition, no	no immediate	minor maintenance	immediate	purpose/unsafe,
improvement	improvements.	required. See	maintenance	major action
necessary. Review	Review in 5yrs time.	actions.	required. See	required before use.
in 10yrs time.			actions.	See actions
-				immediately.

Accessible and well connected	Score	Comment	Potential Action
Well located, close to community	3	On edge of village	None required.
Disabled access	n/a	Not achievable	None required.
Quality Paths, fit for purpose	n/a	No paths expected on site of this type.	None required.
Accessible entrances in the right places	n/a	Open access	None required.
Connected to path network/ core path	n/a	Connectivity not important.	None required.
Good signage	0	No signage	Signs could be an improvement
Attractive and Appealing	Score	Comment	Potential Action
Attractive with positive image	3	Limited noise but located away from roads. Some litter.	Clean up beach
Quality materials used	n/a	Not relevant.	None required.
Quality furniture Bins Cycle stands Seating	0	No furniture.	Seating could be beneficial.
Quality equipment	n/a	None required.	None required.
Provide built facilities in clean, safe and usable condition	n/a	Not relevant	None required.
Contains attractive plants and landscape elements	1	Planting quality quite poor contributing very little to the space.	More diverse planting.
Well maintained (natural features)	1	Rough grass and weeds.	Low maintenance planting could reduce weeds

Bio diverse supporting ecological networks	Score	Comment	Potential Action
Contribute positively to biodiversity (habitats and species)	2	Natural area in adequate condition.	Clean up beach
Contribute positively to landscape setting	3	Good balance between elements.	None required.
Connect with wider green networks	4	Integrated into the wider green network well.	None required.
Promote activity, health and well being	Score	Comment	Potential Action
Provide diverse play, sport and recreational facilities	n/a	Not relevant	None required.
Provide places for social interaction	2	Some social interaction	Seating could provide more opportunity for social interaction.
Contains high quality appropriate and carefully sited facilities to meet user needs	n/a	Not relevant	None required.
Community benefits	Score	Comment	Potential Action
Safe and welcoming	4	No areas of poor visibility or entrapment points.	None required.
Appropriate lighting levels	n/a	None required.	None required.
Provide good routes to wider community facilities	2	Not connected to designated routes but quiet roads.	None required.
Sense of local identity and place	4	Clear sense of local identity and place	None required.
Opportunities for community involvement in management	n/a	Currently unmanaged but community clean up could be considered.	Beach clean up

Great views, some seating and information could be considered. Fair amount of litter needs to be cleaned up.

Site Description

Open Space: Westlinks	S	Surveyed by: Charlotte Slater
Ownership: Public	Managed by: Currently unmanaged	Area: Burray

Type of open space:

6.1 Public Parks and Gardens	6.6 Green Corridors	
6.2 Private Gardens or Grounds	6.7 Natural/Semi-Natural Greenspace	Х
6.3 Amenity Greenspace	6.8 Other Functional Greenspace	
6.4 Playspace for Children and Teenagers	6.9 Civic Space	
6.5 Sports Areas	6.10 Other Open Space	

Description:

Sandy/ rocky beach to the east of Burray Village



 Wall Fence Planting Landscape feature	Sea and wire fence
Surfacing • Hard • Soft	Grass, sand
Landscaping/natural	Sea
features	
Planting / vegetation / habitat	
 Geology 	
 Water body 	

Other built features Club House Maintenance shed Play Equipment	n/a
 Facilities Sports grounds Toilets/ Changing room Slipway Furniture Bins / Dog waste disposal 	n/a
Access/entrances Open Access Gates (type) Stiles	Open access
PathsGravelSealedInformal / desire lines	Informal
Car ParkingWithin the open spacesIn close proximityNone	None
Signage Welcome Regulatory Informative / interpretation	n/a

Recreation Sports/Games Walking/Jogging/Running Art	Walking
Education Sports/Games Wildlife/Plants Play formal / informal Social	Wildlife, play, social
Events Local Agricultural Shows Music Events Tournaments / leagues	n/a

Visual Amenity Views within the site Views out of the site Open space provides a beneficial setting	Good visual amenity within site and looking out
BiodiversityPlanted areasNatural areas	Natural area
Cultural/HistoricalWithin the siteView out of the siteOpen space provides a beneficial setting	n/a

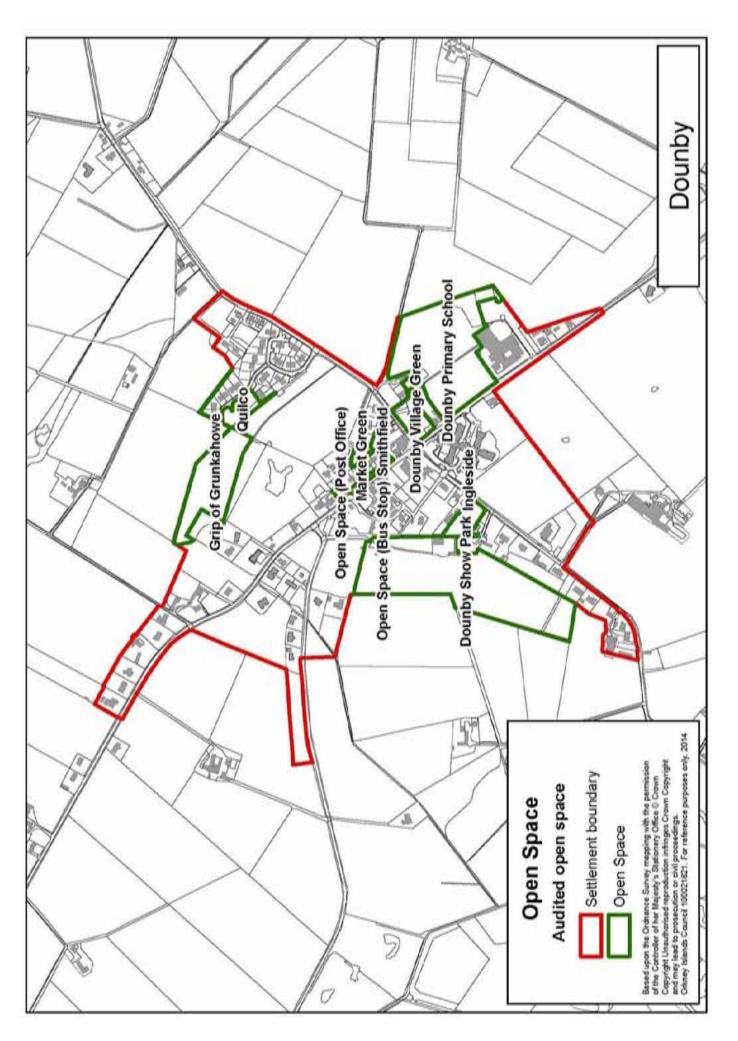
		X	Comments
		Χ	Used by most user groups
		Χ	
		Χ	_
		Χ	_
		Χ	-
X	Comments		
Х	Used at vario	us po	ints through the year
X	_		
X	_		
X	Comments		
X	Used all year	roun	d
X			
X			
X	_		
	X X X X	X Used at various X X Comments X Used all year X X	X X X X X X X X X X X X Used at various po X X X X X X X X X X X X X X X X X X X

4- Excellent	3. Good condition	2. Fair condition,	1. Poor condition,	0. Not fit for
condition, no	no immediate	minor maintenance	immediate	purpose/unsafe,
improvement	improvements.	required. See	maintenance	major action
necessary. Review	Review in 5yrs time.	actions.	required. See	required before use.
in 10yrs time.			actions.	See actions
-				immediately.

Accessible and well	Score	Comment	Potential Action
connected			
Well located, close to community	2	Just inside the 300m buffer.	None required.
Disabled access	n/a	Not achievable	None required.
Quality Paths, fit for purpose	n/a	None expected on site.	None required.
Accessible entrances in the right places	n/a	Open access	None required.
Connected to path network/ core path	2	Informal paths within site, quiet roads.	None required.
Good signage	n/a	No information required.	None required.
Attractive and Appealing	Score	Comment	Potential Action
Attractive with positive image	3	Quite peaceful but some litter.	Clean up the beach
Quality materials used	n/a	Not relevant	None required.
Quality furniture Bins Cycle stands Seating	0	No furniture.	Seating could be beneficial
Quality equipment	n/a	None required.	None required.
Provide built facilities in clean, safe and usable condition	n/a	Not relevant	None required.
Contains attractive plants and	2	Some variety of planting	Encourage more native planting
landscape elements	ļ.,	could be improved.	along the coast.
Well maintained (natural features)	n/a	Currently unmanaged	None required.
Die diverse supporting	Score	Comment	Potential Action
Bio diverse supporting ecological networks			
Contribute positively to biodiversity (habitats and species)	3	Good example of natural space.	None required.

Contribute positively to landscape setting	3	Good balance between elements.	None required.
Connect with wider green networks	4	Integrated into the wider green network well.	None required.
Promote activity, health and well being	Score	Comment	Potential Action
Provide diverse play, sport and recreational facilities	n/a	Not relevant	None required.
Provide places for social interaction	2	Some social interaction	None required.
Contains high quality appropriate and carefully sited facilities to meet user needs	n/a	Not relevant	None required.
Community benefits	Score	Comment	Potential Action
Community benefits Safe and welcoming		Comment No areas of poor visibility or entrapment points.	Potential Action None required.
		No areas of poor visibility	
Safe and welcoming	4	No areas of poor visibility or entrapment points.	None required.
Safe and welcoming Appropriate lighting levels Provide good routes to wider	4 n/a	No areas of poor visibility or entrapment points. None required. Not connected to designated routes but	None required. None required.

Really nice beach, minor problem with litter.	



Dounby										To	Total Area: 8.92 ha	8.92 ha
Reference	Name of Site	Management	PAN65 Typology	Sub Category	Sco	re crite	Score criteria breakdown %	kdown	%	Overall	Overall	Area
					AWC	AA	BD	PA	CB	score	% %	(na)
D001	Dounby Primary School	Council	6.2 Private Gardens or Grounds 6.4 Play space for children & teenagers 6.5 Sports Areas	6.22 Schools - 6.51 Playing field 6.53 Tennis Court	79	89	33	100	75	96/69	72	2.78
D002	Dounby Show Park	West Mainland Agricultural Society	6.8 Other Functional Greenspace	6.84 Other functional greenspace	55	45	33	50	58	37/76	49	3.83
DO03	Dounby Village Green	Council	6.3 Amenity Greenspace	6.33 Transport	09	54	20	50	65	50/88	57	0.32
D004	Grip of Grunkahowe	Not currently managed	6.7 Natural/Semi- Natural Greenspace	6.72 Open semi- natural	25	75	83	25	63	33/64	52	1.23
D005	Ingleside	ć	6.3 Amenity Greenspace	6.31 Residential	26	25	33	50	63	29/64	45	0.27
900G	Market Green	Council	6.4 Playspace for Children and Teenagers	1	65	29	25	63	44	44/80	25	0.07
D007	Open space across from Post Office	Council	6.3 Amenity Greenspace	6.31 Residential	83	58	25	13	56	30/08	20	0.04

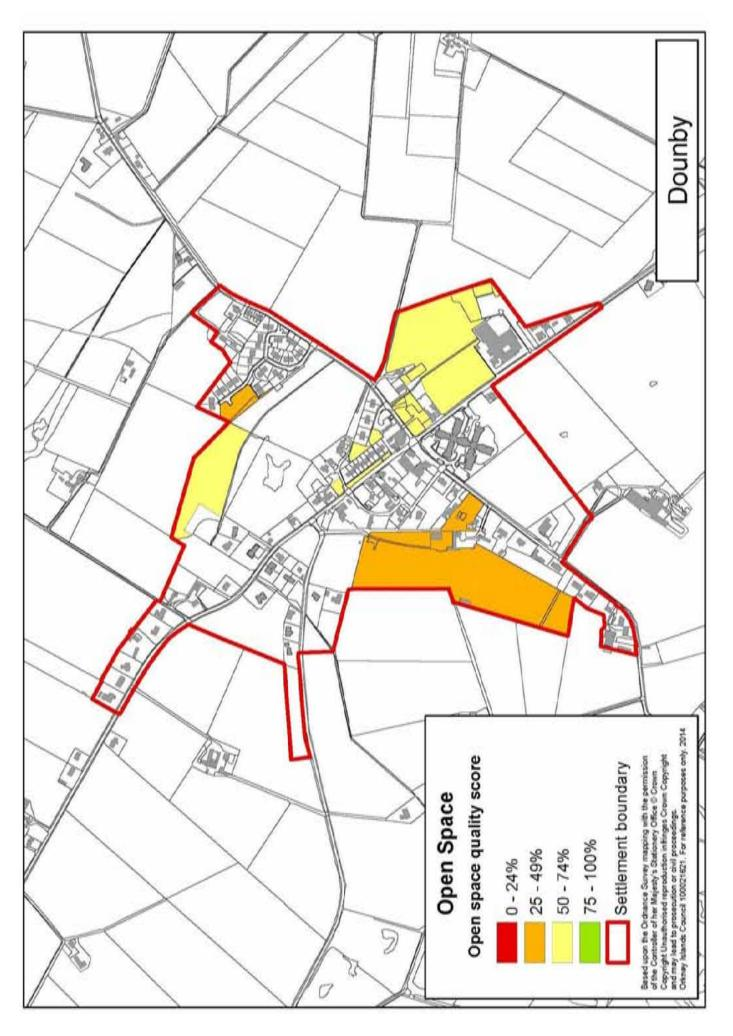
Score criteria key:

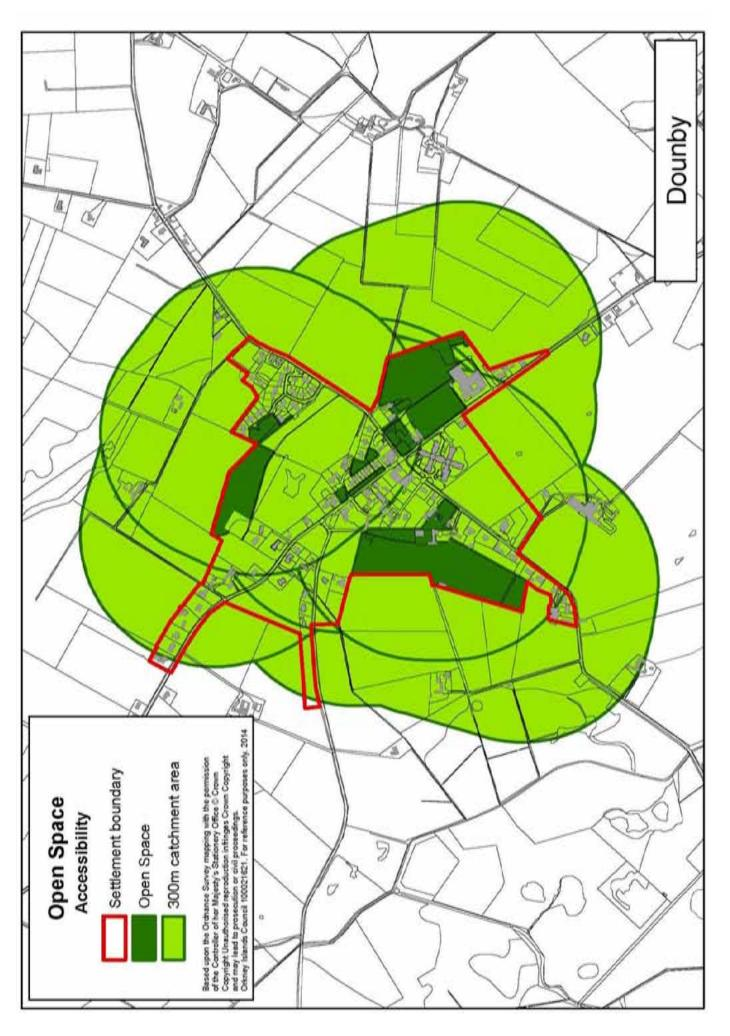
AWC - Accessible and well connected; AA- Attractive and appealing; BD- Bio diverse supporting ecological networks; PA- Promote activity, health and wellbeing; and CB- Community benefits.

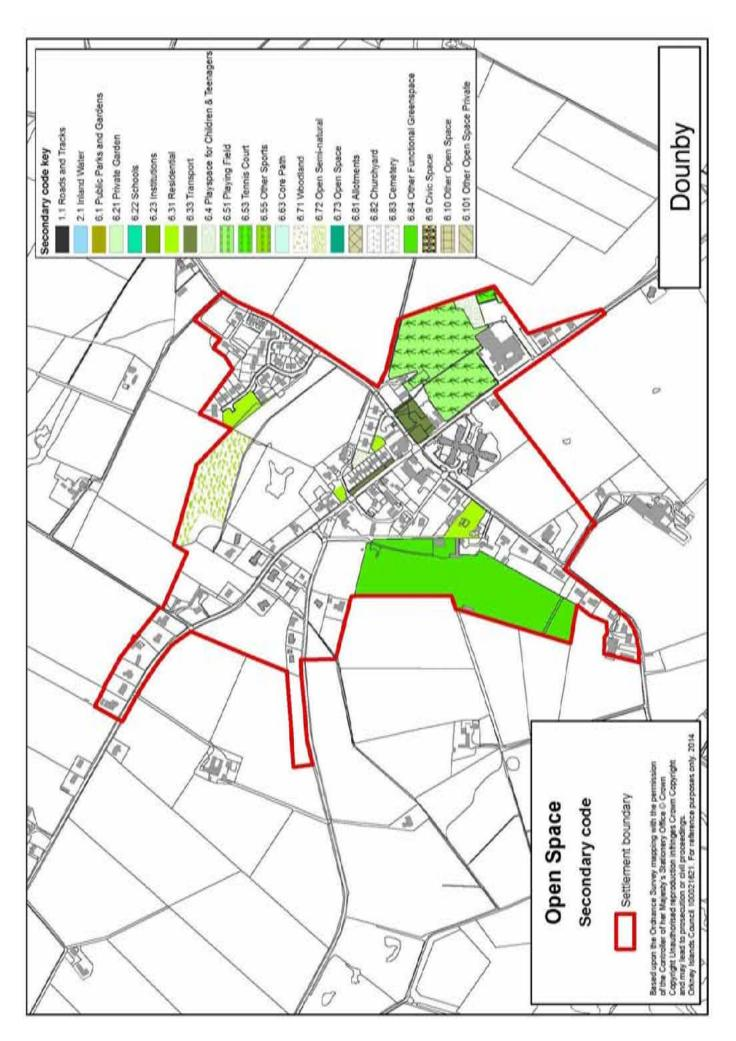
Reference	Name of Site	Management	PAN65 Typology	Sub Category	Scc	re crite	ıria brea	kdown	%	Score criteria breakdown % Overall Area	Overall	Area
					AWC	AA	AWC AA BD	РА	CB	score	score %	(na)
800G	Open space at	Council	6.3 Amenity	6.33 Transport	70	40	25	20	63	70 40 25 50 63 37/72	51	0.07
	bus stop		Greenspace									
600G	Quilco	Orkney	6.3 Amenity	6.31 Residential	20	50 13 33	33	0	20	50 21/64	33	0.26
		Housing	Greenspace									
		Association?										
DO10	DO10 Smithfield	Council	6.3 Amenity	6.31 Residential	81	20	50 42 75	75	20	89/68 09	22	0.05
			Greenspace									

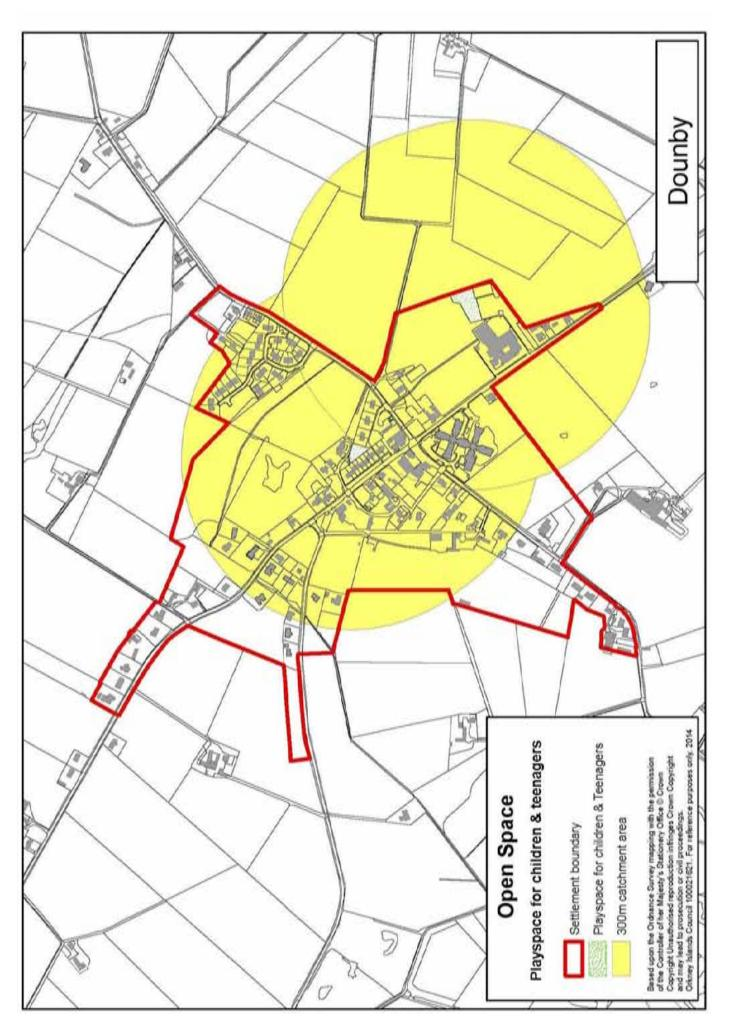
Score criteria key:

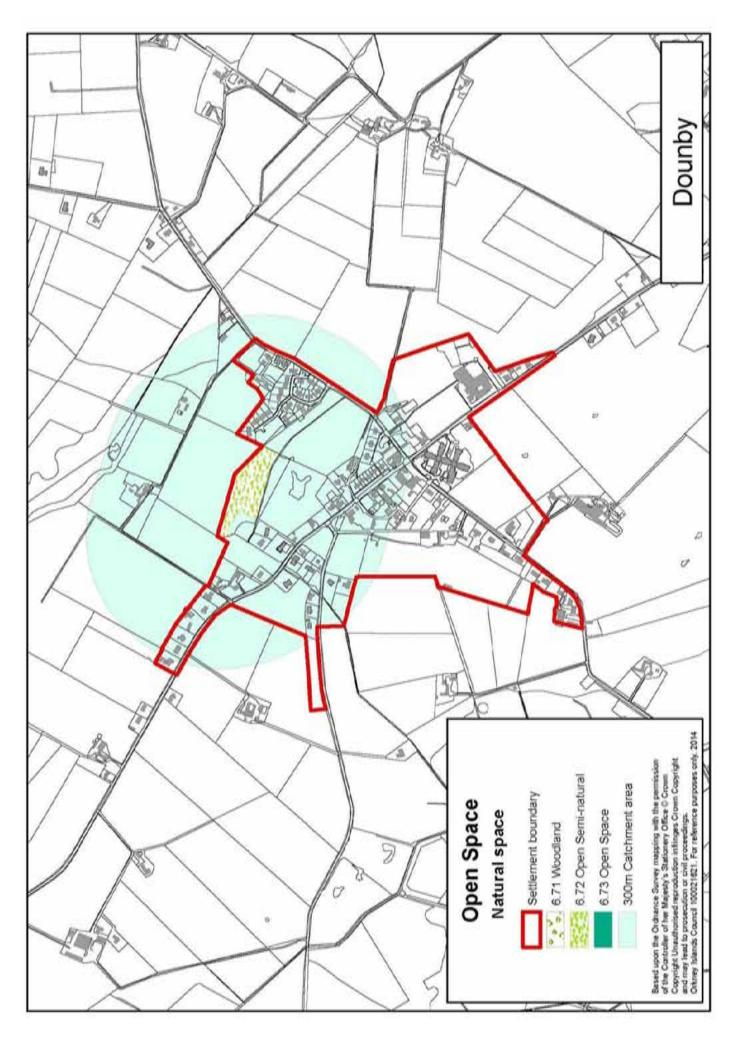
AWC - Accessible and well connected; AA- Attractive and appealing; BD- Bio diverse supporting ecological networks; PA- Promote activity, health and wellbeing; and CB- Community benefits.

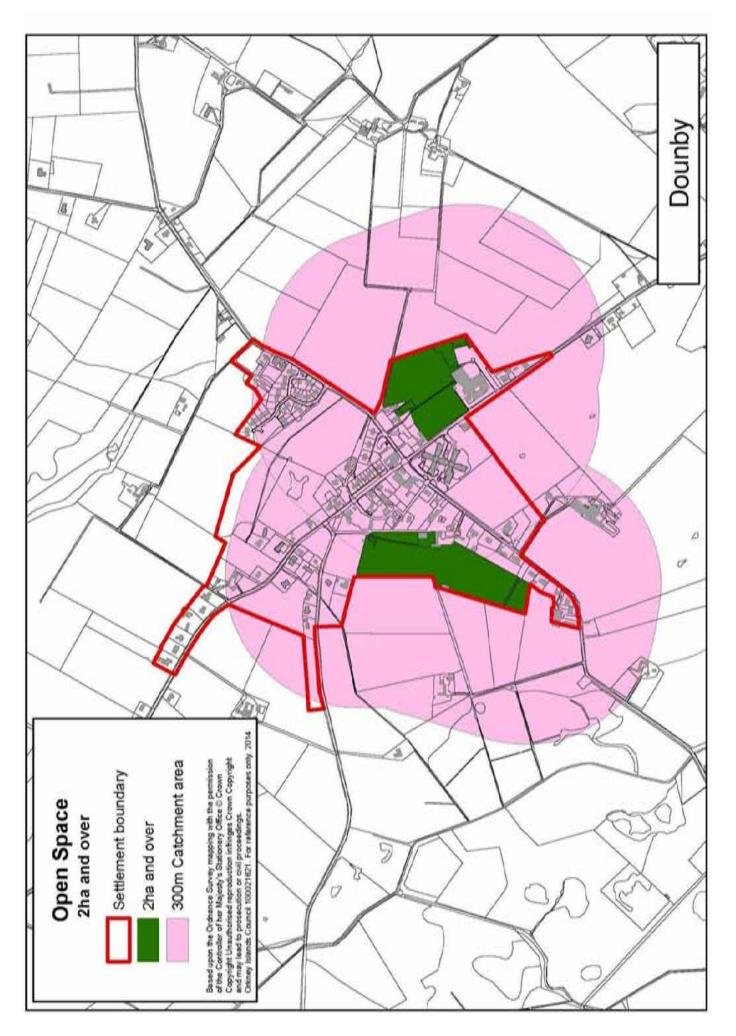












Site Description

Open Space: Dounby Primary School		Surveyed by: Charlotte Slater	
Ownership: Public?	Managed by: Council		Area: Dounby

Type of open space:

6.1 Public Parks and Gardens		6.6 Green Corridors	
6.2 Private Gardens or Grounds	Х	6.7 Natural/Semi-Natural Greenspace	
6.3 Amenity Greenspace		6.8 Other Functional Greenspace	
6.4 Playspace for Children and Teenagers	Х	6.9 Civic Space	
6.5 Sports Areas	Х	6.10 Other Open Space	

Description:

Sports and play facilities within the Dounby Primary School grounds.



Boundary Features • Wall • Fence • Planting • Landscape feature	Wire mesh fence around most of the site, a section of stone wall and some wire fencing as well.
Surfacing • Hard • Soft	Mainly grass with a hard surface on the tennis court and safe surface on the play area.
Landscaping/natural features Planting / vegetation / habitat Geology Water body	Some small trees/ shrubs around boundary of site.

Other built features Club House Maintenance shed Play Equipment	The school
Facilities	Pitches for rugby and football, tennis court, play equipment, access to toilets and changing facilities, indoor hall and gym.
Access/entrances Open Access Gates (type) Stiles	There are metal kissing gates from the primary school and also one from Market Green.
PathsGravelSealedInformal / desire lines	There are sealed paths around the primary school. Also a path between the pitches from Market Green to the school.
Car ParkingWithin the open spacesIn close proximityNone	Plenty of parking at the school
SignageWelcomeRegulatoryInformative / interpretation	Signage for the school and Dounby centre. Also signage for the play area and no dog signs on gates to the pitches.

opon opaco i anotion.	
Recreation Sports/Games Walking/Jogging/Running Art	Various sports such as football and hockey and a play area.
Education Sports/Games Wildlife/Plants Play formal / informal Social	Used by the school for sports/games and during break times.
Events Local Agricultural Shows Music Events Tournaments / leagues	Used for sports events

Visual AmenityViews within the siteViews out of the siteOpen space provides a beneficial setting	Views out to the surrounding countryside.
Biodiversity Planted areas Natural areas	Not much planted areas
 Cultural/Historical Within the site View out of the site Open space provides a beneficial setting 	School has been here since 1976 for Birsay, Sandwick and Harray. Can see the United Free Church from the site.

Usage:

Usage:				
User Group:			X	Comments
Children			Χ	Used by all user groups.
Teenager/ Young Adult			Х	
Adults			Х	
Families			Χ	
Elderly			Χ	-
When space is used:	X	Comments		
Morning	Х	Used at vario	ous po	pints in the day depending on the time of year
Afternoon	X			
Evening	X	-		
Seasonal Use:	X	Comments		
Spring	Х			ildren all year round during break times. Used and rugby training/ matches.
Summer	Х			
Autumn	X	_		
Winter	X	-		

4- Excellent	3. Good condition	2. Fair condition,	1. Poor condition,	0. Not fit for
condition, no	no immediate	minor maintenance	immediate	purpose/unsafe,
improvement	improvements.	required. See	maintenance	major action
necessary. Review	Review in 5yrs time.	actions.	required. See	required before use.
in 10yrs time.			actions.	See actions
				immediately.

Accessible and well	Score	Comment	Potential Action
connected			
Well located, close to community	4	At the centre of the community.	None required
Disabled access	3	There are disabled parking bays and suitable surfaces for most of the site.	Entrances could be made better for disabled access.
Quality Paths, fit for purpose	4	Paths are maintained well.	None required
Accessible entrances in the right places	3	Entrances are well maintained	None required
Connected to path network/ core path	3	Connected to paths on either side of the site and runs through the middle.	
Good signage	2	Some signs have faded considerably.	New replacement signs would be a benefit
Attuactive and Appealing	Score	Comment	Potential Action
Attractive and Appealing			
Attractive with positive image	3	The school is right next to the main road so there is some noise.	Some planting could reduce noise but it is not a major issue.
Quality materials used	3	Materials are maintained well, some work on the tennis courts is needed.	Improvements to the tennis courts.
Quality furniture Bins Cycle stands Seating	3	Cycle stands and bins can be found around the school.	None required
Quality equipment	2	Equipment in reasonable condition, potential improvements needed in the future.	None required
Provide built facilities in clean, safe and usable condition	4	School maintained to a high standard.	None required
Contains attractive plants and landscape elements	2	Some variety of planting but could be improved.	Improving areas of semi-natural vegetation would benefit the site greatly.
Well maintained (natural features)	2	Trees growing through tree guards. Grass is well kept	Maintenance of trees required.

Bio diverse supporting ecological networks	Score	Comment	Potential Action
Contribute positively to biodiversity (habitats and species)	1	Tree planting needs some TLC	Additional planting would greatly enhance the site.
Contribute positively to landscape setting	1	Main use for sports etc. Planting could improve the balance.	As stated before areas of planting would improve the site.
Connect with wider green networks	2	Connected in parts but could be improved.	Has boundaries with agricultural fields but planting could improve integration.
Promote activity, health and well being	Score	Comment	Potential Action
Provide diverse play, sport and recreational facilities	4	Plenty of opportunities for play and sports.	None required.
Provide places for social interaction	4	It is at the centre of the community.	None required.
Contains high quality appropriate and carefully sited facilities to meet user needs	4	A great facility for the community.	None required.
Community benefits	Score	Comment	Potential Action
Safe and welcoming	3	Visibility is good but it could be more welcoming.	None required.
Appropriate lighting levels	3	Enough lighting for the facilities provided.	Lighting could be put along the path through the pitches for walking home in the evening.
Provide good routes to wider community facilities	3	Path along the front of the school and through the pitches into the centre of the village.	None required.
Sense of local identity and place	2	Only really the surrounding area that gives a sense of place.	Planting or public art could give a better local identity within the site.
Opportunities for community involvement in management	4	Currently managed by a committee of local people/ users.	None required.

Increasing the amount of planting and also the maintenance of the current planting needs to be improved.

Site Description

Open Space: Dounby Show Park		Surveyed by: Charlotte Slater	
public access	Managed by: West Mainland Agricultural Society		Area: Dounby

Type of open space:

6.1 Public Parks and Gardens	6.6 Green Corridors	
6.2 Private Gardens or Grounds	6.7 Natural/Semi-Natural Greenspace	
6.3 Amenity Greenspace	6.8 Other Functional Greenspace	Х
6.4 Play space for Children and Teenagers	6.9 Civic Space	
6.5 Sports Areas	6.10 Other Open Space	

Description:

The dounby show park is a large field used to facilitate the West Mainland Agricultural Show every year and some horse events.



Boundary Features	A brick wall runs around the site
• Wall	
Fence	
 Planting 	
Landscape feature	
Surfacing	Mainly grass with a couple of gravel/dirt tracks running
Hard	part way into the site.
• Soft	
Landscaping/natural	Only grass
features	
 Planting / vegetation / habitat 	
Geology	
 Water body 	

Other built features Club House Maintenance shed Play Equipment	Pavilion, large shed
Facilities Sports grounds Toilets/ Changing room Slipway Furniture Bins / Dog waste disposal	Toilets
Access/entrances Open Access Gates (type) Stiles	Gates
PathsGravelSealedInformal / desire lines	No proper paths
Car Parking Within the open spaces In close proximity None	In close proximity to North gate. A field to the South West is used on the show day for parking.
SignageWelcomeRegulatoryInformative / interpretation	Information for dog walkers.

opon opass i anstron	
Recreation	Used by dog walkers
Education Sports/Games Wildlife/Plants Play formal / informal Social	Not much educational value except during the show day.
Events Local Agricultural Shows Music Events Tournaments / leagues	Local agricultural show Horse events

Visual Amenity Views within the site Views out of the site Open space provides a beneficial setting	The site itself doesn't offer much in visual amenity but the views out to the South is a great panoramic view of Sandwick.
Biodiversity Planted areas Natural areas	Very little biodiversity
 Cultural/Historical Within the site View out of the site Open space provides a beneficial setting 	Site has been used for the West Mainland Agricultural Show since 1891.

Usage:

Usage:				1-
User Group:			X	Comments
Children		Χ	The agricultural show is a real community	
Teenager/ Young Adult			Χ	event bringing together all the user groups.
Adults			Χ	1
Families			Χ	1
Elderly			Χ	1
When space is used:	X	Comments		
Morning				
Afternoon				
Evening				
Seasonal Use:	X	Comments		
Spring				
Summer	X	Used for the	_	cultural show every year and various
Autumn				
Winter				

4. Excellent	3. Good condition	2. Fair condition,	1. Poor condition,	0. Not fit for
condition, no	no immediate	minor maintenance	immediate	purpose/unsafe,
improvement	improvements.	required. See	maintenance	major action
necessary. Review	Review in 5yrs time.	actions.	required. See	required before use.
in 10yrs time.			actions.	See actions
				immediately.

Accessible and well connected	Score	Comment	Potential Action
Well located, close to community	4	In the centre of area with various access points.	None required.
Disabled access	1	Would be hard for disabled users to use the site if the ground is wet.	Paths could be incorporated into the site but this may make it less flexible for events.
Quality Paths, fit for purpose	n/a	no paths currently in place	None required
Accessible entrances in the right places	3	Two formal entrances at each end of the site and one informal along the east side	None required.
Connected to path network/ core path	2	No path down to the South entrance, have to walk along the main road, and path most of the way to the North entrance.	Continuing paths to both entrance points.
Good signage	1	No signage to the site. Some on gates about cleaning up after dogs and fertilizer information.	Some signage to the site could be beneficial.
Attendation and Appropria	Caara	Commont	Potential Action
Attractive and Appealing Attractive with positive image	Score 3	Comment Site is off the main road so less traffic noise, no visible graffiti and not much problems with litter.	Tree planting could help reduce noise levels especially during the show day.
Quality materials used	n/a	Mainly a grass site	None required
Quality furniture Bins Cycle stands Seating	0	No furniture provided other than bins on Dounby show day.	Bins/ seating could be provided but then it also brings costs of maintaining and emptying them so may not be viable.
Quality equipment	n/a	No play equipment required.	None required
Provide built facilities in clean, safe and usable condition	2	Safe to use in average condition.	Increase maintenance.

Contains attractive plants and landscape elements	1	Good grass cover but no other planting.	Planting could be introduced to the site to make it more attractive, again it would create additional maintenance costs.
Well maintained (natural features)	3	Grass maintained well	None required.
Bio diverse supporting ecological networks	Score	Comment	Potential Action
Contribute positively to biodiversity	1	Only grass so very little use for habitat	Introduction of plants could
(habitats and species) Contribute positively to landscape setting	1	An imbalance between uses, mainly only recreational	increase biodiversity. Introduction of planting could create a better balance.
Connect with wider green networks	2	Does provide a link	If planting was introduced, it would be a better green network.
Promote activity, health and well being	Score	Comment	Potential Action
Provide diverse play, sport and recreational facilities	1	Main activities are the local agricultural show and some horse events	Site could be promoted for other activities but not essential.
Provide places for social interaction		During Dounby Show.	None required.
Contains high quality appropriate and carefully sited facilities to meet user needs	2	Some maintenance on buildings needed.	Minor maintenance to buildings.
Community benefits	Score	Comment	Potential Action
Safe and welcoming	3	Not much of a welcome but visibility is good.	Welcome to the site could be improved.
Appropriate lighting levels	n/a	Would be interference and is not needed.	None required
Provide good routes to wider community facilities	2	Not connected to designated pedestrian/ cycle routes but quiet roads.	Continue paths to the site.
Sense of local identity and place	2	Good views of the countryside out with the site.	Planting/ art work could give a sense of local identity.
Opportunities for community involvement in management	n/a	Privately owned by the West Mainland Agricultural Society, can become a member if people wish to get involved.	None required

Show park has some potential for planting to increase biodiversity and amenity values of the site. Could also potentially give shade/ shelter to livestock on show days.

Site Description

Open Space: Dounby Village Green			yed by: Alan Muir
Ownership: Council	Managed by: Council		Area: Dounby

Type of open space:

6.1 Public Parks and Gardens		6.6 Green Corridors	
6.2 Private Gardens or Grounds		6.7 Natural/Semi-Natural Greenspace	
6.3 Amenity Greenspace	X	6.8 Other Functional Greenspace	
6.4 Playspace for Children and Teenagers		6.9 Civic Space	
6.5 Sports Areas		6.10 Other Open Space	

Description:

Grass amenity area at road junction broken down into sections by areas of tarmac.



Boundary Features • Wall • Fence • Planting • Landscape feature	Not the clearest of boundaries with concrete wall of adjacent property, timber fencing and timber posts with mesh forming sections of the boundary with the rest being open.
Surfacing • Hard • Soft	Mainly grass with rough tarmac. Pavement edge contrasts with better quality stone flag paving surface visible on the other side of Hillside Road
Landscaping/natural features Planting / vegetation / habitat Geology Water body	Soil planting bed, mainly grass with Daffodils at edge.

Other built features Club House Maintenance shed Play Equipment	N/A
Facilities Sports grounds Toilets/ Changing room Slipway Furniture Bins / Dog waste disposal	Phone box, two picnic benches, two bins and a dog waste bin.
Access/entrances Open Access Gates (type) Stiles	Open
PathsGravelSealedInformal / desire lines	Smooth tarmac for pavement and cycle pathway to school. Coarser tarmac used for parking areas and access. Southern section of grass is edged with stones.
Car ParkingWithin the open spacesIn close proximityNone	Within the space and available across the road too.
Signage Welcome Regulatory Informative / interpretation	Road direction and cycle pathway signs.

Recreation Sports/Games Walking/Jogging/Running Art	Potential picnic spot
Education Sports/Games Wildlife/Plants Play formal / informal Social	Social
Events Local Agricultural Shows Music Events Tournaments / leagues	N/A

 Visual Amenity Views within the site Views out of the site Open space provides a beneficial setting 	To wider landscape with parts obscured by context either side.
BiodiversityPlanted areasNatural areas	Daffodils and grass. Soil bed looks dry but planting is fine.
 Cultural/Historical Within the site View out of the site Open space provides a beneficial setting 	N/A

Usage:				
User Group:			X	Comments
Children			Χ	
Teenager/ Young Adult			Χ	
Adults			Χ	Used at time as resting point in car.
Families			Χ	
Elderly			Χ	
When space is used:	Х	Comments		
Morning	Х			
Afternoon	X			
Evening	X			
Seasonal Use:	X	Comments		
Spring	Х			
Summer	X			
Autumn	X			
Winter	X			

4- Excellent	3. Good condition	2. Fair condition,	1. Poor condition,	0. Not fit for
condition, no	no immediate	minor maintenance	immediate	purpose/unsafe,
improvement	improvements.	required. See	maintenance	major action
necessary. Review	Review in 5yrs time.	actions.	required. See	required before use.
in 10yrs time.			actions.	See actions
-				immediately.

Accessible and well	Score	Comment	Potential Action
connected			
Well located, close to community	4	Close to shops and bus stop.	None required.
Disabled access	1	Grass may pose problems when wet. Pavement not lowered at crossing points along space.	
Quality Paths, fit for purpose	2	Fulfil function except for kerb issue and some potholes.	Fill in potholes.
Accessible entrances in the right places	N/A	Not relevant.	None required.
Connected to path network/ core path	3	Cycle pathway to school and core path nearby.	None required.
Good signage	2	Road and cycle path signage only.	Provide local information sign.
Attractive and Appealing	Score	Comment	Potential Action
Attractive with positive image	2	Southern area much better maintained. Passing cars and poor state of phone box do not detract users.	Remove or repair phone box.
Quality materials used	2	Surfacing could be better.	Resurface tarmac area or replace with more environmentally friendly alternative.
Quality furniture Bins Cycle stands Seating	2	condition. Bin at main road could be replaced. Further furniture could be added to enhance use of space.	
Quality equipment	N/A	Not relevant.	None required.
Provide built facilities in clean, safe and usable condition	2	Public toilets in good condition across from space but without disabled facilities.	Could extend existing facilities to include disabled toilet with ramped access.

Contains attractive plants and landscape elements	2	Lacks in variety and colour.	Add further varieties of planting.
Well maintained (natural features)	3	Southern area very well maintained and recently cut. Rest of space to a lesser extent.	None required.
Bio diverse supporting ecological networks	Score	Comment	Potential Action
Contribute positively to biodiversity (habitats and species)	2	Space could be enhanced as car parking breaks up space.	Additional planting.
Contribute positively to landscape setting	1	Natural aspects undermined by car access.	Resolve car park and accesses to allow more coherent grass area to be created.
Connect with wider green networks	3	Core path, cycle path and adjoining greenery.	None required.
Promote activity, health and well being	Score	Comment	Potential Action
Provide diverse play, sport and recreational facilities	1	Could benefit from further activities to encourage further use.	Provide an interesting item of play equipment or street furniture feature.
Provide places for social interaction	2	Car park focused and need to be encouraged out to be able to socialise with others.	Combination of equipment and planting actions should help this.
Contains high quality appropriate and carefully sited facilities to meet user needs	3	Public toilets in good condition.	None required.
Community benefits	Score	Comment	Potential Action
Safe and welcoming	4	Due to openness of space.	None required.
Appropriate lighting levels	2	Limited street lighting provided. Low level lighting could enhance for later usage such as the car park area.	Additional lighting.
Provide good routes to wider community facilities	4	Proximity to shops, core path and cycle route.	None required.
Sense of local identity and place	3	Surrounding views and signage help this.	None required.
Opportunities for community involvement in management	0	Could help establish active use and community ownership of space.	Enquire with local stakeholders to check feasibility.

The main issue involves the relationship between the use of the space as a car park whilst providing a greenspace. So creating a more coherent resolution such as having one access route for the car park and using an alternative ground surface for the parking area are moves that would help this. The issues of additional planting, phone box condition and the means to encourage more activity would follow on from this. The issue of disabled toilet provision is an aspect that would have to be looked into as requirement for the function of the local area.

Site Description

Open Space: Grip of Grunkahowe		Surve	yed by: Charlotte Slater
	Managed by: Not curre managed?	ently	Area: Dounby

Type of open space:

6.1 Public Parks and Gardens	6.6 Green Corridors	
6.2 Private Gardens or Grounds	6.7 Natural/Semi-Natural Greenspace	Х
6.3 Amenity Greenspace	6.8 Other Functional Greenspace	
6.4 Playspace for Children and Teenagers	6.9 Civic Space	
6.5 Sports Areas	6.10 Other Open Space	

Description:

Area of open space between the village and Quilco



Boundary FeaturesWallFencePlantingLandscape feature	Barbed wire fence
Surfacing • Hard • Soft	Rough grass and moss
Landscaping/natural features Planting / vegetation / habitat Geology Water body	Shrubs

Other built features Club House Maintenance shed Play Equipment	n/a
Facilities	n/a
Sports grounds Tailata (Observations)	
Toilets/ Changing roomSlipway	
• Furniture	
Bins / Dog waste disposal	
Access/entrances	Metal gate
 Open Access 	
Gates (type)	
Stiles	
Paths	n/a
 Gravel 	
 Sealed 	
 Informal / desire lines 	
Car Parking	Residential parking close by
 Within the open spaces 	
 In close proximity 	
None	
Signage	
• Welcome	
 Regulatory 	
Informative /	
interpretation	

Recreation Sports/Games Walking/Jogging/Running Art	Walking, wildlife watching
Education Sports/Games Wildlife/Plants Play formal / informal Social	Wildlife and ecosystems
Events Local Agricultural Shows Music Events Tournaments / leagues	n/a

Visual AmenityViews within the siteViews out of the siteOpen space provides a beneficial setting	Good visual amenity
BiodiversityPlanted areasNatural areas	natural
Cultural/HistoricalWithin the siteView out of the siteOpen space provides a beneficial setting	n/a

			•
		X	Comments
			Not sure how well it is used.
			_
			_
X	Comments		<u>I</u>
	Not sure how	v well	it is used.
	_		
X	Comments		
	Not sure how	v well	it is used.
	_		
	_		
	_		
		Not sure how	X Comments Not sure how well

4- Excellent	3. Good condition	2. Fair condition,	1. Poor condition,	0. Not fit for
condition, no	no immediate	minor maintenance	immediate	purpose/unsafe,
improvement	improvements.	required. See	maintenance	major action
necessary. Review	Review in 5yrs time.	actions.	required. See	required before use.
in 10yrs time.			actions.	See actions
				immediately.

Accessible and well connected	Score	Comment	Potential Action
Well located, close to community	3	In between the village and Quilco.	None required
Disabled access	0	No disabled access.	Provision of paths could decrease biodiversity value of site
Quality Paths, fit for purpose	0	No paths within site	Provision of paths could decrease biodiversity value of site
Accessible entrances in the right places	1	Not apparent as an entrance, but is well maintained.	Better signage
Connected to path network/ core path	2	Paths to the site.	Provision of paths through the site could decrease biodiversity value of site
Good signage	0	No signs at site	A sign at the gate would be beneficial.
Attractive and Appealing	Score	Comment	Potential Action
Attractive with positive image	3	Limited noise, but located away from roads, very little evidence of litter/ vandalism	None required
Quality materials used	n/a	None required	None required
Quality furniture Bins Cycle stands Seating	n/a	None required	None required
Quality equipment	n/a	None required	None required
Provide built facilities in clean, safe and usable condition		None required	None required
Contains attractive plants and landscape elements	3	Natural area at the back of the village.	None required
Well maintained (natural features)	n/a	Not currently managed.	None required

Bio diverse supporting ecological networks	Score	Comment	Potential Action
Contribute positively to biodiversity (habitats and species)	4	Natural area with minimal human interference.	None required
Contribute positively to landscape setting	2	Adequate relationship	Not much for recreation but may not be important.
Connect with wider green networks	4	Integrated into the wider green networks very well	None required
	0	0	Potential Action
Promote activity, health and well being	Score	Comment	
Provide diverse play, sport and recreational facilities	n/a	Not the intention of the site.	None required
Provide places for social interaction	1	Not the intention of the site.	None required
Contains high quality appropriate and carefully sited facilities to meet user needs	n/a	None required	None required
Community benefits	Score	Comment	Potential Action
Safe and welcoming	4	No areas of poor visibility or entrapment points.	None required
Appropriate lighting levels	n/a	Could disturb wildlife.	None required
Provide good routes to wider community facilities	2	Not connected to designated paths but quiet roads.	None required
Sense of local identity and place	4	Clear sense of local identity and place on site.	None required
Opportunities for community involvement in management	0	No community involvement	Not sure if site is really managed at all, but community involvement could reduce maintenance costs.

Nice natural area in the village, some management could enhance the space but not essential.

Site Description

Open Space: Ingleside	Surveyed by: Charlotte Slater		
Ownership: Private	Managed by: ?	Area: Dounby	

Type of open space:

6.1 Public Parks and Gardens		6.6 Green Corridors	
6.2 Private Gardens or Grounds		6.7 Natural/Semi-Natural Greenspace	
6.3 Amenity Greenspace	Х	6.8 Other Functional Greenspace	
6.4 Playspace for Children and Teenagers		6.9 Civic Space	
6.5 Sports Areas		6.10 Other Open Space	

Description:

Area of grass in front of housing **Boundary Features** No boundary features. Wall Fence Planting Landscape feature Surfacing Grass Hard Soft Landscaping/natural n/a features Planting / vegetation / habitat Geology Water body

Other built features Club House Maintenance shed Play Equipment	Ruined cottages.
Facilities	n/a
Sports groundsToilets/ Changing room	
• Slipway	
 Furniture 	
Bins / Dog waste disposal	
Access/entrances	Open access
 Open Access 	
Gates (type)	
Stiles	
Paths	n/a
 Gravel 	
 Sealed 	
 Informal / desire lines 	
Car Parking	n/a
 Within the open spaces 	
 In close proximity 	
None	
Signage	n/a
 Welcome 	
 Regulatory 	
Informative /	
interpretation	

Recreation Sports/Games Walking/Jogging/Running Art	Games
Education Sports/Games Wildlife/Plants Play formal / informal Social	Games, social, play informal/formal
Events Local Agricultural Shows Music Events Tournaments / leagues	n/a

Visual AmenityViews within the siteViews out of the siteOpen space provides a beneficial setting	Views out to surround countryside.
BiodiversityPlanted areasNatural areas	n/a
Cultural/HistoricalWithin the siteView out of the siteOpen space provides a beneficial setting	n/a

Usage:				
User Group:			X	Comments
Children	Children		Χ	Mainly used by the people living around
Teenager/ Young Adult			X	the edge.
Adults				
Families			X	
Elderly				
When space is used:	X	Comments		
Morning	Х	Used throug	hout t	he day.
Afternoon	X			
Evening	X			
Seasonal Use:	X	Comments		
Spring	Х	Used throug	hout t	he year.
Summer	X	_		
Autumn	X			
Winter	X			

4- Excellent	3. Good condition	2. Fair condition,	1. Poor condition,	0. Not fit for
condition, no	no immediate	minor maintenance	immediate	purpose/unsafe,
improvement	improvements.	required. See	maintenance	major action
necessary. Review	Review in 5yrs time.	actions.	required. See	required before use.
in 10yrs time.			actions.	See actions
				immediately.

Accessible and well connected	Score	Comment	Potential Action
Well located, close to community	4	In the centre of the village.	None required.
Disabled access	1	Limited wheelchair access.	Better access could be provided.
Quality Paths, fit for purpose	2	Generally good but only along one edge.	More paths could be provided through the site.
Accessible entrances in the right places	n/a	Open access	None required.
Connected to path network/ core path	2	Path along the edge of site.	More paths could be provided through the site.
Good signage	n/a	No information required.	None required.
Attractive and Appealing	Score	Comment	Potential Action
Attractive with positive image	2	Some intrusion by noise, right next to a main road.	Some planting along road edge could reduce noise.
Quality materials used	n/a	Not relevant	None required.
Quality furniture Bins Cycle stands Seating	0	No furniture.	Some seating would be beneficial
Quality equipment	n/a	None required	None required
Provide built facilities in clean, safe and usable condition		Not relevant	None required
Contains attractive plants and landscape elements	0	Only grass	Additional planting in space could enhance it.
Well maintained (natural features)	2	Well maintained, some weeds.	None required
Bio diverse supporting ecological networks	Score	Comment	Potential Action
Contribute positively to biodiversity (habitats and species)	0	Opportunity to support biodiversity not taken.	More planting could increase the biodiversity.

	1 4		1 4 1 1 1 1 1 1 1 1 1 1 1 1 1 1 1 1 1 1
Contribute positively to landscape setting	1	Imbalance between elements.	Introducing more planting could create a better relationship
			between uses.
Connect with wider green networks	3	Integrated well.	None required
Promote activity, health and well being	Score	Comment	Potential Action
Provide diverse play, sport and recreational facilities	n/a	Not relevant.	None required
Provide places for social interaction	2	Some social interaction	Some seating could create more social interaction.
Contains high quality appropriate and carefully sited facilities to meet user needs	n/a	Not relevant.	None required
O a management to a large a fit a			
Community benefits	Score	Comment	Potential Action
Safe and welcoming	Score 4	Comment No areas of poor visibility or entrapment points.	Potential Action None required
		No areas of poor visibility	
Safe and welcoming	4	No areas of poor visibility or entrapment points.	None required
Safe and welcoming Appropriate lighting levels Provide good routes to wider	4 n/a	No areas of poor visibility or entrapment points. None required Good connection to	None required None required

Additional Comments.
Some planting could create a really nice space.

Site Description

Open Space: Market Green		Surve	yed by: Charlotte Slater
Ownership: Public	Managed by: Council		Area: Dounby

Type of open space:

6.1 Public Parks and Gardens		6.6 Green Corridors	
6.2 Private Gardens or Grounds		6.7 Natural/Semi-Natural Greenspace	
6.3 Amenity Greenspace		6.8 Other Functional Greenspace	
6.4 Playspace for Children and Teenagers	Х	6.9 Civic Space	
6.5 Sports Areas		6.10 Other Open Space	

Description:
Play area located between houses.



Boundary Features • Wall • Fence • Planting • Landscape feature	Mixture of concrete wall, wire mesh fence and wooden fence
Surfacing • Hard • Soft	Mainly grass with safety matting around play equipment.
Landscaping/natural features Planting / vegetation / habitat Geology Water body	Trees along the boundary of the site but not actually within it.

Other built features Club House Maintenance shed Play Equipment	Has three pieces of equipment.
Facilities	A couple of benches and picnic benches and a bin.
Access/entrances Open Access Gates (type) Stiles	Three gates into the site, two wooden and one metal kissing gate.
PathsGravelSealedInformal / desire lines	Concrete path part of the way into the site.
Car ParkingWithin the open spacesIn close proximityNone	Parking can be found within close proximity.
SignageWelcomeRegulatoryInformative / interpretation	Some signage.

Recreation Sports/Games Walking/Jogging/Running Art	Can use the play equipment.
Education Sports/Games Wildlife/Plants Play formal / informal Social	Informal play
EventsLocal Agricultural ShowsMusic EventsTournaments / leagues	n/a

Visual Amenity Views within the site Views out of the site Open space provides a beneficial setting	Surrounded by houses but trees give a visual amenity.
BiodiversityPlanted areasNatural areas	Mainly grass so not much biodiversity.
Cultural/HistoricalWithin the siteView out of the siteOpen space provides a beneficial setting	n/a

Usage:				
User Group:			X	Comments
Children	Children		Х	Space for younger children.
Teenager/ Young Adult				1
Adults				-
Families			X	-
Elderly				-
When space is used:	X	Comments		I
Morning		Space is q	uite run	down, not sure if it is really used much.
Afternoon		_		
Fuening		_		
Evening				
Seasonal Use:	X	Comments		
Spring		Space is q	uite run	down, not sure if it is really used much.
Summer				
Autumn		_		
Winter				

4- Excellent	3. Good condition	2. Fair condition,	1. Poor condition,	0. Not fit for
condition, no	no immediate	minor maintenance	immediate	purpose/unsafe,
improvement	improvements.	required. See	maintenance	major action
necessary. Review	Review in 5yrs time.	actions.	required. See	required before use.
in 10yrs time.			actions.	See actions
				immediately.

Accessible and well connected	Score	Comment	Potential Action
Well located, close to community	4	Right in the centre of a group of housing.	None required.
Disabled access	3	A short walk from parking, most gates accessible.	None required.
Quality Paths, fit for purpose	n/a	Mainly grass	None required.
Accessible entrances in the right places	3	Three access points connecting surrounding housing.	None required.
Connected to path network/ core path	3	Paths to the site.	None required.
Good signage	0	No signs.	Signs for non-residents could be helpful.
Attractive and Appealing	Score	Comment	Potential Action
Attractive with positive image	3	Quite a quiet spot and kept tidy	None required.
Quality materials used	2	Some safety matting starting to sink and cause water to be retained.	Replace matting.
Quality furniture Bins Cycle stands Seating	3	Plenty of seating and bins are provided. No cycle stands but not really relevant.	None required.
Quality equipment	1	Safety matting needs maintenance and equipment looks well used.	Replace matting and equipment.
Provide built facilities in clean, safe and usable condition	n/a	Conditions of facilities not relevant to the site.	None required.
Contains attractive plants and landscape elements	3	Grass in good condition and trees outside boundary are attractive.	None required.
Well maintained (natural features)	4	Grass maintained well.	None required.

Bio diverse supporting	Score	Comment	Potential Action
ecological networks			
Contribute positively to biodiversity (habitats and species)	1	Only grass in site so not much contribution to biodiversity.	Incorporate some planting into site.
Contribute positively to landscape setting	1	Mainly recreational.	Including planting cold increase natural and amenity elements.
Connect with wider green networks	1	In close proximity but not really integrated.	Planting cold integrate space better.
Promote activity, health and well being	Score	Comment	Potential Action
Provide diverse play, sport and recreational facilities	2	Few pieces of play equipment but could be improved.	Improvement to play equipment.
Provide places for social interaction	3	Seating provided and in the middle of housing so could be used as a meeting place.	None required.
Contains high quality appropriate and carefully sited facilities to meet user needs	n/a	Site too small to provide built facilities. Public toilets just outside the site.	None required.
	0	0	Detection Action
Community benefits	Score	Comment	Potential Action
Safe and welcoming	4	No areas of poor visibility or entrapment points.	None required.
Appropriate lighting levels	n/a	No lighting, could be inappropriate with all the housing around the boundary.	None required.
Provide good routes to wider community facilities	3	Good connection to paths.	None required.
Sense of local identity and place	0	No sense of identity or place.	Upgrading play equipment (natural play?) and planting could give a better sense of identity and place.
Opportunities for community involvement in management	0	No community involvement.	Community involvement can reduce maintenance costs.

Nice little area just needs some TLC.	

Site Description

Open Space: Open space across from Post Office			yed by: Alan Muir
Ownership: Council	Managed by: Council		Area: Dounby

Type of open space:

6.1 Public Parks and Gardens		6.6 Green Corridors	
6.2 Private Gardens or Grounds		6.7 Natural/Semi-Natural Greenspace	
6.3 Amenity Greenspace	Х	6.8 Other Functional Greenspace	
6.4 Playspace for Children and Teenagers		6.9 Civic Space	
6.5 Sports Areas		6.10 Other Open Space	

Description:Area of grass fronting the main road.



Boundary Features • Wall • Fence • Planting • Landscape feature	West boundary is a stone wall. North boundary is defined by area of longer grass.
Surfacing • Hard • Soft	Grass
Landscaping/natural features Planting / vegetation / habitat Geology Water body	Grass with some daisies and snowdrops visible.

Other built features Club House Maintenance shed Play Equipment	N/A
Facilities Sports grounds Toilets/ Changing room Slipway Furniture Bins / Dog waste disposal	N/A
Access/entrances Open Access Gates (type) Stiles	Open access
PathsGravelSealedInformal / desire lines	Pavement runs alongside edge of the space.
Car ParkingWithin the open spacesIn close proximityNone	In close proximity
Signage Welcome Regulatory Informative / interpretation	N/A

Recreation Sports/Games Walking/Jogging/Running Art	Does not look used.
Education Sports/Games Wildlife/Plants Play formal / informal Social	N/A
Events Local Agricultural Shows Music Events Tournaments / leagues	N/A

 Visual Amenity Views within the site Views out of the site Open space provides a beneficial setting 	Limited views to wider landscape.
BiodiversityPlanted areasNatural areas	Grass with some flowering.
 Cultural/Historical Within the site View out of the site Open space provides a beneficial setting 	N/A

Usage:					
User Group:			X	Comments	
Children				Not used.	
Teenager/ Young Adult					
Adults					
Families					
Elderly					
When space is used:	Х	Comments			
Morning					
Afternoon					
, atterneon					
Evening					
Seasonal Use:	X	Comments			
Spring					
Summer					
Autumn					
Winter					

4- Excellent	3. Good condition	2. Fair condition,	1. Poor condition,	0. Not fit for
condition, no	no immediate	minor maintenance	immediate	purpose/unsafe,
improvement	improvements.	required. See	maintenance	major action
necessary. Review	Review in 5yrs time.	actions.	required. See	required before use.
in 10yrs time.			actions.	See actions
-				immediately.

Accessible and well	Score	Comment	Potential Action
connected			
Well located, close to community	4	On main road and near bus stop.	None required.
Disabled access	3	Level site with nearby non-designated parking available.	None required.
Quality Paths, fit for purpose	N/A	Not relevant.	None required.
Accessible entrances in the right places	N/A	Not relevant.	None required.
Connected to path network/ core path	3	Crossing points in place.	None required.
Good signage	N/A	Not relevant.	None required.
Attractive and Appealing	Score	Comment	Potential Action
Attractive with positive image	3	Some noise from passing cars.	None required.
Quality materials used	N/A	Not relevant.	None required.
Quality furniture Bins Cycle stands Seating	N/A	Not relevant.	None required.
Quality equipment	N/A	Not relevant.	None required.
Provide built facilities in clean, safe and usable condition	N/A	Not relevant.	None required.
Contains attractive plants and landscape elements	2	Nature of space which could be enhanced with further planting.	Additional planting.
Well maintained (natural features)	2	Quite a few weeds and uneven grass cutting.	Grass maintenance required.

Bio diverse supporting ecological networks	Score	Comment	Potential Action
Contribute positively to biodiversity (habitats and species)	1	Nature of space limits biodiversity contribution.	Additional planting.
Contribute positively to landscape setting	1	Size of space enables potential as informal kickabout space but lacks usage.	Provide 5-a side goalposts.
Connect with wider green networks	1	Close to other greenspaces but not connected.	None required.
Promote activity, health and well being	Score	Comment	Potential Action
Provide diverse play, sport and recreational facilities	0	Could be better utilised whether as a gathering space or small kickabout area.	Addition of numerous planting and landscape features.
Provide places for social interaction	1	Lacks incentives to stay in the space to promote such interactions.	See previous action.
Contains high quality appropriate and carefully sited facilities to meet user needs	N/A	Not relevant.	None required.
Community benefits	Score	Comment	Potential Action
Safe and welcoming	4	As relatively open space.	None required.
Appropriate lighting levels	N/A	Lighting would create unnecessary light pollution.	None required.
Provide good routes to wider community facilities	3	Bus stop nearby.	None required.
Sense of local identity and place	2	map or local information to compliment bus stop.	Add map with local information.
Opportunities for community involvement in management	0	Could establish as communal space for businesses to utilise as breakout space.	Engage with local businesses to check feasibility.

Additional Comments:

Due to more suitable spaces offered in the form of the school for sporting activities as well as play equipment provided in the nearby play area, any improvements to this space should add to the diversity of spaces offered. This could be in the form of a natural focus with planting and landscaping features.

Site Description

Open Space: Open space at bus stop			Surveyed by: Alan Muir	
Ownership: Council Managed by: Council			Area: Dounby	

Type of open space:

6.1 Public Parks and Gardens		6.6 Green Corridors	
6.2 Private Gardens or Grounds		6.7 Natural/Semi-Natural Greenspace	
6.3 Amenity Greenspace	X	6.8 Other Functional Greenspace	
6.4 Playspace for Children and Teenagers		6.9 Civic Space	
6.5 Sports Areas		6.10 Other Open Space	

Description:

Long grass area with bus stop.



Boundary Features • Wall • Fence • Planting • Landscape feature	Fronts main road with pavement along rear.
Surfacing • Hard • Soft	Grass with some paving stone paths. Concrete areas for bus stop and cycle racks.
Landscaping/natural features Planting / vegetation / habitat Geology Water body	Grass with some areas overgrown with weeds and daisies.

Other built features Club House Maintenance shed Play Equipment	Bus stop shelter and wheelie bin enclosure.
 Facilities Sports grounds Toilets/ Changing room Slipway Furniture Bins / Dog waste disposal 	Two benches, a bin and a cycle rack.
Access/entrances Open Access Gates (type) Stiles	Open access
PathsGravelSealedInformal / desire lines	Paving stone paths most of which align with doorways of adjacent properties. Also tarmacked path to Market Green.
Car ParkingWithin the open spacesIn close proximityNone	Along road space fronts onto.
SignageWelcomeRegulatoryInformative / interpretation	N/A

open opase i anotien.	-
Recreation Sports/Games Walking/Jogging/Running Art	Walking
Education Sports/Games Wildlife/Plants Play formal / informal Social	Social
Events Local Agricultural Shows Music Events Tournaments / leagues	N/A

 Visual Amenity Views within the site Views out of the site Open space provides a beneficial setting 	Views restricted to along the main road.
BiodiversityPlanted areasNatural areas	Grass
Cultural/HistoricalWithin the siteView out of the siteOpen space provides a beneficial setting	N/A

Usage:				
User Group:			X	Comments
Children			Χ	Dependant on use of bus stop.
Teenager/ Young Adult			Χ	
Adults			Χ	
Families			Χ	
Elderly			Χ	
When space is used:	X	Comments		
Morning	Х			
Afternoon	X			
Evening	X			
Seasonal Use:	X	Comments		
Spring	X			
Summer	X			
Autumn	X			
Winter	X			

4- Excellent	3. Good condition	2. Fair condition,	1. Poor condition,	0. Not fit for
condition, no	no immediate	minor maintenance	immediate	purpose/unsafe,
improvement	improvements.	required. See	maintenance	major action
necessary. Review	Review in 5yrs time.	actions.	required. See	required before use.
in 10yrs time.			actions.	See actions
•				immediately.

Accessible and well connected	Score	Comment	Potential Action
Well located, close to community	4	Bus stop is part of space off main road.	None required.
Disabled access	3	No designated disabled spaces but numerous parking available. Is a level site adjacent to pavement.	None required.
Quality Paths, fit for purpose	1	ŏ	Remove except for one which provides access to bin enclosure which could be widened.
Accessible entrances in the right places	N/A	Not relevant.	None required.
Connected to path network/ core path	3	Crossing points provided.	None required.
Good signage	3	Bus stop timetable and electronic timings.	None required.
Attractive and Appealing	Score	Comment	Potential Action
Attractive with positive image	2	Noise from passing cars but mainly let down by overall standard of space.	See maintenance and furniture actions.
Quality materials used	2	Timber of benches and cracked paving need attention.	Replace cracked paving stones.
Quality furniture Bins Cycle stands Seating	2	Cycle stand in good condition. Bin and benches could be replaced due to poor condition.	Replace benches.
Quality equipment	N/A	Not relevant.	None required.
Provide built facilities in clean, safe and usable condition	N/A	Not relevant.	None required.
Contains attractive plants and landscape elements	1	Grass of poor quality and could be enhanced.	, -
Well maintained (natural features)	1	Weeds and areas of overgrowth evident.	Requires maintenance to be carried out.

Bio diverse supporting ecological networks	Score	Comment	Potential Action
Contribute positively to biodiversity (habitats and species)	1	Detracts from streetscape.	Combination of additional planting and improved maintenance should resolve.
Contribute positively to landscape setting	1	Better standard of space and equipment should encourage use.	See maintenance and furniture actions.
Connect with wider green networks	1	In close proximity but not integrated.	Improve green network linkages.
Promote activity, health and well being	Score	Comment	Potential Action
Provide diverse play, sport and recreational facilities	N/A	Not relevant.	None required.
Provide places for social interaction	2	Due to adjacent housing and nearby shops but is obscured by parked cars.	Maintenance and furniture actions should improve.
Contains high quality appropriate and carefully sited facilities to meet user needs	N/A	Not relevant.	None required.
Community benefits	Score	Comment	Potential Action
Safe and welcoming	4	No visibility or entrapment issues.	None required.
Appropriate lighting levels	N/A	Street lighting along road edge.	None required.
Provide good routes to wider community facilities	4	Bus stop and cycle None require provisions on main road.	
Sense of local identity and place	2	Could enhance through map or local information to compliment bus stop. Add map with local info	
Opportunities for community involvement in management	0	Could establish as communal space for businesses to utilise as breakout space.	Engage with local businesses to check feasibility.

Additional Comments:

As a linear space along the main road, could be better utilised to compliment surrounding businesses. Main priorities involve addressing the maintenance and furniture issues by introducing planting possibly to conceal the bin enclosure plus more substantial seating areas to allow car users to stop off and have a break. Enhancing the biodiversity value of the space should improve the local value of the space.

Site Description

Open Space: Quilco		Surveyed by: Charlotte Slater		
Ownership: Public	Managed by: Orkney Housing Association?		Area: Dounby	

Type of open space:

6.1 Public Parks and Gardens		6.6 Green Corridors	
6.2 Private Gardens or Grounds		6.7 Natural/Semi-Natural Greenspace	
6.3 Amenity Greenspace	Х	6.8 Other Functional Greenspace	
6.4 Playspace for Children and Teenagers		6.9 Civic Space	
6.5 Sports Areas		6.10 Other Open Space	

Description:

Area of rough grass on edge of housing estate.



 Wall Fence Planting Landscape feature	Wire fence along one side.
Surfacing • Hard • Soft	Rough grass
Landscaping/natural	Rough grass and a few wild flowers.
features	
Planting / vegetation / habitat	
 Geology 	
 Water body 	

Other built features Club House Maintenance shed Play Equipment	n/a
 Facilities Sports grounds Toilets/ Changing room Slipway Furniture Bins / Dog waste disposal 	n/a
Access/entrances Open Access Gates (type) Stiles	Open access
Paths Gravel Sealed Informal / desire lines	Sealed path along the top
Car ParkingWithin the open spacesIn close proximityNone	Some parking but meant for residents and visitors.
Signage Welcome Regulatory Informative / interpretation	No signage.

opon opaco i anotion.	
Recreation Sports/Games Walking/Jogging/Running Art	n/a
Education Sports/Games Wildlife/Plants Play formal / informal Social	n/a
Events Local Agricultural Shows Music Events Tournaments / leagues	n/a

Visual Amenity Views within the site Views out of the site Open space provides a beneficial setting	Some nice views back into the Dounby village.
BiodiversityPlanted areasNatural areas	Probably has some biodiversity properties but not maintained.
Cultural/HistoricalWithin the siteView out of the siteOpen space provides a beneficial setting	n/a

Usage:				
User Group:			X	Comments
Children				Doesn't appear to be used.
Teenager/ Young Adult				1
Adults				1
Families				
Elderly				
When space is used:	X	Comments		I
Morning		Doesn't ap	pear to	be used.
Afternoon				
Evening				
Seasonal Use:	X	Comments		
Spring		Doesn't ap	pear to	be used.
Summer				
Autumn				
Winter				

4- Excellent	3. Good condition	2. Fair condition,	1. Poor condition,	0. Not fit for
condition, no	no immediate	minor maintenance	immediate	purpose/unsafe,
improvement	improvements.	required. See	maintenance	major action
necessary. Review	Review in 5yrs time.	actions.	required. See	required before use.
in 10yrs time.			actions.	See actions
-				immediately.

Accessible and well connected	Score	Comment	Potential Action
Well located, close to community	4	Right on peoples doorstep in the Quilco area.	None required.
Disabled access	0	On a slope and no paths	Access could be improved
Quality Paths, fit for purpose	1	One path along the top, none in the actual site.	Path down into the site would be an improvement.
Accessible entrances in the right places	n/a	Open site.	None required.
Connected to path network/ core path	3	On main path through houses.	None required.
Good signage	n/a	No signage needed currently.	None required.
Attractive and Appealing	Score	Comment	Potential Action
Attractive with positive image	1	Not a very attractive site at present time.	Development of planting would make it more attractive.
Quality materials used	n/a	None used currently	None required.
Quality furniture Bins Cycle stands Seating	n/a	None used currently If space were develo communal garden, for should be consider	
Quality equipment	n/a	Don't think it is necessary.	None required.
Provide built facilities in clean, safe and usable condition		Site too small for built facilities.	None required.
Contains attractive plants and landscape elements	0	Just rough grass and wild flowers, not as attractive as it could be.	Even just getting rid of the rough grass and encouraging more wildflowers would make space more attractive.
Well maintained (natural features)	n/a	Maintenance not relevant at the moment.	None required.

Bio diverse supporting ecological networks	Score	Comment	Potential Action
Contribute positively to biodiversity (habitats and species)	1	Natural/semi- natural area in need of some maintenance.	Maintenance issues.
Contribute positively to landscape setting	1	Imbalance between uses.	Improving site could increase natural and amenity elements of site.
Connect with wider green networks	2	Connects with Grip of Grunkahowe, but could be improved.	Promoting wildflowers cold help with integration.
Promote activity, health and well being	Score	Comment	Potential Action
Provide diverse play, sport and recreational facilities	0	Not used.	Development of site into a garden/ wildflower area could provide recreational space.
Provide places for social interaction	0	Not used	Development into a garden/ wildflower area could provide more social interaction between residents.
Contains high quality appropriate and carefully sited facilities to meet user needs	n/a	Too small for facilities.	None required.
	_		
Community benefits	Score	Comment	Potential Action
Safe and welcoming	4	No area of poor visibility or entrapment points.	None required.
Appropriate lighting levels	n/a	Could create unwanted light pollution.	None required.
Provide good routes to wider community facilities	3	Connected to paths through housing area.	None required.
Sense of local identity and place	1	out of site is only indicator of place.	Development of site could give it an identity
Opportunities for community involvement in management	0	Plenty of opportunity	Could be developed into a community garden/ wildflower area.

Additional Comments:

Clearly just a site left over from development, planting could give it more visual amenity.

Site Description

Open Space: Smithfield		Surve	yed by: Charlotte Slater
Ownership: Public	Managed by: Council		Area: Dounby

Type of open space:

6.1 Public Parks and Gardens		6.6 Green Corridors	
6.2 Private Gardens or Grounds		6.7 Natural/Semi-Natural Greenspace	
6.3 Amenity Greenspace	Х	6.8 Other Functional Greenspace	
6.4 Playspace for Children and Teenagers		6.9 Civic Space	
6.5 Sports Areas		6.10 Other Open Space	

Description:Small area of grass behind the Smithfield Hotel.



Boundary Features	Concrete wall around most of the site.
• Wall	
• Fence	
 Planting 	
 Landscape feature 	
Surfacing	grass
Hard	
Soft	
Landscaping/natural	Grass, trees on boundary
features	
 Planting / vegetation / habitat 	
 Geology 	
Water body	

Other built features Club House Maintenance shed Play Equipment	n/a
Facilities Sports grounds Toilets/ Changing room Slipway Furniture Bins / Dog waste disposal	Toilets nearby
Access/entrances Open Access Gates (type) Stiles	Open access
PathsGravelSealedInformal / desire lines	There is a tarmac path along the edge of the part of the site.
Car ParkingWithin the open spacesIn close proximityNone	There is a car park across the main road.
Signage Welcome Regulatory Informative / interpretation	No signage

opon opass i anstron	
Recreation Sports/Games Walking/Jogging/Running Art	n/a
Education Sports/Games Wildlife/Plants Play formal / informal Social	n/a
Events Local Agricultural Shows Music Events Tournaments / leagues	n/a

Visual Amenity Views within the site Views out of the site Open space provides a beneficial setting	The space creates a break in the built environment and trees around edge make it pleasing.
BiodiversityPlanted areasNatural areas	Trees on boundary
Cultural/HistoricalWithin the siteView out of the siteOpen space provides a beneficial setting	n/a

Usage:				
User Group:			X	Comments
Children			Doesn't appear to be used.	
Teenager/ Young Adult				1
Adults				1
Families				
Elderly				
When space is used:	X	Comments		I
Morning		Doesn't app	pear to	be used.
Afternoon				
Evening				
Seasonal Use:	X	Comments		
Spring		Doesn't app	pear to	be used.
Summer				
Autumn				
Winter				

4- Excellent	3. Good condition	2. Fair condition,	1. Poor condition,	0. Not fit for
condition, no	no immediate	minor maintenance	immediate	purpose/unsafe,
improvement	improvements.	required. See	maintenance	major action
necessary. Review	Review in 5yrs time.	actions.	required. See	required before use.
in 10yrs time.			actions.	See actions
-				immediately.

Accessible and well connected	Score	Comment	Potential Action
Well located, close to community	4	In the centre of the village.	None required.
Disabled access	3	Path along edge, wet weather would pose problem for going on the grass.	None required.
Quality Paths, fit for purpose	3	Path along edge generally good.	None required.
Accessible entrances in the right places	n/a	Open space.	None required.
Connected to path network/ core path	3	Paths to the site, not feasible to have them running through it.	None required.
Good signage	n/a	No information needed.	None required.
Attractive and Appealing	Score	Comment	Potential Action
Attractive with positive image	3	Limited noise but located away from roads. Very little evidence of litter or vandalism.	None required.
Quality materials used	n/a	Not relevant.	None required.
Quality furniture Bins Cycle stands Seating	0	None	Could benefit from seating.
Quality equipment	n/a	none required, market green play area around the corner	None required.
Provide built facilities in clean, safe and usable condition	n/a	Not relevant.	None required.
Contains attractive plants and landscape elements	1	Space contains only grass, some planting could enhance space.	Planting could improve space.
Well maintained (natural features)	4	Grass cleanly cut	None required.

Bio diverse supporting ecological networks	Score	Comment	Potential Action
Contribute positively to biodiversity (habitats and species)	1	Only cut grass	Some planting in the site could be beneficial.
Contribute positively to landscape setting	2	Adequate relationship	Planting could create a better balance between elements.
Connect with wider green networks	2	Connected to market green	Planting could help create better connections to green network.
Promote activity, health and well being	Score	Comment	Potential Action
Provide diverse play, sport and recreational facilities	n/a	Play and sports facilities not relevant to this space.	None required.
Provide places for social interaction	3	Good opportunity	None required.
Contains high quality appropriate and carefully sited facilities to meet user needs	n/a	Not relevant.	None required.
Community benefits	Score	Comment	Potential Action
Safe and welcoming	4	No areas of poor visibility or entrapment points.	None required.
Appropriate lighting levels	2	One street lamp.	Potential to create better lighting, but could cause unwanted light pollution.
Provide good routes to wider community facilities	3	Good connection to paths.	None required.
Sense of local identity and place	1	Not much sense of place	Something unique in the space could improve it.
Opportunities for community involvement in management	0	No community involvement.	If site was developed, community involvement could be beneficial.

Additional Comments:

Space is a nice amenity area, adding planting could make it better and could also reduce maintenance costs.

Eday Community School



	Overall	%	74						
	Overall Overall	score	92/95						
	% !	CB	99						
	akdowr	PA	75						
	Score criteria breakdown %	ВD	83						
	ore crite	AA	6/						
)SC	AWC	52						
	Sub Category		6.22 Schools			ı			6.51 Playing Field
tlement boundary)	PAN65 Typology		6.2 Private	Gardens or	Grounds	6.4 Playspace for	Children and	Teenagers	6.5 Sports Areas
vithin nearest set	Management		Council						
Eday Community School (not within nearest settlement boundary)	Name of Site		Eday Community Council	School					
Eday Comn	Reference		ED01						

Score criteria key:

AWC - Accessible and well connected; AA- Attractive and appealing; BD- Bio diverse supporting ecological networks; PA- Promote activity, health and wellbeing; and CB- Community benefits.

Site Description

Open Space: Eday Community School			Surveyed by: Alan Muir		
Ownership: Council	Managed by: Council		Area: Eday		

Type of open space:

6.1 Public Parks and Gardens		6.6 Green Corridors	
6.2 Private Gardens or Grounds		6.7 Natural/Semi-Natural Greenspace	
6.3 Amenity Greenspace		6.8 Other Functional Greenspace	
6.4 Playspace for Children and Teenagers	Х	6.9 Civic Space	
6.5 Sports Areas	Х	6.10 Other Open Space	

Description:

School grounds which include play area, grass, semi-natural areas, planting boxes, tarmac area and a wind turbine.



Boundary Features • Wall • Fence • Planting • Landscape feature	Aluminium post with mesh, timber post with mesh, stone and roughcast walls for area at school entrance.
Surfacing Hard Soft	Grass, tarmac, gravel and rubber matting.
Landscaping/natural features Planting / vegetation / habitat Geology Water body	Shrubs, bushes, trees, flower pots and plant boxes.

Other built features Club House Maintenance shed Play Equipment	Slide, two playhouses (one with climbing frame, the other with a slide), swings, tunnel and interactive panel.
Facilities Sports grounds Toilets/ Changing room Slipway Furniture Bins / Dog waste disposal	Picnic benches, benches and a bin within tarmac play area.
Access/entrances Open Access Gates (type) Stiles	Metal gates with push/pull slide latch.
PathsGravelSealedInformal / desire lines	Minimal gravel path to play area.
Car ParkingWithin the open spacesIn close proximityNone	In close proximity within dedicated spaces.
SignageWelcomeRegulatoryInformative / interpretation	Play area user age, world map, cloud types, water cycle informative signs, school information for visitors and wind turbine access signage.

Recreation Sports/Games Walking/Jogging/Running Art	Sports, games, walking, jogging and running.
Education Sports/Games Wildlife/Plants Play formal / informal Social	Sports, games, plants, play (both formal and informal) and social. School grow vegetables.
EventsLocal Agricultural ShowsMusic EventsTournaments / leagues	N/A

 Visual Amenity Views within the site Views out of the site Open space provides a beneficial setting 	Can see harbour from front tarmac area. Otherwise wide open landscape.
Biodiversity Planted areas Natural areas	Various semi-natural areas with paths cut through for access. Planting boxes and flower pots also used. Bird table at edge of planting area.
 Cultural/Historical Within the site View out of the site Open space provides a beneficial setting 	Views of land and sea context.

Usage:

Usage:					
User Group:			X	Comments	
Children			Χ		
Teenager/ Young Adult			Χ		
Adults			Χ	To supervise.	
Families			Χ	u u	
Elderly			Х	u u	
When space is used:	Х	Comments			
Morning	X				
Afternoon	X				
Evening	X	During sunn	er s	easons.	
Seasonal Use:	X	Comments			
Spring	X				
Summer	X				
Autumn	X				
Winter	X				

4- Excellent	3. Good condition	2. Fair condition,	1. Poor condition,	0. Not fit for
condition, no	no immediate	minor maintenance	immediate	purpose/unsafe,
improvement	improvements.	required. See	maintenance	major action
necessary. Review	Review in 5yrs time.	actions.	required. See	required before use.
in 10yrs time.			actions.	See actions
-				immediately.

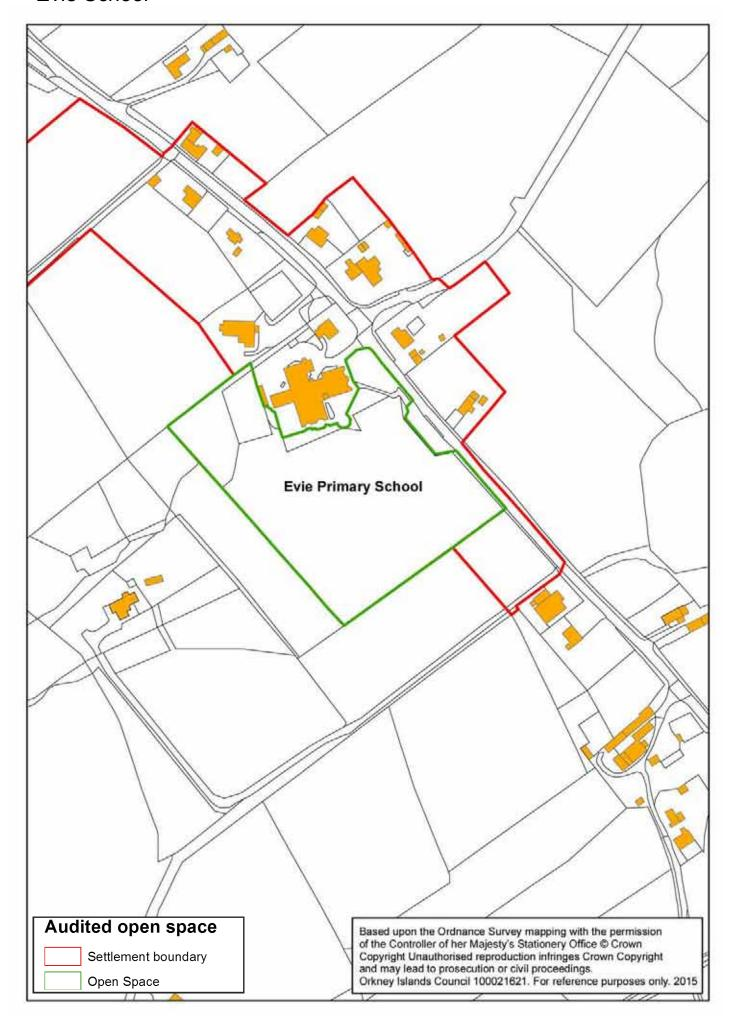
Accessible and well	Score	Comment	Potential Action
connected			
Well located, close to community	1	As outside settlement. Bus stop criteria not realistic on isle context.	None required.
Disabled access	3	Level access and ramps provided. Grass may be difficult when wet. Dedicated parking space.	None required.
Quality Paths, fit for purpose	N/A	Not relevant.	None required.
Accessible entrances in the right places	4	Dropped kerbs provide level access.	None required.
Connected to path network/ core path	N/A	Not relevant.	None required.
Good signage	4	School, play area plus informative displays at entry in good condition. No dogs allowed sign faded at double gate into grass area but still readable.	None required.
	_		
Attractive and Appealing	Score	Comment	Potential Action
Attractive with positive image	4	Aided by context. No litter.	None required.
Quality materials used	3	Fencing for planting and various play areas to a good standard.	None required.
Quality furniture Bins Cycle stands Seating	3	Most elements to a good standard but picnic bench and broken panel of cycle shelter a concern.	Re-stain picnic bench and replace panel on cycle shelter.
Quality equipment	3	Matting and equipment to a good standard except for rusted tunnel and stained climbing panels.	Re-paint panels.
Provide built facilities in clean, safe and usable condition	N/A	Not relevant.	None required.

Contains attractive plants and landscape elements	3	Tree planting and colour provided by plants in flower pots bode well along with semi-natural areas.	None required.
Well maintained (natural features)	3	Some weeds but overall to a good standard.	None required.
Bio diverse supporting ecological networks	Score	Comment	Potential Action
Contribute positively to biodiversity (habitats and species)	3	Combination of semi- natural areas and plant boxes are good.	None required.
Contribute positively to landscape setting	4	Good combination of natural, amenity and recreation.	None required.
Connect with wider green networks	3	Grass verges along road.	None required.
	_	_	
Promote activity, health and well being	Score	Comment	Potential Action
Provide diverse play, sport and recreational facilities	3	Focused towards younger age groups as expected of a school but good range offered.	None required.
Provide places for social interaction	3	During school time is ideal.	None required.
Contains high quality appropriate and carefully sited facilities to meet user needs	N/A	Not relevant.	None required.
Community benefits	Score	Comment	Potential Action
Safe and welcoming	3	Mound for slide may obscure but overlooked by housing.	None required.
Appropriate lighting levels	N/A	Not relevant.	None required.
Provide good routes to wider community facilities	1	Due to location out with settlement and lack of public transport. Unrealistic to resolve.	None required.
Sense of local identity and place	3	Views of harbour aid this.	None required.
Opportunities for community involvement in management	2	Could be enhanced to improve ownership as a community space.	Check feasibility of this.

Additional Comments:

A good example of a space which combines biodiversity, amenity and recreational elements in a complimentary fashion. Attending to broken cycle shelter panel, rusted panel on tunnel and disused picnic bench are only key issues.

Evie School



Evie School	[c										
Reference	Name of Site	Management	PAN65 Typology	Sub Category	Scc	ore crite	Score criteria breakdown %	kdown	%	Overall Overall	Overall
					AWC	AWC AA	BD	PA	CB	score	score %
ES01	Evie Primary	Council	6.2 Private	6.22 Schools	46	42	20	7.5	99	42/84	20
	School		gardens or								
			grounds								
			6.4 Playspace for	ı							
			Children &								
			Teenagers								
			6.5 Sports Areas	6.51 Playing Field							
				6.55 Other Sports							

Score criteria key:

AWC - Accessible and well connected; AA- Attractive and appealing; BD- Bio diverse supporting ecological networks; PA- Promote activity, health and wellbeing; and CB- Community benefits.

162

Site Description

Open Space: Evie Primary S	School	Surve	yed by: Charlotte Slater
Ownership: Public	Managed by: Council		Area: Evie School

Type of open space:

6.1 Public Parks and Gardens		6.6 Green Corridors	
6.2 Private Gardens or Grounds	Х	6.7 Natural/Semi-Natural Greenspace	
6.3 Amenity Greenspace		6.8 Other Functional Greenspace	
6.4 Playspace for Children and Teenagers	Х	6.9 Civic Space	
6.5 Sports Areas	Х	6.10 Other Open Space	

Description:

Grounds around the primary school including a play park, football pitch, netball court and wildlife garden.



Boundary Features Wall Fence Planting Landscape feature	Wire fencing.
Surfacing Hard Soft	Grass, tarmac and safety matting.
Landscaping/natural features Planting / vegetation / habitat Geology Water body	Mature trees and young trees, wildlife habitat.

Other built features Club House Maintenance shed Play Equipment	Play equipment and greenhouse
Facilities	Football pitch, netball court, seating and bins.
	Kissing gates.
Open AccessGates (type)Stiles	
Paths	Tarmac/ desire lines.
Gravel	
 Sealed 	
 Informal / desire lines 	
	Next to space.
 Within the open spaces 	
 In close proximity 	
None	
Signage	Regulatory, information on wildlife garden
• Welcome	
 Regulatory 	
 Informative / interpretation 	

Recreation Sports/Games Walking/Jogging/Running Art	Football, netball, games.
Education Sports/Games Wildlife/Plants Play formal / informal Social	Sports/ games, wildlife and plants, informal/ formal play, social.
Events Local Agricultural Shows Music Events Tournaments / leagues	n/a

Visual Amenity Views within the site Views out of the site Open space provides a beneficial setting	Views out to surrounding countryside.
Biodiversity Planted areas Natural areas	Planted area.
Cultural/HistoricalWithin the siteView out of the siteOpen space provides a beneficial setting	n/a

Usage: User Group:			X	Comments
Children			X	Mainly children and families.
Teenager/ Young Adult				
Adults				-
Families			Χ	<u></u>
Elderly				
When space is used:	X	Comments		<u> </u>
Morning	X	Used mainly	in the	morning and afternoon, during break times.
Afternoon	X	-		
Evening		_		
Seasonal Use:	X	Comments		
Spring	X	Used all year	roun	d.
Summer	X			
Autumn	X			
Winter	X	_		

4- Excellent	3. Good condition	2. Fair condition,	1. Poor condition,	0. Not fit for
condition, no	no immediate	minor maintenance	immediate	purpose/unsafe,
improvement	improvements.	required. See	maintenance	major action
necessary. Review	Review in 5yrs time.	actions.	required. See	required before use.
in 10yrs time.			actions.	See actions
				immediately.

Accessible and well	Score	Comment	Potential Action
connected			
Well located, close to community	3	Located close to community	None required.
Disabled access	1	Limited access.	None required.
Quality Paths, fit for purpose	0	Mainly desire lines.	Possibility to put in proper paths.
Accessible entrances in the right places	2	Entry points satisfactory.	Some minor maintenance.
Connected to path network/ core path	2	Some paths within site, no safety issue with road crossing.	
Good signage	3	Some information available.	Wildlife garden needs replacing.
Attractive and Appealing	Score	Comment	Potential Action
Attractive with positive image	3	Limited noise located away from roads. Very little evidence of litter or vandalism.	None required.
Quality materials used	2	Suitable materials.	
Quality furniture Bins Cycle stands Seating	1	Some seating in average condition, some broken.	Replace/ fix broken furniture.
Quality equipment	1	some equipment very tired.	Needs replaced/ maintenance.
Provide built facilities in clean, safe and usable condition	n/a	Not relevant	None required.
Contains attractive plants and landscape elements	2	Some variety of planting and landscape elements but could be improved.	Plant up the wildlife garden, raised beds, planters and greenhouse.
Well maintained (natural features)	1	Majority of planted trees being smothered by grass, planters and raised beds also over grown.	Major maintenance needed.

Bio diverse supporting ecological networks	Score	Comment	Potential Action
Contribute positively to biodiversity (habitats and species)	1	Semi-natural area in need of maintenance.	Remove long grass, plant more variety.
Contribute positively to landscape setting	2	Adequate relationship	Maintenance would create a better relationship.
Connect with wider green networks	3	Integrated well.	None required.
Promote activity, health and well being	Score	Comment	Potential Action
Provide diverse play, sport and recreational facilities	3	Good balance of activities for various user groups.	None required.
Provide places for social interaction	3	Good opportunity for social interaction.	None required.
Contains high quality appropriate and carefully sited facilities to meet user needs	n/a	Not relevant.	None required.
Community benefits	Score	Comment	Potential Action
Safe and welcoming	4	No areas of poor visibility or entrapment points.	None required.
Appropriate lighting levels	n/a	None required.	None required.
Provide good routes to wider community facilities	2	Not connected to designated routes but quiet roads.	None required.
Sense of local identity and place	3	Good sense of local identity and place on site and through views to the surrounding area.	None required.
Opportunities for community involvement in management	0	No community involvement.	Community involvement could bring down maintenance costs.

Additional Comments:

It's a real shame that the tree planting and wildlife garden have been left to be over grown by grass. Some small changes could really make a huge difference.

Evie Village



Evie Village	O)										
Reference	Name of Site	Management	Management PAN65 Typology	Sub Category	Scc	Score criteria breakdown %	ria brea	kdown	%	Overall Overall	Overall
					AWC	AWC AA BD PA	ВD	РА	CB	Score	score %
EV01	Evie Churchyard Community	Community	6.8 Other	6.82 Churchyard	69	44	44 75	63	20	70 46/72	64
		Council	Functional								
			Greenspace								
EV02	Evie Graveyard	Community	6.8 Other	6.83 Cemetery	20	65 63	63	20	75	75 43/64	29
		Council	Functional								
			Greenspace								

Score criteria key:

AWC - Accessible and well connected; AA- Attractive and appealing; BD- Bio diverse supporting ecological networks; PA- Promote activity, health and wellbeing; and CB- Community benefits.

Site Description

Open Space: Evie Churchya	nrd	Surve	yed by: Charlotte Slater
•	Managed by: Commur Council	nity	Area: Evie Village

Type of open space:

6.1 Public Parks and Gardens	6.6 Green Corridors	
6.2 Private Gardens or Grounds	6.7 Natural/Semi-Natural Greenspace	
6.3 Amenity Greenspace	6.8 Other Functional Greenspace	Х
6.4 Playspace for Children and Teenagers	6.9 Civic Space	
6.5 Sports Areas	6.10 Other Open Space	

Description:Area surrounding the Evie Church

J	DVE CHARCH
Boundary Features	Dry stone dyke, wire fence
WallFence	
Planting	
Landscape feature	
Surfacing	Grass, gravel, tarmac
• Hard	-
• Soft	
Landscaping/natural	Some shrubs planted at the bottom of the space and a
features	small area of planting at the front of the church.
• Planting / vegetation / habitat	
Geology Weter body	
Water body	

Other built features Club House Maintenance shed Play Equipment	Church
Facilities Sports grounds Toilets/ Changing room Slipway Furniture Bins / Dog waste disposal	n/a
Access/entrances Open Access Gates (type) Stiles	Open access.
PathsGravelSealedInformal / desire lines	n/a
Car ParkingWithin the open spacesIn close proximityNone	Parking within space
Signage Welcome Regulatory Informative / interpretation	Informative sign

opon opass i anstrom	
Recreation Sports/Games Walking/Jogging/Running Art	n/a
Education Sports/Games Wildlife/Plants Play formal / informal Social	n/a
Events Local Agricultural Shows Music Events Tournaments / leagues	Religious events and services.

Visual Amenity Views within the site Views out of the site Open space provides a beneficial setting	Beautiful view out across to Rousay.
Biodiversity Planted areas Natural areas	Shrub planting.
Cultural/HistoricalWithin the siteView out of the siteOpen space provides a beneficial setting	Church

Usage: User Group:			X	Comments
Children				Used for religious services.
Teenager/ Young Adult				-
Adults			Χ	-
Families				-
Elderly			X	-
When space is used:	X	Comments		
Morning	Х	Mainly Sunday services		
Afternoon	X			
Evening		-		
Seasonal Use:	X	Comments		
Spring	X	All year round		
Summer	X			
Autumn	X	_		
Winter	X			

4- Excellent	3. Good condition	2. Fair condition,	1. Poor condition,	0. Not fit for
condition, no	no immediate	minor maintenance	immediate	purpose/unsafe,
improvement	improvements.	required. See	maintenance	major action
necessary. Review	Review in 5yrs time.	actions.	required. See	required before use.
in 10yrs time.			actions.	See actions
-				immediately.

Accessible and well	Score	Comment	Potential Action
connected			
Well located, close to community	3	On the edge of the village.	None required.
Disabled access	3	Good disabled access.	None required.
Quality Paths, fit for purpose	n/a	Not relevant.	None required.
Accessible entrances in the right places	n/a	Open access.	None required.
Connected to path network/ core path	2	Path to the site.	None required.
Good signage	3	Some information available	None required.
Attractive and Appealing	Score	Comment	Potential Action
Attractive with positive image	3	Limited noise but next to a quiet road. Very limited evidence of litter/ vandalism.	None required.
Quality materials used	n/a	Not relevant.	None required.
Quality furniture Bins Cycle stands Seating	0	Some seating could be beneficial.	Include seating in space.
Quality equipment	n/a	Not appropriate.	None required.
Provide built facilities in clean, safe and usable condition	n/a	Not relevant.	None required.
Contains attractive plants and landscape elements	2	Some variety of planting that contributes to quality but could be improved.	Nice planting at the front of the church, could plant more in the rest of the space.
Well maintained (natural features)	2	Planting maintained to a good standard, very few weeds. Grass cut well some weeds.	None required currently.

Bio diverse supporting ecological networks	Score	Comment	Potential Action
Contribute positively to biodiversity (habitats and species)	3	Mainly for formal amenity in good condition.	Continue to develop planting in space.
Contribute positively to landscape setting	2	Adequate relationship.	None required.
Connect with wider green networks	4	Integrated very well.	None required.
Promote activity, health and well being	Score	Comment	Potential Action
Provide diverse play, sport and recreational facilities	n/a	Not relevant	None required.
Provide places for social interaction	2	Some social interaction.	None required.
Contains high quality appropriate and carefully sited facilities to meet user needs	3	Good facilities sited appropriately for most users.	None required.
O a manage it is been a fit a	Caara	Comment	Potential Action
Community benefits	Score	Comment	Potential Action
Safe and welcoming	4	No areas of poor visibility or entrapment points.	None required.
Appropriate lighting levels	2	Lighting over car park	None required.
Provide good routes to wider community facilities	3	Good connection to designated routes.	None required.
Sense of local identity and place	3	Good sense of local identity and place on site and through views to surrounding area.	None required.
Opportunities for community involvement in management	2	Some community involvement.	None required currently.

The bulbs next to the entrance to the church give the space a nice pop of colour. Some more planting and a seating area could really enhance the space.

Open Space Survey Form

Site Description

Open Space: Evie Graveyard			Surveyed by: Charlotte Slater		
Ownership: Public Managed by: Commur Council			Area: Evie Village		

Type of open space:

6.1 Public Parks and Gardens	6.6 Green Corridors	
6.2 Private Gardens or Grounds	6.7 Natural/Semi-Natural Greenspace	
6.3 Amenity Greenspace	6.8 Other Functional Greenspace	Х
6.4 Playspace for Children and Teenagers	6.9 Civic Space	
6.5 Sports Areas	6.10 Other Open Space	

Description:Graveyard along from the Evie Church.



Boundary Features	Stone wall.
• Wall	
Fence	
 Planting 	
 Landscape feature 	
Surfacing	Grass and gravel
Hard	
• Soft	
Landscaping/natural	Grass
features	
 Planting / vegetation / habitat 	
Geology	
Water body	

Other built features Club House Maintenance shed Play Equipment	n/a
Facilities Sports grounds Toilets/ Changing room Slipway Furniture Bins / Dog waste disposal	Benches
Access/entrances Open Access Gates (type) Stiles	Metal gate
PathsGravelSealedInformal / desire lines	Gravel
Car ParkingWithin the open spacesIn close proximityNone	Small space for parking, more situated infront of the church.
Signage Welcome Regulatory Informative / interpretation	n/a

Open Space Function:

opon opaco i anotion.	
Recreation Sports/Games Walking/Jogging/Running Art	n/a
Education Sports/Games Wildlife/Plants Play formal / informal Social	n/a
Events Local Agricultural Shows Music Events Tournaments / leagues	n/a

Visual Amenity Views within the site Views out of the site Open space provides a beneficial setting	Good views out to Rousay.
BiodiversityPlanted areasNatural areas	Only grass
Cultural/HistoricalWithin the siteView out of the siteOpen space provides a beneficial setting	n/a

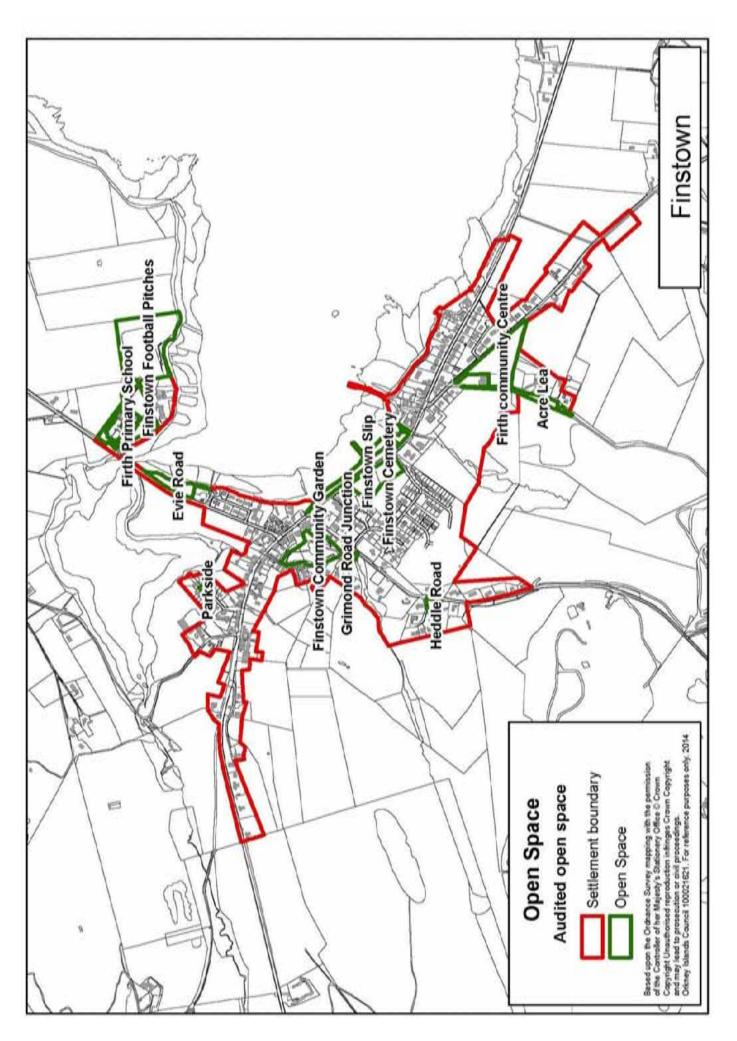
Usage: User Group:			Comments
		Χ	
		Χ	
X	Comments		1
Х			
X			
X			
X	Comments		
X			
X			
X			
	X X X X X	X X X X Comments X X	X Comments X X X X X X X X X X X X

4- Excellent	3. Good condition	2. Fair condition,	1. Poor condition,	0. Not fit for
condition, no	no immediate	minor maintenance	immediate	purpose/unsafe,
improvement	improvements.	required. See	maintenance	major action
necessary. Review	Review in 5yrs time.	actions.	required. See	required before use.
in 10yrs time.			actions.	See actions
-				immediately.

Accessible and well	Score	Comment	Potential Action
connected			
Well located, close to community	3	On the edge of the village.	None required.
Disabled access	2	Some disabled access.	Path from church to the graveyard.
Quality Paths, fit for purpose	3	Paths generally good.	None required.
Accessible entrances in the right places	4	Well placed and accessible. In good condition.	None required.
Connected to path network/ core path	2	Paths within site but none to the site.	Large verge could accommodate a footpath from the church.
Good signage	n/a	No information required.	None required.
Attractive and Appealing	Score	Comment	Potential Action
Attractive with positive image	3	Limited noise but quiet road. Very limited evidence of litter/ vandalism.	None required.
Quality materials used	3	Good quality materials used.	None required.
Quality furniture Bins Cycle stands Seating	3	Seating in average condition.	None required.
Quality equipment	n/a	Not appropriate	None required.
Provide built facilities in clean, safe and usable condition		Not relevant.	None required.
Contains attractive plants and landscape elements	0	Only grass.	Some shrubs along front wall could be quite nice.
Well maintained (natural features)	4	Grass cleanly cut.	None required.
Bio diverse supporting ecological networks	Score	Comment	Potential Action

Contribute positively to biodiversity (habitats and species)	n/a	Not relevant.	None required.
Contribute positively to landscape setting	2	Adequate relationship.	None required.
Connect with wider green networks	3	Integrated well into wider green network.	None required.
Promote activity, health and well being	Score	Comment	Potential Action
Provide diverse play, sport and recreational facilities	n/a	Not relevant.	None required.
Provide places for social interaction	2	Some social interaction.	None required.
Contains high quality appropriate and carefully sited facilities to meet user needs	n/a	Not relevant.	None required.
Community benefits	Score	Comment	Potential Action
Community benefits Safe and welcoming	Score 4	Comment No areas of poor visibility or entrapment points.	Potential Action None required.
		No areas of poor visibility	
Safe and welcoming	4	No areas of poor visibility or entrapment points.	None required.
Safe and welcoming Appropriate lighting levels Provide good routes to wider	4 n/a	No areas of poor visibility or entrapment points. None required. Not connected to designated routes but	None required. None required.

Some planting along edge of site could be nice.	



Finstown										To	Total Area: 6.79 ha	.79 ha
Reference	Name of Site	Management	PAN65 Typology	Sub Category	Sci	ore crite	ria brea	Score criteria breakdown %	%	Overall	Overall	Area
					AWC	AA	BD	ЬА	CB	score	score %	(na)
F101	Acre Lea	Not currently	6.7 Natural/	6.72 Open Semi-	100	58	20	75	20	31/52	09	0.25
		managed?	Semi- natural	natural								
			Greenspace									
F102	Evie Road	Not currently	6.7 Natural/	6.72 Open Semi-	75	∞	25	20	63	22/52	42	0.31
		managed	Semi- natural	natural								
			Greenspace									
F103	Finstown	Private	6.8 Other	6.83 Cemetery	75	99	20	20	69	43/68	63	0.67
	Cemetery		Functional									
			Greenspace									
F104	Finstown	Firth and	6.1 Public Parks	1	71	85	83	100	85	08/59	83	0.70
	Community	Stenness	and Gardens									
	Garden	Community										
		Council										
F105	Firth Community	Firth	6.7 Natural/Semi-	6.72 Open Semi-	95	83	83	75	88	48/56	98	1.12
	Centre	Community	natural	natural								
		Association	Greenspace									
F106	Finstown	Council	6.5 Sports Area	6.51 Playing field	20	28	100	28	63	53/80	99	2.11
	Football Pitches		6.7 Natural/	6.71 Woodland								
			Semi- natural									
			Greenspace									
F107	Finstown Slip	Council	6.8 Other	6.84 Other	88	29	42	75	22	55/84	65	09.0
			Functional	functional								
			Greenspace	greenspace								

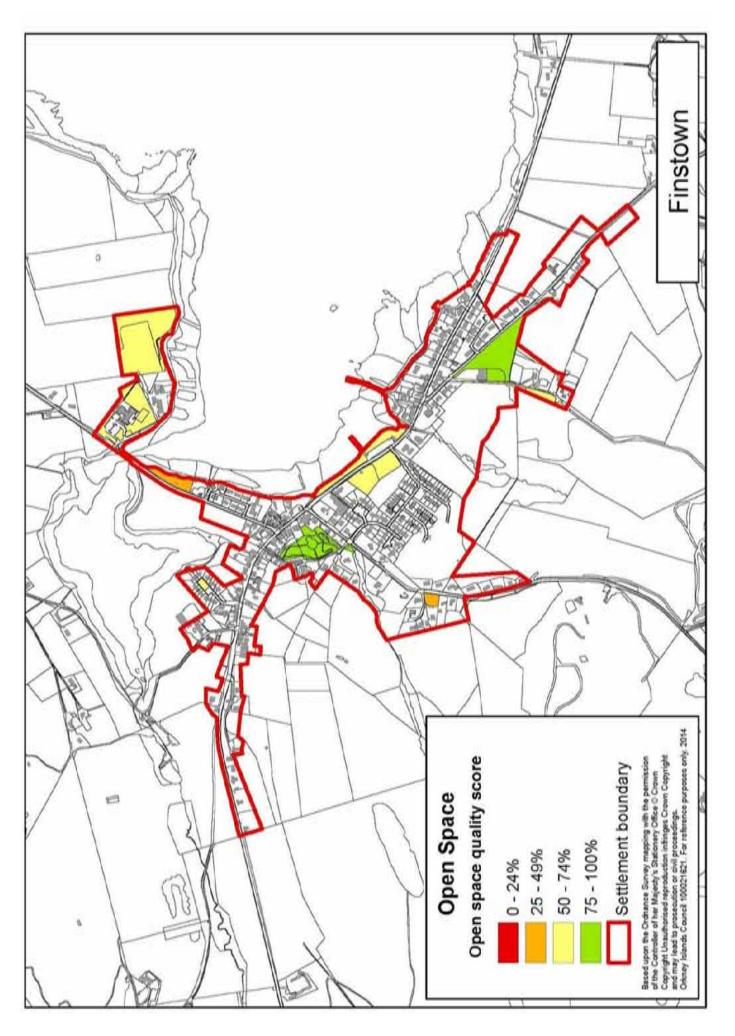
AWC - Accessible and well connected; **AA**- Attractive and appealing; **BD**- Bio diverse supporting ecological networks; **PA**- Promote activity, health and wellbeing; and **CB**- Community benefits. Score criteria key:

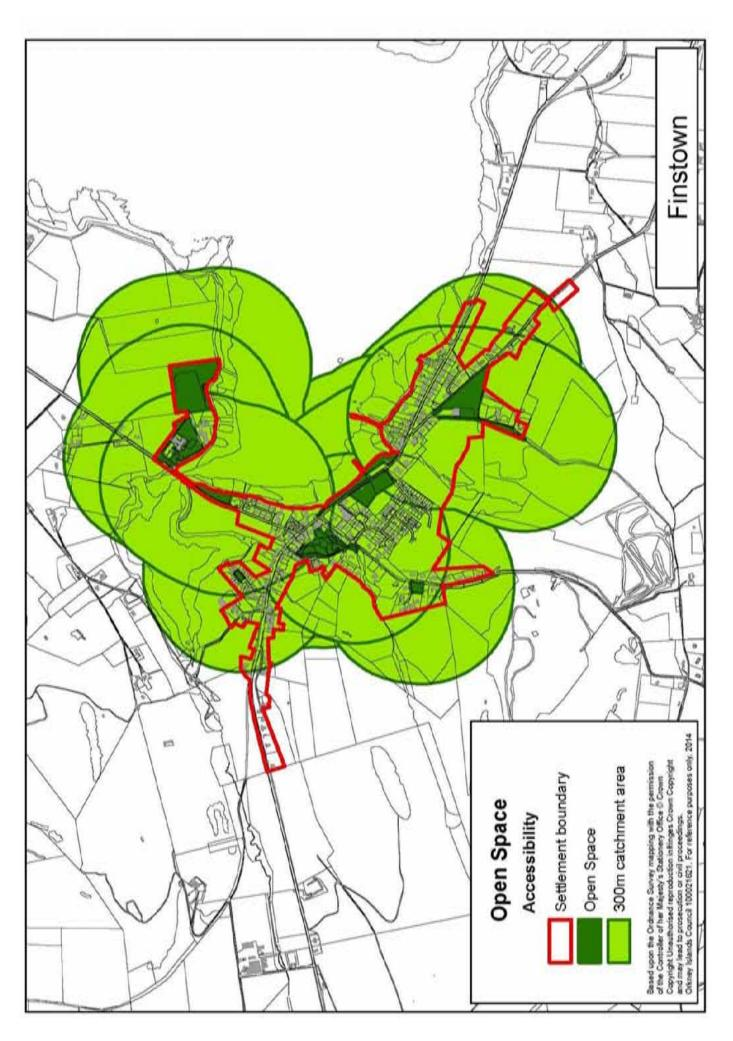
181

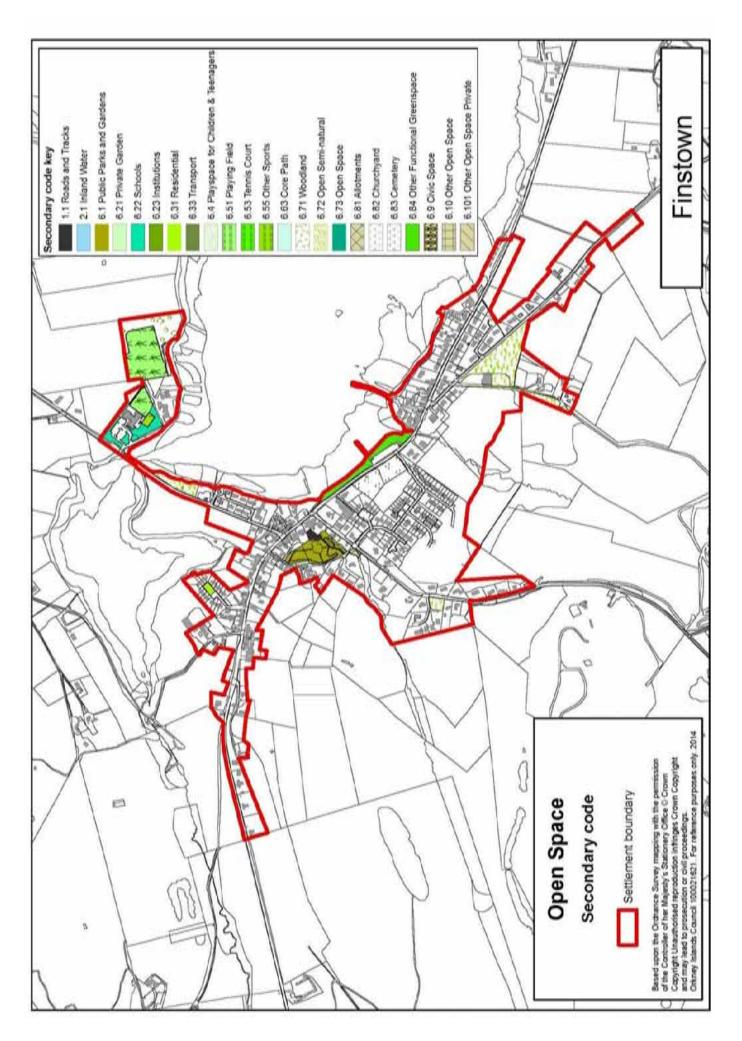
Name of Site	Management	PAN65 Typology	Sub Category	Sco	Score criteria breakdown %	ria brea	kdown	%	Overall	Overall Overall	
				AWC	AA	BD	PA	CB	Score	Score %	(ha)
Council		6.2 Private	6.22 Schools	29	75	42	75	99	60/92	65	0.85
		Gardens or									
		Grounds									
		6.4 Playspace for	ı								
		Children &									
		Teenagers									
		6.5 Sports Area	6.51 Playing Field								
			6.55 Other Sports								
Firth and		6.10 Other Open	6.101 Other Open	75	92	95	20	75	53/64	83	0.04
Stenness		Space	Space Private								
Community	>										
Council											
Not currently	ıtly	6.7 Natural/Semi-	6.72 Open Semi-	75	17	8	0	44	16/56	53	0.11
managed		natural	natural								
		Greenspace									
Council		6.3 Amenity	6.31 Residential	75	45	25	20	20	38/26	20	0.05
		Greenspace									

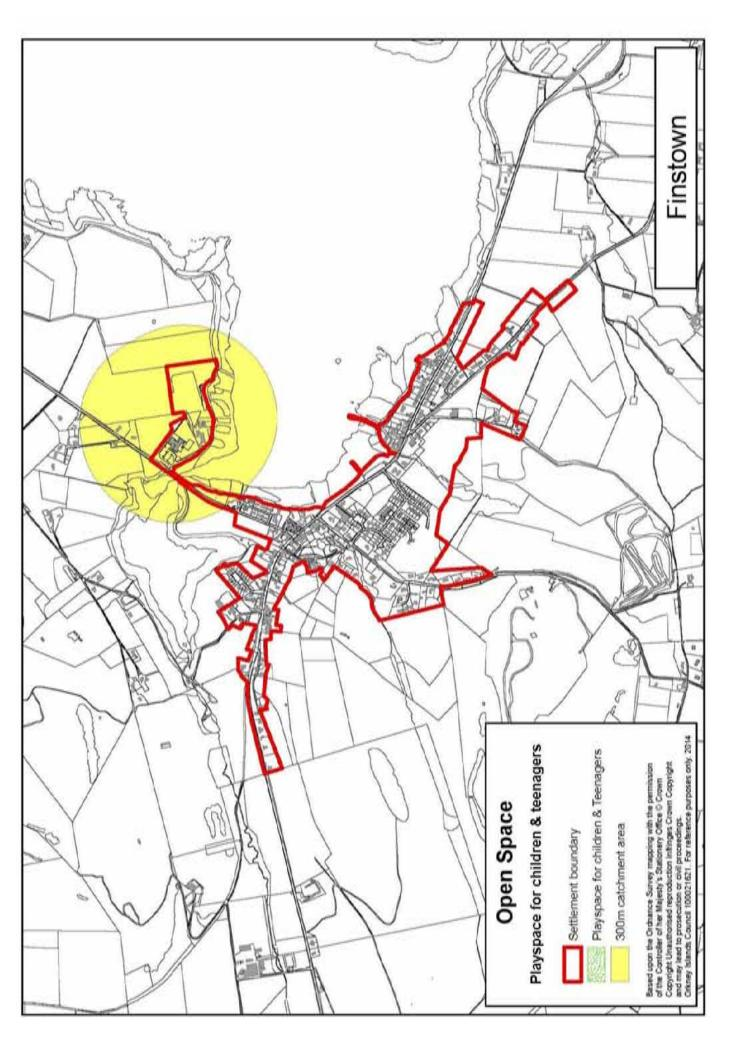
Score criteria key:

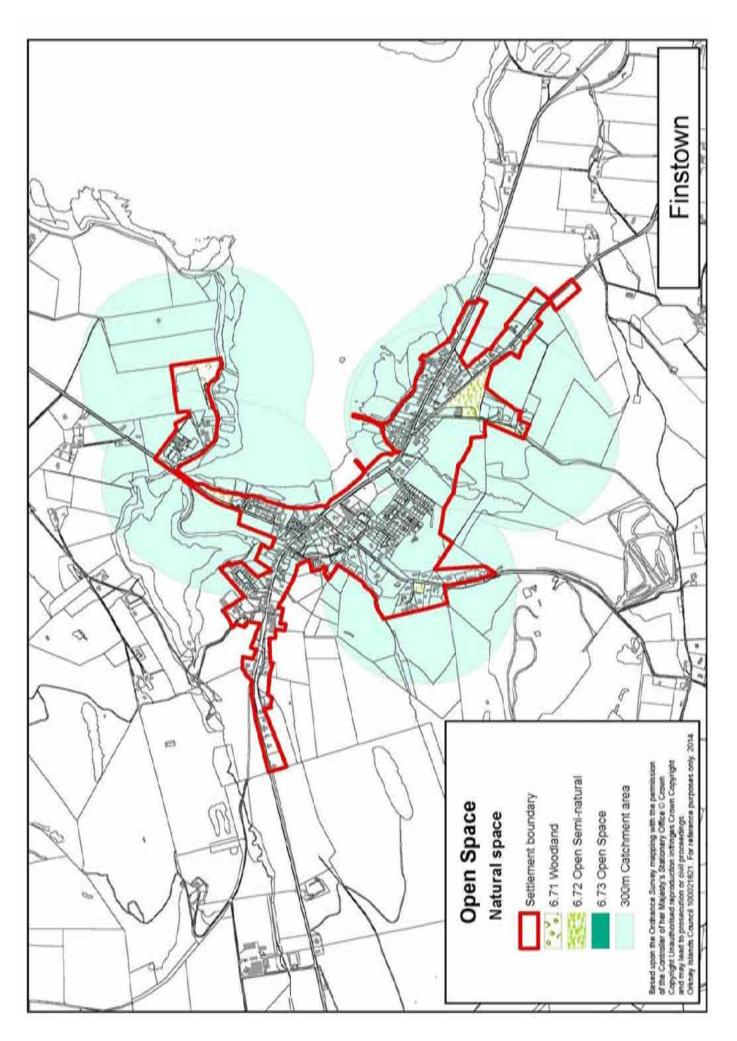
AWC - Accessible and well connected; AA- Attractive and appealing; BD- Bio diverse supporting ecological networks; PA- Promote activity, health and wellbeing; and CB- Community benefits.

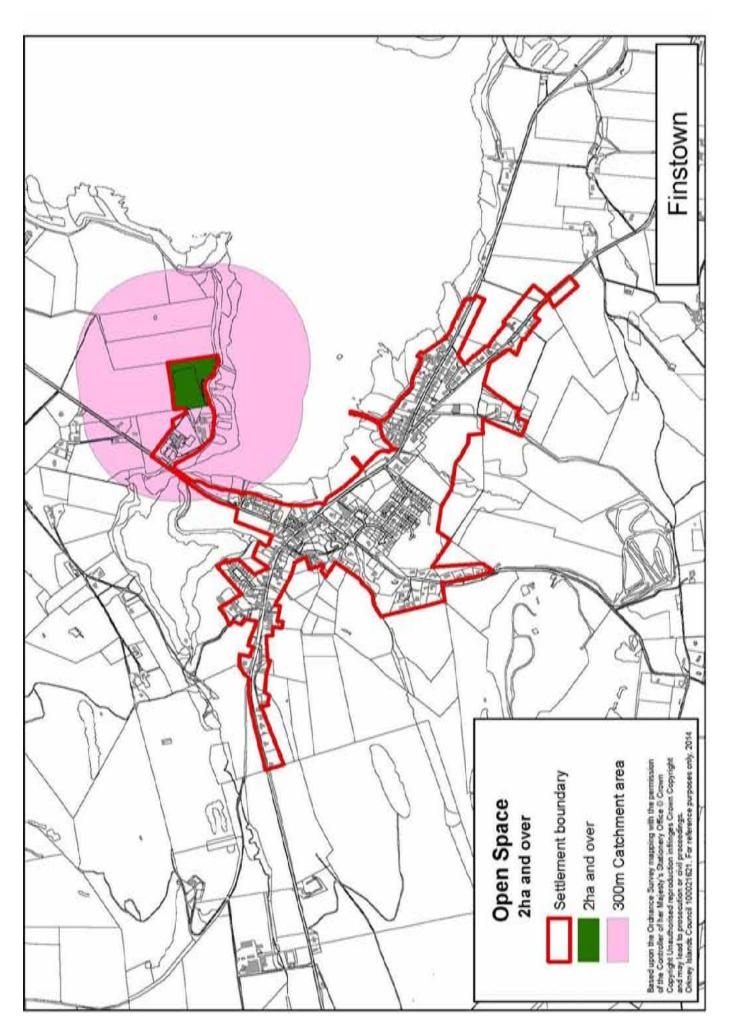












Open Space Survey Form

Site Description

Open Space: Acre Lea		Surve	yed by: Charlotte Slater
Ownership: Public?	Managed by: Not curre managed?	ently	Area: Finstown

Type of open space:

6.1 Public Parks and Gardens	6.6 Green Corridors	
6.2 Private Gardens or Grounds	6.7 Natural/Semi-Natural Greenspace	Х
6.3 Amenity Greenspace	6.8 Other Functional Greenspace	
6.4 Playspace for Children and Teenagers	6.9 Civic Space	
6.5 Sports Areas	6.10 Other Open Space	

Description:Area of rough grass and some trees.



 Wall Fence Planting	Wire fence.
Landscape feature	
Surfacing • Hard • Soft	Rough grass
Landscaping/natural	Some willows.
features	
Planting / vegetation / habitat	
 Geology 	
 Water body 	

Other built features Club House Maintenance shed Play Equipment	n/a
Facilities	n/a
Access/entrances Open Access Gates (type) Stiles	Open access
PathsGravelSealedInformal / desire lines	No paths
	Some car parking
Signage Welcome Regulatory Informative / interpretation	No signage.

Open Space Function:

opon opaco i anotioni	
Recreation Sports/Games Walking/Jogging/Running Art	Walking/jogging/running, dog walking, horse riding along road.
Education Sports/Games Wildlife/Plants Play formal / informal Social	n/a
EventsLocal Agricultural ShowsMusic EventsTournaments / leagues	n/a

Visual Amenity Views within the site Views out of the site Open space provides a beneficial setting	Views down over Finstown, over Rendall, Evie, and to some of the isles.
Biodiversity Planted areas Natural areas	Some willows and roses?
Cultural/HistoricalWithin the siteView out of the siteOpen space provides a beneficial setting	?

Usage:

Usage:				
User Group:			X	Comments
Children			Χ	Road alongside space used by various
Teenager/ Young Adult			Χ	user groups.
Adults			Χ]
Families			Χ	-
Elderly			Χ	-
When space is used:	X	Comments		
Morning	Х	Road alongs	side sp	ace used by various user groups.
Afternoon	X			
Evening	X	_		
Seasonal Use:	X	Comments		
Spring	Х	Road alongs	side sp	ace used by various user groups.
Summer	X	_		
Autumn	X			
Winter	X	_		

4- Excellent	3. Good condition	2. Fair condition,	1. Poor condition,	0. Not fit for
condition, no	no immediate	minor maintenance	immediate	purpose/unsafe,
improvement	improvements.	required. See	maintenance	major action
necessary. Review	Review in 5yrs time.	actions.	required. See	required before use.
in 10yrs time.			actions.	See actions
-				immediately.

Accessible and well connected	Score	Comment	Potential Action
Well located, close to community	4	Next to a cluster of houses.	None required
Disabled access	n/a	Area is really just a large verge.	None required
Quality Paths, fit for purpose	n/a	No paths, quiet road.	None required
Accessible entrances in the right places	n/a	Open access.	None required
Connected to path network/ core path	n/a	No paths but quiet roads.	None required
Good signage	n/a	None required.	None required
Attractive and Appealing	Score	Comment	Potential Action
Attractive with positive image	2	Some noise intrusion from quarry/ scrambling but doesn't deter users. Very little evidence of vandalism/ litter.	None required
Quality materials used	n/a	Rough grass and some trees.	None required
Quality furniture Bins Cycle stands Seating	n/a	None required.	None required
Quality equipment	n/a	none required.	None required
Provide built facilities in clean, safe and usable condition		None required.	None required
Contains attractive plants and landscape elements	3	Numerous appropriate planting to a good standard, full grass cover throughout.	
Well maintained (natural features)	2	Planting adequately maintained, grass length quite long.	Changing the type of planting could reduce amount of maintenance needed.

Bio diverse supporting ecological networks	Score	Comment	Potential Action
Contribute positively to biodiversity (habitats and species)	1	Mainly managed for informal amenity.	More planting could enhance biodiversity.
Contribute positively to landscape setting	2	Adequate relationship.	More planting could balance amenity and natural elements better.
Connect with wider green networks	3	Integrated well.	None required.
Promote activity, health and well being	Score	Comment	Potential Action
Provide diverse play, sport and recreational facilities	3	Good balance of activities.	None required
Provide places for social interaction	3	Good opportunity for social interaction.	None required
Contains high quality appropriate and carefully sited facilities to meet user needs	n/a	None required.	None required
Community benefits	Score	Comment	Potential Action
Safe and welcoming	4	No areas of poor visibility or entrapment points.	None required
Appropriate lighting levels	n/a	No lighting as could cause unwanted light pollution.	None required
Provide good routes to wider community facilities	2	Not connected to paths but quiet roads.	None required
Sense of local identity and place	2	Small sense of local identity through views to surrounding areas.	More planting could give better sense of place.
Opportunities for community involvement in management	0	No community involvement?	Community involvement could reduce maintenance costs.

A linear site which could be planted up with more shrubs and ground cover plants to create a nice habitat.

Open Space Survey Form

Site Description

Open Space: Evie Road			Surveyed by: Charlotte Slater		
•	Managed by: not curre managed.	ently	Area: Finstown		

Type of open space:

6.1 Public Parks and Gardens	6.6 Green Corridors	
6.2 Private Gardens or Grounds	6.7 Natural/Semi-Natural Greenspace	Х
6.3 Amenity Greenspace	6.8 Other Functional Greenspace	
6.4 Playspace for Children and Teenagers	6.9 Civic Space	
6.5 Sports Areas	6.10 Other Open Space	

Description:
Linear area of rough grass between the main road and the sea.



Boundary Features • Wall • Fence • Planting • Landscape feature	Open site.
Surfacing Hard	Rough grass
Soft	
Landscaping/natural	Rough grass
features	
 Planting / vegetation / habitat 	
 Geology 	
 Water body 	

Other built features Club House Maintenance shed Play Equipment	None
Facilities Sports grounds Toilets/ Changing room Slipway Furniture Bins / Dog waste disposal	None
Access/entrances Open Access Gates (type) Stiles	Open access
Paths Gravel Sealed Informal / desire lines	Informal/desire lines
Car ParkingWithin the open spacesIn close proximityNone	In close proximity
Signage Welcome Regulatory Informative / interpretation	None

Open Space Function:

Recreation Sports/Games Walking/Jogging/Running Art	Walking and running
Education Sports/Games Wildlife/Plants Play formal / informal Social	Informal play
Events Local Agricultural Shows Music Events Tournaments / leagues	None

Visual Amenity Views within the site Views out of the site Open space provides a beneficial setting	Views across the Firth bay, Finstown and the Ouse.
BiodiversityPlanted areasNatural areas	Rough grass will have some biodiversity value.
Cultural/HistoricalWithin the siteView out of the siteOpen space provides a beneficial setting	n/a

Usage:

Usage:				
User Group:			X	Comments
Children		Х	Main use by children going to and from primary school on foot/cycling	
Teenager/ Young Adult				
Adults				
Families				
Elderly				
When space is used:	X	Comments		
Morning	Х	Before primary school starts		
Afternoon	X	After primary school finishes		
Evening				
Seasonal Use:	X	Comments		
Spring	Х	Used during term time.		
Summer	X	-		
Autumn	X			
Winter	X			

4- Excellent	3. Good condition	2. Fair condition,	1. Poor condition,	0. Not fit for
condition, no	no immediate	minor maintenance	immediate	purpose/unsafe,
improvement	improvements.	required. See	maintenance	major action
necessary. Review	Review in 5yrs time.	actions.	required. See	required before use.
in 10yrs time.			actions.	See actions
				immediately.

Accessible and well connected	Score	Comment	Potential Action
Well located, close to community	3	Close to village centre	None required.
Disabled access	n/a	Disabled access not achievable on a site of this character.	None required.
Quality Paths, fit for purpose	n/a	No paths expected	None required.
Accessible entrances in the right places	n/a	Space is open	None required.
Connected to path network/ core path	3	Paths to site and informal paths through the site.	None required.
Good signage	n/a	No information needed.	None required.
Attractive and Appealing	Score	Comment	Potential Action
Attractive with positive image	1	Right next to a main road and no bins on site.	Provide a bin.
Quality materials used	n/a	Not relevant	None required.
Quality furniture Bins Cycle stands Seating	n/a	None required	None required.
Quality equipment	n/a	Inappropriate for site.	None required.
Provide built facilities in clean, safe and usable condition	n/a	Not relevant.	None required.
Contains attractive plants and landscape elements	0	Just an area of rough grass, not contributing anything to space.	Including some wildflowers to give space some colour could be interesting.
Well maintained (natural features)	0	No maintenance.	If site is planted up, maintenance should be considered.

Bio diverse supporting ecological networks	Score	Comment	Potential Action
Contribute positively to biodiversity (habitats and species)	0	Semi natural area in need of maintenance.	Enhance biodiversity with planting.
Contribute positively to landscape setting	0	Imbalance between uses, no visual amenity.	Increase variety of planting could increase natural and amenity elements.
Connect with wider green networks	3	Provides a link from the shoreline	None required.
Promote activity, health and well being	Score	Comment	Potential Action
Provide diverse play, sport and recreational facilities	n/a	Not relevant to this type of space	None required.
Provide places for social interaction	2	Children play along here	None required.
Contains high quality appropriate and carefully sited facilities to meet user needs	n/a	Not relevant	None required.
Community benefits	Score	Comment	Potential Action
Safe and welcoming	3	Can't see in parts because of the length of the grass	None required.
Appropriate lighting levels	2	Lighting along path that borders the site.	None required.
Provide good routes to wider community facilities	3	Used as a diversion by children from the main path.	None required.
Sense of local identity and place	2	Only identifiable due to the surrounding landscape.	Some planting could enhance space.
Opportunities for community involvement in management	n/a	Community engagement not relevant	None required currently.

Some planting could create a more visually appealing space but the profile of the site would prevent much development.

Open Space Survey Form

Site Description

Open Space: Finstown Cemetery		Surve	yed by: Alan Muir
Ownership: Private	Managed by: Private		Area: Finstown

Type of open space:

6.1 Public Parks and Gardens	6.6 Green Corridors	
6.2 Private Gardens or Grounds	6.7 Natural/Semi-Natural Greenspace	
6.3 Amenity Greenspace	6.8 Other Functional Greenspace	Х
6.4 Playspace for Children and Teenagers	6.9 Civic Space	
6.5 Sports Areas	6.10 Other Open Space	

Description:Cemetery grounds split over two plots.



Boundary Features • Wall • Fence • Planting • Landscape feature	Stone walls with some wrought iron railing detail for the war memorial entry point. Western plot composed of dry stone walls.
Surfacing • Hard • Soft	Mainly grass with tarmacked area in eastern plot and concrete base for war memorial.
Landscaping/natural features Planting / vegetation / habitat Geology Water body	Mainly grass, two trees with some flowering both naturally and placed at gravestones.

Other built features Club House Maintenance shed Play Equipment	Stone building presumably for maintenance storage.
Facilities	N/A
Sports groundsToilets/ Changing room	
• Slipway	
 Furniture 	
Bins / Dog waste disposal	
Access/entrances	Black wrought iron gate for western entry at war
 Open Access 	memorial. Three metal gates with push/pull clasp
Gates (type)	latches, one of which is for access into the western
Stiles	plot.
Paths	N/A
 Gravel 	
 Sealed 	
 Informal / desire lines 	
Car Parking	In close proximity at coast.
 Within the open spaces 	
 In close proximity 	
None	
Signage	No dogs allowed signs at each entry point except the
 Welcome 	war memorial.
 Regulatory 	
Informative /	
interpretation	

Open Space Function:

opon opaco i anonom	
Recreation	Walking
Education Sports/Games Wildlife/Plants Play formal / informal Social	N/A
EventsLocal Agricultural ShowsMusic EventsTournaments / leagues	N/A

 Visual Amenity Views within the site Views out of the site Open space provides a beneficial setting 	To wide open landscape and coast.
BiodiversityPlanted areasNatural areas	Some shrubs and natural flowering.
Cultural/HistoricalWithin the siteView out of the siteOpen space provides a beneficial setting	War memorial commemorating soldiers of First World War.

Usage:

Usage:				
User Group:			X	Comments
Children				
Teenager/ Young Adult			Χ	Not in use at time.
Adults			Χ	
Families			X	
Elderly			Χ	
When space is used:	Х	Comments		
Morning	Х	For funerals	S.	
Afternoon	X			
Evening				
Seasonal Use:	X	Comments		
Spring	X			
Summer	X			
Autumn	X			
Winter	X			

4- Excellent	3. Good condition	2. Fair condition,	1. Poor condition,	0. Not fit for
condition, no	no immediate	minor maintenance	immediate	purpose/unsafe,
improvement	improvements.	required. See	maintenance	major action
necessary. Review	Review in 5yrs time.	actions.	required. See	required before use.
in 10yrs time.			actions.	See actions
•				immediately.

Accessible and well	Score	Comment	Potential Action
connected			
Well located, close to community	4	Bus stop nearby.	None required.
Disabled access	2	spaces but numerous parking available. Limited access available especially into western plot via grass.	
Quality Paths, fit for purpose	N/A	Not relevant.	None required.
Accessible entrances in the right places	3	Latches not the easiest to unlock but entrances in good condition.	None required.
Connected to path network/ core path	3	Off the main road.	None required.
Good signage	3	War memorial, gravestones and no dogs allowed signage provided.	None required.
Attractive and Appealing	Score	Comment	Potential Action
Attractive with positive image	2	Minor litter and noise from passing cars. Dry stone wall damaged.	Repair dry stone wall.
Quality materials used	3	Stonework generally of good quality.	None required.
Quality furniture Bins Cycle stands Seating	N/A	Not relevant.	None required.
Quality equipment	N/A	Not relevant.	None required.
Provide built facilities in clean, safe and usable condition	N/A	Not relevant.	None required.
Contains attractive plants and landscape elements	1	Limited flowering which could be enhanced further.	Additional planting possible at rear boundary.
Well maintained (natural features)	3	Nature of site maintained satisfactorily.	None required.

Bio diverse supporting ecological networks	Score	Comment	Potential Action
Contribute positively to biodiversity (habitats and species)	2	Few plants within space.	Additional planting.
Contribute positively to landscape setting	1	Dependant on use for funerals.	Planting and seating improvements may increase usage.
Connect with wider green networks	3	Proximity to coastline and green linkages along the road.	None required.
Promote activity, health and well being	Score	Comment	Potential Action
Provide diverse play, sport and recreational facilities	N/A	Not relevant.	None required.
Provide places for social interaction	2	Dependant on functions being held.	Seating may encourage longer stays.
Contains high quality appropriate and carefully sited facilities to meet user needs	N/A	Not relevant.	None required.
Community benefits	Score	Comment	Potential Action
Safe and welcoming	2	Visibility issues created by standalone building and shrub area.	None required due to nature of site.
Appropriate lighting levels	2	Limited street lighting but could provide light within space to enhance.	Low level lighting.
Provide good routes to wider community facilities	4	Proximity to main road and bus stops.	None required.
Sense of local identity and place	3	Views and war memorial establish this.	None required.
Opportunities for community involvement in management	N/A	Not relevant.	None required.

As a cemetery is limited in terms of the functions it can provide and is difficult to encourage long stays due to the solemn nature of the space. Small scale additions of seating and some planting may alleviate this with repair of the damaged dry stone wall section being the main priority.

Open Space Survey Form

Site Description

Open Space: Finstown Community Garden		Surve	yed by: Charlotte Slater
Stenness Community	Managed by: Firth and Stenness Community Council	k	Area: Finstown

Type of open space:

6.1 Public Parks and Gardens	X	6.6 Green Corridors	
6.2 Private Gardens or Grounds		6.7 Natural/Semi-Natural Greenspace	
6.3 Amenity Greenspace		6.8 Other Functional Greenspace	
6.4 Playspace for Children and Teenagers		6.9 Civic Space	
6.5 Sports Areas		6.10 Other Open Space	

Description:A medium sized garden behind the parish church.



Boundary Features • Wall • Fence • Planting • Landscape feature	Stone walls, wire fencing and planting
Surfacing • Hard • Soft	Grass, flower beds and gravel paths
Landscaping/natural	Lots of planting, small burn running through part of the
features • Planting / vegetation / habitat	site, on a slope.
GeologyWater body	

Other built features Club House Maintenance shed Play Equipment	n/a
Facilities	Picnic tables and benches found throughout the site
Access/entrances Open Access Gates (type) Stiles	Two wooden gates into the site and open access for vehicles.
PathsGravelSealedInformal / desire lines	Gravel paths
Car ParkingWithin the open spacesIn close proximityNone	Car parking for the church and some parking in the site as well.
Signage Welcome Regulatory Informative / interpretation	A sign from the main road pointing to the access road, no dog fouling sign, plaques on some of the benches.

Open Space Function:

Recreation Sports/Games Walking/Jogging/Running Art	Lovely for a walk around looking at the plants.
Education Sports/Games Wildlife/Plants Play formal / informal Social	Opportunity for social interaction and education on plants.
EventsLocal Agricultural ShowsMusic EventsTournaments / leagues	n/a

Visual Amenity Views within the site Views out of the site Open space provides a beneficial setting	Lots of plants to view and burn running through site.
BiodiversityPlanted areasNatural areas	Lots of biodiversity with nectar rich plants and berries to provide a food source.
 Cultural/Historical Within the site View out of the site Open space provides a beneficial setting 	

Usage:

User Group:			X	Comments	
Children			Χ	Used by all user groups.	
Teenager/ Young Adult	Teenager/ Young Adult		Χ		
Adults			Χ		
Families			Χ		
Elderly	Elderly		Χ	1	
When space is used:	X	Comments			
Morning	Х	Used by all user groups at various points throughout the day.			
A 6:					
Afternoon	X				
Evening	X	_			
Seasonal Use:	X	Comments			
Spring	Х	Used by all user groups at various points throughout the year.			
Summer	X	_			
Autumn	X	_			
Winter	X	+			

4- Excellent	3. Good condition	2. Fair condition,	1. Poor condition,	0. Not fit for
condition, no	no immediate	minor maintenance	immediate	purpose/unsafe,
improvement	improvements.	required. See	maintenance	major action
necessary. Review	Review in 5yrs time.	actions.	required. See	required before use.
in 10yrs time.			actions.	See actions
-				immediately.

Accessible and well connected	Score	Comment	Potential Action
Well located, close to community	4	In the centre of the village with various access points	None required.
Disabled access	2	Gravel paths may cause problems for some users	Changing the material for easier access.
Quality Paths, fit for purpose	3	In good condition but gravel could cause problems for users/ get washed out after a few years.	None required.
Accessible entrances in the right places	3	Three points of access, clean and well maintained.	None required.
Connected to path network/ core path	3	Paths to and through the site, some road crossing but no safety issues.	None required.
Good signage	2	Sign from the main road for vehicle access point, not any for pedestrian access. Signs within the site.	Some informative signs inside the site and at the pedestrian access points would be an advantage.
Attractive and Appealing	Score	Comment	Potential Action
Attractive with positive image	3	Limited noise (quarry and main road) very little evidence of litter or vandalism.	None required.
Quality materials used	3	Good quality materials used and maintained to a good standard.	None required.
Quality furniture Bins Cycle stands Seating	3	Lots of seating in good condition but no cycle stands or bins.	Cycle stands would be an improvement but providing bins then adds more maintenance.
Quality equipment	n/a	Not appropriate for site.	None required.
Provide built facilities in clean, safe and usable condition	n/a	Not relevant to site.	None required.

Contains attractive plants and	4	Planting is varied and	None required.
landscape elements	-	appealing and	None required.
'		contributes to the overall	
		quality of the space.	
Well maintained (natural features)	4	Planting very well	None required.
		maintained no weeds	
		and grass cleanly cut.	
ecological networks	Score	Comment	Potential Action
Contribute positively to biodiversity	3	Doesn't have any wildlife	None required.
(habitats and species)		areas but planting still	
		very positive.	
Contribute positively to landscape	4	Very good balance	None required.
setting		between elements.	
Connect with wider green networks	3	Integrated well into wider	None required.
		green network.	·
Promote activity, health and	Score	Comment	Potential Action
well being			
Provide diverse play, sport and	n/a	Play and sports facilities	None required.
recreational facilities		not relevant.	
Provide places for social interaction	4	Plenty of opportunity for	None required.
romas places for estate interaction.	•	social interaction.	
Contains high quality appropriate	/-	Not relevant	None required
Contains high quality appropriate and carefully sited facilities to meet	n/a	Not relevant.	None required.
user needs			
addi fiddas			
Community benefits	Score	Comment	Potential Action
Safe and welcoming	4	No areas of poor visibility	None required.
		or entrapment points.	
Appropriate lighting levels	2	Lighting around the	None required.
44.14.20.30.30.30.30	_	church and in the car	
		park.	
Provide good routes to wider	3	Good connection to	None required.
community facilities		paths.	
Sense of local identity and place	4	Clear sense of local	None required.
		identity and place on	
		site.	
Opportunities for community	4	Active community	None required.
involvement in management		involvement.	

Really nice garden with a great variety of plants bringing colour to the space all year round.

Site Description

Open Space: Finstown Football Pitches			yed by: Charlotte Slater
Ownership: Public	Managed by: Council		Area: Finstown

Type of open space:

6.1 Public Parks and Gardens		6.6 Green Corridors	
6.2 Private Gardens or Grounds		6.7 Natural/Semi-Natural Greenspace	
6.3 Amenity Greenspace		6.8 Other Functional Greenspace	
6.4 Playspace for Children and Teenagers		6.9 Civic Space	
6.5 Sports Areas	Х	6.10 Other Open Space	

Description:

Large football pitch with wildlife planting and boarded walkway next to the shore.



Boundary Features • Wall • Fence • Planting • Landscape feature	Wire fence and stone wall.
Surfacing Hard Soft	Grass and planting with board walk
Landscaping/natural features Planting / vegetation / habitat Geology Water body	Wildlife planting.

Other built features Club House Maintenance shed Play Equipment	none
Facilities	Changing rooms, bins
Access/entrances Open Access Gates (type) Stiles	Vehicle access gate, kissing gate and stiles.
PathsGravelSealedInformal / desire lines	No paths around the pitch but a wooden board walk through the planting.
Car ParkingWithin the open spacesIn close proximityNone	Car parking just outside the site.
SignageWelcomeRegulatoryInformative / interpretation	No dog signs

opon opaco i anonom	
Recreation Sports/Games Walking/Jogging/Running Art	Used for sports/games
Education Sports/Games Wildlife/Plants Play formal / informal Social	Sports/games, wildlife and plants
EventsLocal Agricultural ShowsMusic EventsTournaments / leagues	Sports tournaments and Firth Gala weekend games.

Visual Amenity Views within the site Views out of the site Open space provides a beneficial setting	Views across the bay
Biodiversity Planted areas Natural areas	Wildlife planting
Cultural/HistoricalWithin the siteView out of the siteOpen space provides a beneficial setting	

Usage:

usage:		<u> </u>	 	
User Group:		X	Comments	
Children		X	Most user groups will use space at various points through the year either taking part or	
Teenager/ Young Adult	Teenager/ Young Adult		spectating: - football tournaments, gala	
Adults		Х	weekend, and sports day.	
Families		Х		
Elderly		Х	X	
When space is used:	X	Comments		
Morning		Used mainly afternoon and evening I would think.		
Afternoon	X	1		
Evening	X	1		
Seasonal Use:	X	Comments		
Spring		Mainly in the sur wetter seasons.	ımmer, pitch would get ruined if used during	
Summer	Х	1		
Autumn		1		
Winter		1		

4- Excellent	3. Good condition	2. Fair condition,	1. Poor condition,	0. Not fit for
condition, no	no immediate	minor maintenance	immediate	purpose/unsafe,
improvement	improvements.	required. See	maintenance	major action
necessary. Review	Review in 5yrs time.	actions.	required. See	required before use.
in 10yrs time.			actions.	See actions
-				immediately.

Accessible and well	Score	Comment	Potential Action
connected			
Well located, close to community	3	Within buffer zone.	None required.
Disabled access	2	Some disabled access, no designated disabled parking bays.	None required.
Quality Paths, fit for purpose	n/a	None required.	None required
Accessible entrances in the right places	3	Obvious, clean and well maintained.	None required
Connected to path network/ core path	n/a	No paths around site but quiet roads	None required
Good signage	2	No dog sign and council contact info.	Improve/ replace signage.
Attractive and Appealing	Score	Comment	Potential Action
Attractive with positive image	3	Limited noise but located away from roads, very little evidence of vandalism/ litter.	None required
Quality materials used	2	Suitable materials used but small maintenance issues.	Fix small maintenance issues.
Quality furniture Bins Cycle stands Seating	2	Adequate bins and seating in average condition.	Replace seating.
Quality equipment	n/a	None required	None required.
Provide built facilities in clean, safe and usable condition	3	On site changing rooms maintained to a good standard.	None required
Contains attractive plants and landscape elements	3	Some variety of planting that contributes to the space but could be improved.	Planting more in the wildlife habitat area and the walled garden area.
Well maintained (natural features)	1	Wildlife area needs some maintenance.	Taking out some of the weeds in the wildlife habitat area.

Bio diverse supporting ecological networks	Score	Comment	Potential Action
Contribute positively to biodiversity (habitats and species)	4	Vegetation actively managed for formal and informal amenity and biodiversity.	None required
Contribute positively to landscape setting	4	Very good balance between natural, amenity and recreational elements.	None required
Connect with wider green networks	4	Integrated into the wider green network very well.	None required
Promote activity, health and well being	Score	Comment	Potential Action
Provide diverse play, sport and recreational facilities	2	Fair amount of activities but more could be provided.	Opening the bird hide and clearing the walkway. Planting up the walled garden.
Provide places for social interaction	3	Good opportunity for social interaction.	None required
Contains high quality appropriate and carefully sited facilities to meet user needs	2	Facilities require some maintenance but sited appropriately for most user groups.	Upgrade changing facilities, sort out pitch drainage.
Community handita	Caara	Commont	Potential Action
Community benefits	Score	Comment	
Safe and welcoming	4	No areas of poor visibility or entrapment points.	None required
Appropriate lighting levels	n/a	None required could disrupt wildlife.	None required
Provide good routes to wider community facilities	2	Not connected to designated paths but quiet roads.	None required
Sense of local identity and place	4	Clear sense of local identity and place.	None required
Opportunities for community involvement in management	0?	No community involvement?	Community involvement can reduce maintenance costs.

Some maintenance on the wildlife area and possibly upgrading the changing rooms could really benefit the site.

Site Description

Open Space: Finstown Slip		Surveyed by: Charlotte Slater	
Ownership: Public	Managed by: Council		Area: Finstown

Type of open space:

6.1 Public Parks and Gardens	6.6 Green Corridors	
6.2 Private Gardens or Grounds	6.7 Natural/Semi-Natural Greenspace	
6.3 Amenity Greenspace	6.8 Other Functional Greenspace	Х
6.4 Playspace for Children and Teenagers	6.9 Civic Space	
6.5 Sports Areas	6.10 Other Open Space	

Description:

Area of grass along the shoreline in Finstown



Boundary Features • Wall • Fence • Planting • Landscape feature	Drop down to the shore acts as natural boundary
Surfacing	grass
Hard	
Soft	
Landscaping/natural	Grass, sea on the North east boundary and a small
features	burn running through the East side of the site.
 Planting / vegetation / habitat 	
 Geology 	
 Water body 	

Other built features Club House Maintenance shed Play Equipment	n/a
Facilities Sports grounds Toilets/ Changing room Slipway Furniture Bins / Dog waste disposal	Slipway and toilets
Access/entrances Open Access Gates (type) Stiles	Open access
PathsGravelSealedInformal / desire lines	No paths through the site, one along south border.
Car ParkingWithin the open spacesIn close proximityNone	Plenty of car parking next to space.
SignageWelcomeRegulatoryInformative / interpretation	Regulatory signs

Recreation Sports/Games Walking/Jogging/Running Art	Dog walkers/walkers/joggers/ runners
Education Sports/Games Wildlife/Plants Play formal / informal Social	Sinkies burger van and the chip van offer a place for social interaction.
EventsLocal Agricultural ShowsMusic EventsTournaments / leagues	The daft raft race ends here.

Visual Amenity Views within the site Views out of the site Open space provides a beneficial setting	Beautiful views across the Firth Bay.
Biodiversity Planted areas Natural areas	none
Cultural/HistoricalWithin the siteView out of the siteOpen space provides a beneficial setting	n/a

Usage:

Usage:				
User Group:			X	Comments
Children		X U:		Used by all user groups
Teenager/ Young Adult			Χ	1
Adults		X		
Families			Χ	
Elderly			Χ	
When space is used:	X	Comments		I
Morning	Х	Used by all user groups, throughout the day i.e. dog walking or lunch.		roups, throughout the day i.e. dog walking or
Afternoon	Х			
Evening	X			
Seasonal Use:	X	Comments		
Spring	Х	Used by all u	user gi	roups all year round.
Summer	X	_		
Autumn	X			
Winter	X			

4- Excellent	3. Good condition	2. Fair condition,	1. Poor condition,	0. Not fit for
condition, no	no immediate	minor maintenance	immediate	purpose/unsafe,
improvement	improvements.	required. See	maintenance	major action
necessary. Review	Review in 5yrs time.	actions.	required. See	required before use.
in 10yrs time.			actions.	See actions
-				immediately.

Accessible and well connected	Score	Comment	Potential Action
Well located, close to community	4	In the centre of the village.	None required.
Disabled access	3	No paths through the site could be difficult during wet weather.	None required.
Quality Paths, fit for purpose	n/a	No path expected.	None required.
Accessible entrances in the right places	n/a	Open access	None required.
Connected to path network/ core path	4	Main path runs on the border of the site.	None required.
Good signage	3	Plenty of regulatory signage/ information board on Orkney	None required.
Attractive and Appealing	Score	Comment	Potential Action
Attractive with positive image	2	Right next to main Kirkwall to Stromness road.	None required.
Quality materials used	3	Good quality materials used maintained to a good standard.	None required.
Quality furniture Bins Cycle stands Seating	3	Dog bin and litter bin, a few picnic benches in good condition.	None required.
Quality equipment	n/a	Not appropriate for site.	None required.
Provide built facilities in clean, safe and usable condition	4	Onsite toilets with easy access.	None required.
Contains attractive plants and landscape elements	0	No planting.	Some planting could enhance the space.
Well maintained (natural features)	4	Grass cleanly cut.	None required.

Bio diverse supporting ecological networks	Score	Comment	Potential Action
Contribute positively to biodiversity (habitats and species)	0	Opportunity to support biodiversity not taken.	Incorporate planting into space.
Contribute positively to landscape setting	2	Not much natural elements.	Planting could create better balance between elements.
Connect with wider green networks	3	Connected to the shoreline.	None required.
Promote activity, health and well being	Score	Comment	Potential Action
Provide diverse play, sport and recreational facilities	2	Fair amount of activities.	None required.
Provide places for social interaction	4	Plenty of opportunity for social interaction.	None required.
Contains high quality appropriate and carefully sited facilities to meet user needs	3	Good facilities sited appropriately for most users.	None required.
Community benefits	Score	Comment	Potential Action
Safe and welcoming	4	No areas of poor visibility or entrapment points.	None required.
Appropriate lighting levels	0	No lighting in the space. Street lamps on the street running alongside the site.	Some lighting could create an interesting space in the evening.
Provide good routes to wider community facilities	4	Well connected.	None required.
Sense of local identity and place	3	Good sense of local identity and place on site and through views to the surrounding area.	None required.
Opportunities for community involvement in management	0	No community management.	Community involvement could reduce maintenance costs.

Currently just an area of grass but potential to be an enticing space if planting and lighting were to be proposed.

Site Description

Open Space: Firth Community Centre		Surve	yed by: Alan Muir
•	Managed by: Firth Community Association		Area: Finstown

Type of open space:

6.1 Public Parks and Gardens	6.6 Green Corridors	
6.2 Private Gardens or Grounds	6.7 Natural/Semi-Natural Greenspace	X
6.3 Amenity Greenspace	6.8 Other Functional Greenspace	
6.4 Playspace for Children and Teenagers	6.9 Civic Space	
6.5 Sports Areas	6.10 Other Open Space	

Description:

Greenspace situated adjacent to community centre with maintained cut grass area to the rear.



Boundary Features • Wall • Fence • Planting • Landscape feature	Open access except for west boundary which is composed of timber posts with metal wire spanning between them.
Surfacing • Hard • Soft	Mainly grass with tarmac road access.
Landscaping/natural features Planting / vegetation / habitat Geology Water body	Grass varies from short cut to thatched areas with heather and other flowering visible.

Other built features Club House Maintenance shed Play Equipment	Community centre.
Facilities Sports grounds Toilets/ Changing room Slipway Furniture Bins / Dog waste disposal	N/A
Access/entrances Open Access Gates (type) Stiles	Open access.
PathsGravelSealedInformal / desire lines	Tarmac for car access. Desire paths cut through thatched area.
Car ParkingWithin the open spacesIn close proximityNone	In close proximity within parking of community centre.
Signage Welcome Regulatory Informative / interpretation	To indicate location of community centre with associated road signs.

Recreation Sports/Games Walking/Jogging/Running Art	Sports, games, walking, jogging and running.
Education Sports/Games Wildlife/Plants Play formal / informal Social	Sports, games, plants, play (formal and informal) and social.
Events Local Agricultural Shows Music Events Tournaments / leagues	Held within the community centre including the Gala and the Folk Festival.

 Visual Amenity Views within the site Views out of the site Open space provides a beneficial setting 	To wide open landscape and the sea.
BiodiversityPlanted areasNatural areas	Grass area with some natural flowering evident.
 Cultural/Historical Within the site View out of the site Open space provides a beneficial setting 	Open landscape situated around the community centre.

Usage:

Usage:					
User Group:			X	Comments	
Children			Χ	Not in use at time.	
Teenager/ Young Adult			Χ		
Adults			Χ		
Families			X		
Elderly					
When space is used:	X	Comments			
Morning	Х				
Afternoon	X				
Evening	X				
Seasonal Use:	X	Comments			
Spring	X				
Summer	X				
Autumn	X	As access pa	th t	o housing.	
Winter	X				

4- Excellent	3. Good condition	2. Fair condition,	1. Poor condition,	0. Not fit for
condition, no	no immediate	minor maintenance	immediate	purpose/unsafe,
improvement	improvements.	required. See	maintenance	major action
necessary. Review	Review in 5yrs time.	actions.	required. See	required before use.
in 10yrs time.			actions.	See actions
				immediately.

Accessible and well	Score	Comment	Potential Action
connected			
Well located, close to community	4	Bus stop at site.	None required.
Disabled access	N/A	Nature of site makes this difficult. Numerous parking spaces available albeit none are designated for disabled use. Not relevant.	None required.
Quality Paths, fit for purpose	4	Road access in good condition.	None required.
Accessible entrances in the right places	N/A	Not relevant.	None required.
Connected to path network/ core path	3	Quiet roads and located at core path.	None required.
Good signage	N/A	Not relevant.	None required.
	_		
Attractive and Appealing	Score	Comment	Potential Action
Attractive with positive image	4	No litter or noise.	None required.
Quality materials used	N/A	Not relevant due to semi- natural context.	None required.
Quality furniture Bins Cycle stands Seating	N/A	Not relevant.	None required.
Quality equipment	N/A	Not relevant.	None required.
Provide built facilities in clean, safe and usable condition	N/A	Not relevant. Not opened at time of survey.	None required.
Contains attractive plants and landscape elements	3	Semi-natural flowering and thatched grass compliments maintained area.	None required.
Well maintained (natural features)	3	Very few weeds.	None required.

Bio diverse supporting ecological networks	Score	Comment	Potential Action
Contribute positively to biodiversity (habitats and species)	3	Good informal amenity aspects.	None required.
Contribute positively to landscape setting	3	As a semi-natural space offers ideal opportunities for recreation.	None required.
Connect with wider green networks	4	Core path runs through site to further spaces.	None required.
Promote activity, health and well being	Score	Comment	Potential Action
Provide diverse play, sport and recreational facilities	N/A	Not relevant.	None required.
Provide places for social interaction	3	When community centre is in use.	None required.
Contains high quality appropriate and carefully sited facilities to meet user needs	N/A	Not relevant.	None required.
0 '' 1 5''	0	0	Detential Action
Community benefits	Score	Comment	Potential Action
Safe and welcoming	3	Community centre obscures visibility but can still be seen by surrounding houses.	None required.
Appropriate lighting levels	N/A	Not relevant.	None required.
Provide good routes to wider community facilities	4	Bus stop at site. Proximity to core path.	None required.
Sense of local identity and place	3	Views to surrounding landscape aid this.	None required.
Opportunities for community involvement in management	4	Allows space to be maintained according to community needs.	None required.

As a large semi-natural space provides an ideal environment to access houses to the south as well as a recreational space to enjoy in sunny weather.

Site Description

Open Space: Firth Primary School		Surve	yed by: Charlotte Slater
Ownership: Public	Ownership: Public Managed by: Council		Area: Finstown

Type of open space:

6.1 Public Parks and Gardens		6.6 Green Corridors	
6.2 Private Gardens or Grounds	Х	6.7 Natural/Semi-Natural Greenspace	
6.3 Amenity Greenspace		6.8 Other Functional Greenspace	
6.4 Playspace for Children and Teenagers	X	6.9 Civic Space	
6.5 Sports Areas	Х	6.10 Other Open Space	

Description:Play area and sports pitch adjacent to the primary school



Boundary Features Wall Fence Planting Landscape feature	Wooden picket fence around play area, stone wall along football pitch
Surfacing Hard Soft	Grass and safety matting.
Landscaping/natural features Planting / vegetation / habitat Geology Water body	Slopes down to road side.

Other built features Club House Maintenance shed Play Equipment	Play equipment.
Facilities Sports grounds Toilets/ Changing room Slipway Furniture Bins / Dog waste disposal	Toilets/changing room in school, picnic bench and bin in play area.
	Kissing gate into play area.
Paths Gravel Sealed Informal / desire lines	Tarmac and concrete stepping stones.
Car ParkingWithin the open spacesIn close proximityNone	Car parking next to school.
SignageWelcomeRegulatoryInformative / interpretation	Regulatory for reporting damage, signs for the school.

Recreation Sports/Games Walking/Jogging/Running Art	Football, rounder's.
Education Sports/Games Wildlife/Plants Play formal / informal Social	Football, tag rugby, rounders, formal and informal play, social.
Events Local Agricultural Shows Music Events Tournaments / leagues	Tournaments?

Visual Amenity Views within the site Views out of the site Open space provides a beneficial setting	No great visual amenity within site, nice view across the bay to Finstown.
Biodiversity Planted areas Natural areas	Only grass.
 Cultural/Historical Within the site View out of the site Open space provides a beneficial setting 	?

Usage:

Usage:				
User Group:			X	Comments
Children			Χ	
Teenager/ Young Adult				
Adults				
Families			Χ	
Elderly				
When space is used:	X	Comments		
Morning	Х	Used in the morning and afternoon all year round, evening use during summer.		
Afternoon	Х	_		
Evening	X			
Seasonal Use:	X	Comments		
Spring	Х	Used in all s	eason	s by school children during break times.
Summer	X	_		
Autumn	X	_		
Winter	X			

4- Excellent	3. Good condition	2. Fair condition,	1. Poor condition,	0. Not fit for
condition, no	no immediate	minor maintenance	immediate	purpose/unsafe,
improvement	improvements.	required. See	maintenance	major action
necessary. Review	Review in 5yrs time.	actions.	required. See	required before use.
in 10yrs time.			actions.	See actions
				immediately.

Accessible and well	Score	Comment	Potential Action
connected			
Well located, close to community	3	In the buffer zone.	None required
Disabled access	2	Access to most of the site and disabled parking bays next to school.	None required
Quality Paths, fit for purpose	3	Paths generally very good.	None required
Accessible entrances in the right places	3	Obvious, clean and well maintained.	None required
Connected to path network/ core path	3	Paths to and through site, some crossing of roads required but not a safety issue.	None required
Good signage	2	Limited information available.	More signage but not critical.
Attractive and Appealing	Score	Comment	Potential Action
Attractive with positive image	3	Limited noise but located away from roads, very little evidence of vandalism/ litter.	None required
Quality materials used	3	Good quality materials used and maintained to a good standard.	None required
Quality furniture Bins Cycle stands Seating	3	Bins and seating in average condition.	None required
Quality equipment	3	Equipment and surfacing in good condition, some issues with flooding.	None required
Provide built facilities in clean, safe and usable condition	4	Toilets/changing rooms inside school.	None required
Contains attractive plants and landscape elements	2	Some planting, grass cover good.	Some more planting would improve site.
Well maintained (natural features)	3	Planting maintained to a good standard, grass cleanly cut.	None required

Bio diverse supporting ecological networks	Score	Comment	Potential Action
Contribute positively to biodiversity (habitats and species)	1	Very little planting other than grass.	More planting could increase biodiversity.
Contribute positively to landscape setting	2	Adequate relationship.	More planting could benefit natural and amenity elements.
Connect with wider green networks	2	Connected in parts but could be improved.	More planting could integrate space better.
Promote activity, health and well being	Score	Comment	Potential Action
Provide diverse play, sport and recreational facilities	3	Good balance of activities for various user groups.	None required
Provide places for social interaction	3	Good opportunity for social interaction.	None required
Contains high quality appropriate and carefully sited facilities to meet user needs	3	Good facilities sited appropriately for most users.	None required
Community benefits	Score	Comment	Potential Action
Safe and welcoming	4	No areas of poor visibility or entrapment points.	None required
Appropriate lighting levels	n/a	None required.	None required
Provide good routes to wider community facilities	2	Not connected to paths but quiet roads.	None required
Sense of local identity and place	3	Good sense of local identity and place on site and through views to surrounding area.	None required
Opportunities for community involvement in management	0	No community involvement?	Community involvement could reduce maintenance costs.

Some more planting could enhance the site greatly.

Site Description

Open Space: Grimond Road junction		Surve	yed by: Alan Muir
<u>-</u>	Managed by: Firth and Stenness Community		Area: Finstown
Association	Association		

Type of open space:

Type of open opace.		
6.1 Public Parks and Gardens	6.6 Green Corridors	
6.2 Private Gardens or Grounds	6.7 Natural/Semi-Natural Greenspace	
6.3 Amenity Greenspace	6.8 Other Functional Greenspace	
6.4 Playspace for Children and Teenagers	6.9 Civic Space	
6.5 Sports Areas	6.10 Other Open Space	Х

Description:
Small planted area situated on part of the Burn of Stennadale. Space locally known as Horsewater.



Boundary Features • Wall • Fence • Planting • Landscape feature	Dry stone wall with portion of site open access.
Surfacing • Hard • Soft	Mixture of grass for bench area, concrete plinth bench sits upon, gravel paths with stones bridging gap created by burn.
Landscaping/natural features Planting / vegetation / habitat Geology Water body	Numerous shrubs, flowers and trees alongside burn.

Other built features Club House Maintenance shed Play Equipment	N/A
Facilities Sports grounds Toilets/ Changing room Slipway Furniture Bins / Dog waste disposal	Bench to overlook space.
Access/entrances Open Access Gates (type) Stiles	Openly accessible from road.
PathsGravelSealedInformal / desire lines	Gravel
Car ParkingWithin the open spacesIn close proximityNone	Relatively close within church grounds.
SignageWelcomeRegulatoryInformative / interpretation	Commemorative tag on bench.

opon opaco i anotiom	
Recreation Sports/Games Walking/Jogging/Running Art	Walking
Education Sports/Games Wildlife/Plants Play formal / informal Social	Plants
Events Local Agricultural Shows Music Events Tournaments / leagues	N/A

 Visual Amenity Views within the site Views out of the site Open space provides a beneficial setting 	Views restricted to immediate housing and trees.
BiodiversityPlanted areasNatural areas	Planting alongside burn.
Cultural/HistoricalWithin the siteView out of the siteOpen space provides a beneficial setting	Provides a unique small space to stop at.

Usage:					
User Group:			X	Comments	
Children			Х	Not in use at time.	
Teenager/ Young Adult			X		
Adults			X		
Families			Χ		
Elderly			Χ		
When space is used:	Х	Comments		L	
Morning	Х	Ideally drav	vn to	when passing.	
Afternoon	X				
Evening	X				
Seasonal Use:	X	Comments			
Spring	X				
Summer	X				
Autumn	X				
Winter	X				

4- Excellent	3. Good condition	2. Fair condition,	1. Poor condition,	0. Not fit for
condition, no	no immediate	minor maintenance	immediate	purpose/unsafe,
improvement	improvements.	required. See	maintenance	major action
necessary. Review	Review in 5yrs time.	actions.	required. See	required before use.
in 10yrs time.			actions.	See actions
-				immediately.

Accessible and well	Score	Comment	Potential Action
connected			
Well located, close to community	3	Slightly off beaten track but links in well with community gardens.	None required.
Disabled access	N/A	Not relevant. Scale of space allows views from road and grass area.	None required.
Quality Paths, fit for purpose	3	Some weeding/moss but does not detract from space.	None required.
Accessible entrances in the right places	N/A	Not relevant.	None required.
Connected to path network/ core path	3	Small scale limits through routes but is linked to community gardens.	None required.
Good signage	N/A	Not relevant.	None required.
Attractive and Appealing	Score	Comment	Potential Action
	4		
Attractive with positive image	4	Tranquil place to stop at.	None required.
Quality materials used	3	Paths and general materials are to a good standard.	None required.
Quality furniture Bins Cycle stands	3	materials are to a good	None required. None required.
Quality furniture • Bins		materials are to a good standard. Bench in excellent condition. No other	·
Quality furniture Bins Cycle stands Seating Quality equipment Provide built facilities in clean, safe and usable condition	4 N/A	materials are to a good standard. Bench in excellent condition. No other furniture necessary. Not relevant.	None required.
Quality furniture Bins Cycle stands Seating Quality equipment Provide built facilities in clean, safe and usable condition Contains attractive plants and landscape elements	4 N/A	materials are to a good standard. Bench in excellent condition. No other furniture necessary. Not relevant. Not relevant. Wide range of plants and colours on show.	None required. None required. None required. None required.
Quality furniture Bins Cycle stands Seating Quality equipment Provide built facilities in clean, safe and usable condition Contains attractive plants and	4 N/A N/A	materials are to a good standard. Bench in excellent condition. No other furniture necessary. Not relevant. Not relevant. Wide range of plants and	None required. None required. None required.

Bio diverse supporting ecological networks	Score	Comment	Potential Action
Contribute positively to biodiversity (habitats and species)	4	Relationship with burn promotes space as potential habitat in conjunction with trees and flowers.	None required.
Contribute positively to landscape setting	4	Relationship of natural, amenity and as a place to stop or walk around is well established.	None required.
Connect with wider green networks	3	Adjacent to community gardens and linked elsewhere.	None required.
Promote activity, health and well being	Score	Comment	Potential Action
Provide diverse play, sport and recreational facilities	N/A	Not relevant.	None required.
Provide places for social interaction	2	Limited by scale and location. Any actions would undermine this.	None required.
Contains high quality appropriate and carefully sited facilities to meet user needs	N/A	Not relevant.	None required.
Community benefits	Score	Comment	Potential Action
Safe and welcoming	3	Nature of sloping site and visibility issues caused by trees but only minor.	None required.
Appropriate lighting levels	N/A	Not relevant.	None required.
Provide good routes to wider community facilities	3	Bus stop within walking distance and is situated along pedestrian route via community gardens.	None required.
Sense of local identity and place	2	Limited by context.	Provide signpost nearby as part of waypoint to community gardens and other points of interest.
Opportunities for community involvement in management	4	Pleasant space to come across highlighting positive example of community driven space.	None required.

Excellent example of small scale space which takes advantage of relationship with burn which runs through the space. Size and high standard of the space limits any realistic means of improvement.

Site Description

Open Space: Heddle Road	Su	Surveyed by: Charlotte Slater		
·	Managed by: Not current managed	tly Area: Finstown		

Type of open space:

6.1 Public Parks and Gardens	6.6 Green Corridors		
6.2 Private Gardens or Grounds	6.7 Natural/Semi-Natural Greenspace		
6.3 Amenity Greenspace	6.8 Other Functional Greenspace		
6.4 Playspace for Children and Teenagers	6.9 Civic Space		
6.5 Sports Areas	6.10 Other Open Space		

Description:
Area of rough grass in front of some housing



Boundary Features	None
• Wall	
Fence	
 Planting 	
Landscape feature	
Surfacing	Rough grass
Hard	
Soft	
Landscaping/natural	Rough grass
features	
 Planting / vegetation / habitat 	
 Geology 	
 Water body 	

Other built features Club House Maintenance shed Play Equipment	None
Facilities Sports grounds Toilets/ Changing room Slipway Furniture Bins / Dog waste disposal	None
Access/entrances Open Access Gates (type) Stiles	Open access
Paths Gravel Sealed Informal / desire lines	None
Car ParkingWithin the open spacesIn close proximityNone	None
SignageWelcomeRegulatoryInformative / interpretation	None

Recreation Sports/Games Walking/Jogging/Running Art	No use at the moment
Education Sports/Games Wildlife/Plants Play formal / informal Social	n/a
Events Local Agricultural Shows Music Events Tournaments / leagues	n/a

Visual Amenity • Views within the site • Views out of the site Open space provides a beneficial setting	n/a
Biodiversity Planted areas Natural areas	Rough grass
Cultural/HistoricalWithin the siteView out of the siteOpen space provides a beneficial setting	n/a

Usage:					
User Group:			X	Comments	
Children				Not currently used.	
Teenager/ Young Adult					
Adults					
Families					
Elderly					
When space is used:	X	Comments			
Morning		Not currently	used.		
Afternoon					
Evening					
Seasonal Use:	X	Comments			
Spring		Not currently	used.		
Summer					
Autumn		_			
Winter					

4- Excellent	3. Good condition	2. Fair condition,	1. Poor condition,	0. Not fit for
condition, no	no immediate	minor maintenance	immediate	purpose/unsafe,
improvement	improvements.	required. See	maintenance	major action
necessary. Review	Review in 5yrs time.	actions.	required. See	required before use.
in 10yrs time.			actions.	See actions
				immediately.

Accessible and well connected	Score	Comment	Potential Action
Well located, close to community	4	Located close to housing	None required.
Disabled access	n/a	Steep slope into the site; don't think disabled access would be achievable in its current state.	None required.
Quality Paths, fit for purpose	n/a	No paths	Not sure how necessary they are.
Accessible entrances in the right places	n/a	Open space	None required.
Connected to path network/ core path	2	Path up heddle hill borders site	None required.
Good signage	n/a	No information needed.	Depending on if the site was developed, appropriate signage could be erected.
Attractive and Appealing	Score	Comment	Potential Action
Attractive with positive image	2	Some noise intrusion, next to the quarry.	Planting along the road boundary could reduce noise intrusion.
Quality materials used	n/a	None relevant.	None required.
Quality furniture Bins Cycle stands Seating	n/a	None required.	None required.
Quality equipment	n/a	None required.	None required.
Provide built facilities in clean, safe and usable condition	n/a	Not relevant.	None required.
Contains attractive plants and landscape elements	0	Planting contributes nothing to space (only rough grass)	Site would benefit from planting, could become a small community garden/ resting point when walking up the hill
Well maintained (natural features)	0	Rough grass, no maintenance obvious.	Increase planting variety and maintenance.

Bio diverse supporting ecological networks	Score	Comment	Potential Action
Contribute positively to biodiversity (habitats and species)	0	Opportunity to support biodiversity not taken.	Better planting could increase biodiversity.
Contribute positively to landscape setting	0	An imbalance between elements.	If developed, could be a balanced space.
Connect with wider green networks	1	Planting could help integrate space better.	Integrate space into wider green network.
Promote activity, health and well being	Score	Comment	Potential Action
Provide diverse play, sport and recreational facilities	0	No activities and space would benefit from them.	Development of site could offer a recreational space.
Provide places for social interaction	0	No social interaction at all.	Development of site could offer a space for social interaction between residents.
Contains high quality appropriate and carefully sited facilities to meet user needs	n/a	Not relevant.	None required.
Community benefits	Score	Comment	Potential Action
Safe and welcoming	4	No areas of poor visibility or entrapment points.	None required.
Appropriate lighting levels	n/a	Currently one street light on the corner of the site.	Lighting in the site could create light pollution.
Provide good routes to wider community facilities	3	Good connection to paths.	None required.
Sense of local identity and place	0	Could be anywhere.	Development of the site could give a sense of place.
Opportunities for community involvement in management	0	No community management	Lots of scope for community management.

Currently a neglected space but has potential to be a quite interesting space.

Site Description

Open Space: Parkside			Surveyed by: Charlotte Slater		
Ownership: Public	Managed by: Council		Area: Finstown		

Type of open space:

6.1 Public Parks and Gardens		6.6 Green Corridors	
6.2 Private Gardens or Grounds		6.7 Natural/Semi-Natural Greenspace	
6.3 Amenity Greenspace	Х	6.8 Other Functional Greenspace	
6.4 Playspace for Children and Teenagers		6.9 Civic Space	
6.5 Sports Areas		6.10 Other Open Space	

Description:
Area of grass in centre of houses.



Boundary Features	No boundary
• Wall	
Fence	
 Planting 	
Landscape feature	
Surfacing	grass
 Hard 	
Soft	
Landscaping/natural	grass
features	
 Planting / vegetation / habitat 	
 Geology 	
 Water body 	

Other built features Club House Maintenance shed Play Equipment	n/a
Facilities Sports grounds Toilets/ Changing room Slipway Furniture Bins / Dog waste disposal	n/a
Access/entrances Open Access Gates (type) Stiles	Open access
PathsGravelSealedInformal / desire lines	No path through the site, sealed path around it.
Car ParkingWithin the open spacesIn close proximityNone	Resident parking around site.
SignageWelcomeRegulatoryInformative / interpretation	n/a

opon opaco i anonom	
Recreation Sports/Games Walking/Jogging/Running Art	Might be used for games
Education Sports/Games Wildlife/Plants Play formal / informal Social	Informal play?
Events Local Agricultural Shows Music Events Tournaments / leagues	n/a

Visual Amenity Views within the site Views out of the site Open space provides a beneficial setting	No views within or out of site.
Biodiversity Planted areas Natural areas	Grass.
 Cultural/Historical Within the site View out of the site Open space provides a beneficial setting 	n/a

Usage:					
User Group:			X Com	nments	
Children			Spa	ace unused.	
Teenager/ Young Adult					
Adults					
Families					
Elderly					
When space is used:	X	Comments			
Morning		Space unused.			
Afternoon					
Evening					
Seasonal Use:	X	Comments			
Spring		Space unuse	d.		
Summer					
Autumn					
Winter					

4- Excellent	3. Good condition	2. Fair condition,	1. Poor condition,	0. Not fit for
condition, no	no immediate	minor maintenance	immediate	purpose/unsafe,
improvement	improvements.	required. See	maintenance	major action
necessary. Review	Review in 5yrs time.	actions.	required. See	required before use.
in 10yrs time.			actions.	See actions
-				immediately.

Accessible and well connected	Score	Comment	Potential Action
Well located, close to community	4	Right on peoples door steps	None required.
Disabled access	2	Path round grass area. Grass could be difficult during wet weather	None required.
Quality Paths, fit for purpose	3	Paths around the edge	None required.
Accessible entrances in the right places	n/a	Open access	None required.
Connected to path network/ core path	3	Paths to and within the site.	None required.
Good signage	n/a	No information needed.	None required.
Attacether and Anneally o	0	0	Detential Action
Attractive and Appealing	Score	Comment	Potential Action
Attractive with positive image	3	Limited noise but located away from roads.	None required.
Quality materials used	2	Suitable materials used.	None required.
Quality furniture Bins Cycle stands Seating	0	No furniture and is required.	Seating could enhance the site.
Quality equipment	n/a	None required.	None required.
Provide built facilities in clean, safe and usable condition	n/a	Not relevant.	None required.
Contains attractive plants and landscape elements	0	Only grass	Planting could improve the site but then it could increase maintenance.
Well maintained (natural features)	4	Grass cleanly cut	None required.

Bio diverse supporting ecological networks	Score	Comment	Potential Action
Contribute positively to biodiversity (habitats and species)	1	Cut grass doesn't offer much biodiversity.	Introduce more planting.
Contribute positively to landscape setting	1	Just amenity grass area	Create place for multiple uses
Connect with wider green networks	1	Not really connected into wider green network.	Try to integrate site into the wider green network
Promote activity, health and well being	Score	Comment	Potential Action
Provide diverse play, sport and recreational facilities	1	Limited activities in space.	Develop site to allow multiple uses.
Provide places for social interaction	3	Open space on peoples doorsteps	Encourage interaction through design.
Contains high quality appropriate and carefully sited facilities to meet user needs	n/a	Not relevant.	None required.
Community benefits	Score	Comment	Potential Action
Safe and welcoming	4	No points of poor visibility or entrapment	None required.
Appropriate lighting levels	2	One lamp post in the middle of the site.	Low level lighting scheme could enhance the site
Provide good routes to wider community facilities	4	Well connected to paths	None required.
Sense of local identity and place	0	Could be anywhere in the UK.	Planting/ public art could potentially give a sense of place.
Opportunities for community involvement in management	0	No community management.	If site were developed community management could be used to keep down maintenance.

Currently just an area of grass, potential to be a nice community space.	