

| Lady | | | | | | | | | | | |
|-----------|-------------------|------------|---------------------------|--------------|-----|-----------|----------------------------|-------|----|----------------------|------------|
| Reference | Name of Site | Management | Management PAN65 Typology | Sub Category | SCI | ore crite | Score criteria breakdown % | kdown | % | Overall Overall | Overall |
| | | | | _ | AWC | AA | AWC AA BD PA CB | ΡA | CB | score score % | score % |
| LA01 | -A01 War memorial | Council | 6.10 Other Open | - | 44 | 56 | 42 | 25 | 75 | 44 56 42 25 75 34/64 | 53 |
| | | | Space | | | | | | | | |

Score criteria key: AWC - Accessible and well connected; AA- Attractive and appealing; BD- Bio diverse supporting ecological networks; PA- Promote activity, health and wellbeing; and CB- Community benefits.

Open Space Survey Form

Site Description

| Open Space: War Memorial | | Surve | yed by: Susan Shearer |
|--------------------------|---|-------|-----------------------|
| | Managed by: Orkney Islands Council/ Comn | | Area: Sanday |

Type of open space:

| 6.1 Public Parks and Gardens | 6.6 Green Corridors | |
|---|--|---|
| 6.2 Private Gardens or Grounds | 6.7 Natural/Semi-Natural Greenspace | |
| 6.3 Amenity Greenspace | 6.8 Other Functional Greenspace | |
| 6.4 Playspace for Children and Teenagers | 6.9 Civic Space | |
| 6.5 Sports Areas | 6.10 Other Open Space | Х |

Description:

| Description: | |
|--|------------------|
| War memorial with wall and a "garden and picnic bench" | ssociated |
| Boundary Features Wall Fence Planting Landscape feature | Wall and fence |
| Surfacing Hard Soft | Tarmac and grass |
| Landscaping/natural features • Planting / vegetation / habitat • Geology • Water body | planting |

| Other built features Club House Maintenance shed Play Equipment | n/a |
|--|--------------------|
| Facilities Sports grounds Toilets/ Changing room Slipway Furniture Bins / Dog waste disposal | Picnic bench |
| Access/entrances Open Access Gates (type) Stiles | Open access |
| Paths Gravel Sealed Informal / desire lines | Sealed |
| Car Parking Within the open spaces In close proximity None | In close proximity |
| Signage Welcome Regulatory Informative / interpretation | No signage |

Open Space Function:

| Recreation Sports/Games Walking/Jogging/Running Art | None |
|---|-----------------|
| Education Sports/Games Wildlife/Plants Play formal / informal Social | None |
| Events Local Agricultural Shows Music Events Tournaments / leagues | Remembrance day |

| Visual Amenity Views within the site Views out of the site Open space provides a beneficial setting | None with in site |
|--|-------------------|
| BiodiversityPlanted areasNatural areas | n/a |
| Cultural/Historical Within the site View out of the site Open space provides a beneficial setting | n/a |

Usage:

| User Group: | | | Χ | Comments |
|--------------------------------|---|-------------|----------|--------------------------------------|
| Children | | | Х | Used on Remembrance Day, limited use |
| Teenager/ Young Adult | | | Х | after that. |
| Adults | | | Х | |
| Families | | | Х | |
| Elderly | | | Х | |
| When space is used: X Comments | | | | |
| Morning No eviden | | | e of act | tivity |
| Afternoon | | | | |
| Evening | | _ | | |
| Seasonal Use: | X | Comments | | |
| Spring | | No evidence | e of act | tivity |
| Summer | | - | | |
| Autumn | | - | | |
| Winter | | _ | | |
| | | | | |

Site Scoring – Quality Assessment

Scoring System:

| 4- Excellent | 3. Good condition | 2. Fair condition, | 1. Poor condition, | 0. Not fit for |
|-------------------|----------------------|--------------------|--------------------|----------------------|
| condition, no | no immediate | minor maintenance | immediate | purpose/unsafe, |
| improvement | improvements. | required. See | maintenance | major action |
| necessary. Review | Review in 5yrs time. | actions. | required. See | required before use. |
| in 10yrs time. | - | | actions. | See actions |
| | | | | immediately. |

| Accessible and well connected | Score | Comment | Potential Action |
|---|-------|---|--|
| Well located, close to community | 3 | On edge of the village | None required. |
| Disabled access | 1 | Grass area difficult to access. | Introduce hard surfacing. |
| Quality Paths, fit for purpose | 2 | Paving around memorial. | Replace with higher quality flag stone paving. |
| Accessible entrances in the right places | n/a | Not relevant. | None required. |
| Connected to path network/ core path | 1 | No pavement provided in fitting with context. | Provide minimal pavement path. |
| Good signage | n/a | Not relevant. | None required. |
| | Coore | Commont | Potential Action |
| Attractive and Appealing | Score | Comment | |
| Attractive with positive image | 4 | Tranquil, no litter. | None required. |
| Quality materials used | 3 | Condition of picnic bench only issue. | None required. |
| Quality furniture Bins Cycle stands Seating | 2 | Picnic bench on grass area could be re-stained. | Re-stain bench. |
| Quality equipment | n/a | Not relevant | None required. |
| Provide built facilities in clean, safe and usable condition | n/a | Not relevant | None required. |
| Contains attractive plants and landscape elements | 0 | Lacks variety. | Additional planting. |
| Well maintained (natural features) | n/a | Grass maintained in semi-natural state. Not relevant. | None required. |
| | | | |

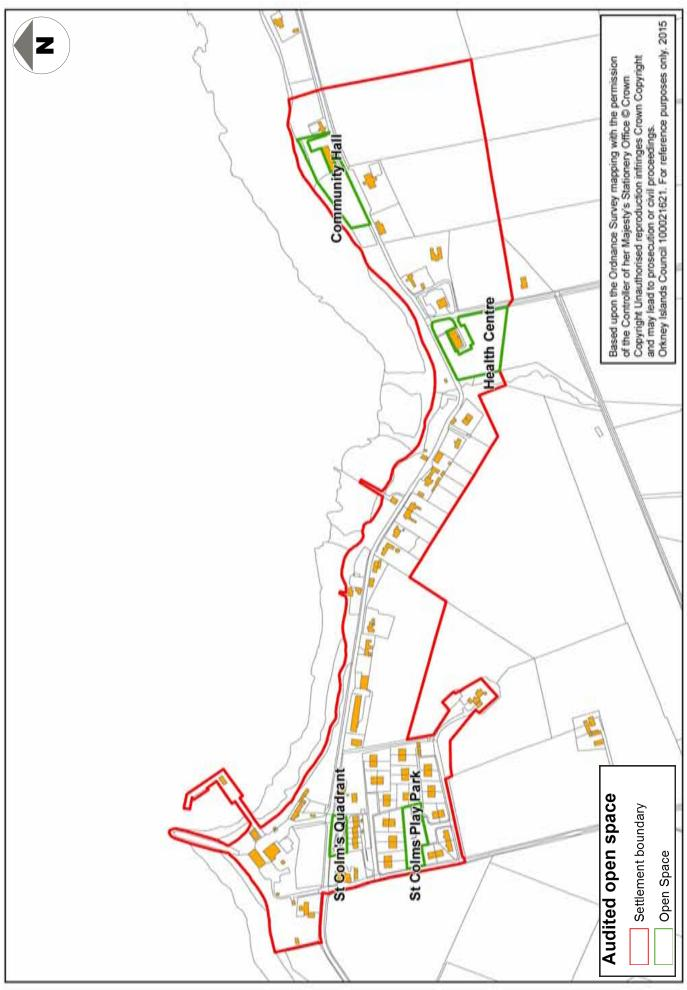
| Bio diverse supporting ecological networks | Score | Comment | Potential Action |
|---|-------|--|--|
| Contribute positively to biodiversity (habitats and species) | 1 | Grass area which could be improved. | Introduce variety of planting. |
| Contribute positively to landscape setting | 1 | Could be made more enticing for people to spend time in. | Additional picnic bench or information about local area. |
| Connect with wider green networks | 3 | Surrounded by fields. | None required. |
| Promote activity, health and well being | Score | Comment | Potential Action |
| Provide diverse play, sport and recreational facilities | n/a | Not purpose of site. | None required. |
| Provide places for social interaction | 1 | Could be improved | Additional planting and picnic bench should help this. |
| Contains high quality appropriate and carefully sited facilities to meet user needs | n/a | Not relevant. | None required. |
| Community benefits | Score | Comment | Potential Action |
| Safe and welcoming | 4 | No areas of poor visibility or entrapment points. | None required. |
| Appropriate lighting levels | n/a | Not relevant due to light pollution issues. | None required. |
| Provide good routes to wider community facilities | 3 | Good connections albeit via road and grass verge. | None required. |
| Sense of local identity and place | 3 | Aided by views and memorial. | None required. |
| Opportunities for community involvement in management | 2 | Could enable regular use of space. | Check feasibility of community involvement. |

Additional Comments:

War memorial "turns its back" on the village and green space with the stone wall. Removing or having openings in the wall would mean the war memorial could interact with greenspace and maybe become more usable.

Note: community group/ development trust have renovated the old croft near to the memorial and have plans to renovate the temperance halls as heritage centre. Open space with these facilities or tying the memorial in here would be good.

Longhope



| Longhope | | | | | | | | | | | |
|-----------|---|--|--|---|-----|-----------|----------|--------|-----|---------|------------|
| Reference | Name of Site | Management | PAN65 Typology | Sub Category | Sc | ore crite | eria bre | akdown | 1 % | Overall | Overall |
| | | | | | AWC | AA | BD | ΡΑ | СВ | Score | Score % |
| LH01 | Community Hall | South Walls and Brims Community Association | 6.5 Sports Areas 6.7 Natural/Semi- natural Greenspace | 6.53 Tennis Court 6.72 Open Semi- natural | 63 | 42 | 33 | 58 | 63 | 36/72 | 50 |
| LH02 | Hoy and South Walls Health Centre | NHS | 6.2 Private Gardens or Grounds | 6.23 Institutions | 38 | 50 | 33 | 63 | 50 | 33/72 | 46 |
| LH03 | St Colm's Play Park | Council | 6.4 Playspace for Children and Teenagers | - | 79 | 50 | 25 | 63 | 63 | 49/84 | 58 |
| LH04 | St Colm's Quadrant | Council | 6.3 Amenity Greenspace | 6.31 Residential | 75 | 50 | 58 | 25 | 55 | 41/72 | 57 |

Score criteria key:

AWC - Accessible and well connected; **AA**- Attractive and appealing; **BD**- Bio diverse supporting ecological networks; **PA**- Promote activity, health and wellbeing; and **CB**- Community benefits.

Open Space Survey Form

Site Description

| Open Space: Community Hall | | Surveyed by: Charlotte Slater | |
|----------------------------|---|-------------------------------|----------------|
| | Managed by: South W and Brims Community Association | | Area: Longhope |

Type of open space:

| 6.1 Public Parks and Gardens | | 6.6 Green Corridors | |
|---|---|--|---|
| 6.2 Private Gardens or Grounds | | 6.7 Natural/Semi-Natural Greenspace | Х |
| 6.3 Amenity Greenspace | | 6.8 Other Functional Greenspace | |
| 6.4 Playspace for Children and Teenagers | | 6.9 Civic Space | |
| 6.5 Sports Areas | Х | 6.10 Other Open Space | |

Description:

| A tennis court, boat storage a grass area around the comm | |
|--|------------------|
| Boundary Features Wall Fence Planting Landscape feature | n/a |
| Surfacing • Hard • Soft | Grass and tarmac |
| Landscaping/natural features • Planting / vegetation / habitat • Geology | Rough grass, sea |

| Water body | |
|---|---|
| Other built features Club House Maintenance shed Play Equipment | Community hall |
| Facilities Sports grounds Toilets/ Changing room Slipway Furniture Bins / Dog waste disposal | Tennis court, boat storage |
| Access/entrances Open Access Gates (type) Stiles | Open access |
| Paths Gravel Sealed Informal / desire lines Car Parking Within the open spaces In close proximity | n/a Parking at front, tennis court also used for extra parking. |
| None Signage Welcome Regulatory Informative / interpretation | n/a |

Open Space Function:

| Recreation Sports/Games Walking/Jogging/Running Art | Tennis, rowing |
|---|----------------|
| Education Sports/Games Wildlife/Plants Play formal / informal Social | Play, social |

| Events Local Agricultural Shows Music Events Tournaments / leagues | Events held within hall |
|--|-----------------------------|
| Visual Amenity Views within the site Views out of the site Open space provides a beneficial setting | Great views across the bay. |
| BiodiversityPlanted areasNatural areas | Only rough grass |
| Cultural/Historical Within the site View out of the site Open space provides a beneficial setting | n/a |

Usage:

| User Group: | | | X | Comments |
|-----------------------|---|------------|-----------|--------------------------|
| Children | | | 1 | Space doesn't look used. |
| Teenager/ Young Adult | | | <u> </u> | |
| Adults | | | + | |
| Families | | | | |
| Elderly | | | + | |
| When space is used: | X | Comments | <u> </u> | |
| Morning | | Space does | sn't look | used. |
| Afternoon | | - | | |
| Evening | | - | | |
| Seasonal Use: | X | Comments | | |
| Spring | | Space does | sn't look | used. |
| Summer | | 1 | | |
| Autumn | | - | | |
| Winter | | - | | |

Site Scoring – Quality Assessment

Scoring System:

| 4- Excellent | 3. Good condition | 2. Fair condition, | 1. Poor condition, | 0. Not fit for |
|-------------------|----------------------|--------------------|--------------------|----------------------|
| condition, no | no immediate | minor maintenance | immediate | purpose/unsafe, |
| improvement | improvements. | required. See | maintenance | major action |
| necessary. Review | Review in 5yrs time. | actions. | required. See | required before use. |
| in 10yrs time. | | | actions. | See actions |
| - | | | | immediately. |

| Accessible and well connected | Score | Comment | Potential Action |
|--|-------|---|---|
| Well located, close to community | 3 | On the edge of the settlement boundary | None required. |
| Disabled access | 2 | Some disabled access. | None required. |
| Quality Paths, fit for purpose | n/a | Not relevant | None required. |
| Accessible entrances in the right places | n/a | Open access. | None required. |
| Connected to path network/ core path | n/a | Not relevant. | None required. |
| Good signage | n/a | None required. | None required. |
| Attractive and Appealing | Score | Comment | Potential Action |
| Attractive with positive image | 3 | Limited noise but located next to a quiet road, very little evidence of litter or vandalism. | |
| Quality materials used | 2 | Suitable materials used. | None required. |
| Quality furniture • Bins • Cycle stands • Seating | 0 | No furniture. | Seating could be beneficial. |
| Quality equipment | n/a | Not relevant. | None required. |
| Provide built facilities in clean, safe and usable condition | 4 | Community hall well maintained. | None required. |
| Contains attractive plants and landscape elements | 0 | Only rough grass | Diversity of planting could create a more interesting space. |
| Well maintained (natural features) | 1 | Long grass full of weeds. | Developing planting on site would lead to a better management scheme hopefully. |

| Bio diverse supporting ecological networks | Score | Comment | Potential Action |
|---|-------|---|---|
| Contribute positively to biodiversity (habitats and species) | 0 | Opportunity to support biodiversity not taken. | Introducing planting could increase biodiversity. |
| Contribute positively to landscape setting | 1 | Imbalance between uses. | Including plants on site could create a better balance. |
| Connect with wider green networks | 3 | Integrated well into wider green network. | None required. |
| Promote activity, health and well being | Score | Comment | Potential Action |
| Provide diverse play, sport and recreational facilities | 2 | Some activities in space but more cold be provided. | Develop rough grass area next to the hall. |
| Provide places for social interaction | 2 | Some social interaction, obviously more within the hall. | Developing space outside to be used for events too such as community BBQs or fundraisers. |
| Contains high quality appropriate and carefully sited facilities to meet user needs | 3 | Good facilities sited appropriately for most users. | None required. |
| | | | |
| Community benefits | Score | Comment | Potential Action |
| Safe and welcoming | 4 | No areas of poor visibility or entrapment points. | None required. |
| Appropriate lighting levels | n/a | None required. | None required. |
| Provide good routes to wider community facilities | 2 | Not connected to designated routes but quiet roads. | None required. |
| Sense of local identity and place | 2 | Small sense of local identity through views to surrounding area. | Developing grass area to give space local identity and place. |
| Opportunities for community involvement in management | 2 | Some community involvement as looked after by the community association. | If site was developed, community involvement could reduce maintenance costs. |

Additional Comments:

Has potential to be an outdoor extension to the hall, to be used for events during good weather.

Open Space Survey Form

Site Description

| Open Space: Hoy and South | Walls Health Centre | Surveyed by: Charlotte Slater | |
|---------------------------|---------------------|-------------------------------|--|
| Ownership: Private? | Managed by: NHS? | Area: Longhope | |

Type of open space:

| 6.1 Public Parks and Gardens | | 6.6 Green Corridors | |
|---|---|--|--|
| 6.2 Private Gardens or Grounds | Х | 6.7 Natural/Semi-Natural Greenspace | |
| 6.3 Amenity Greenspace | | 6.8 Other Functional Greenspace | |
| 6.4 Playspace for Children and Teenagers | | 6.9 Civic Space | |
| 6.5 Sports Areas | | 6.10 Other Open Space | |

Description:

| Grass area around health cer | htre. |
|--|------------------------------------|
| Boundary Features Wall Fence Planting Landscape feature | Wire fence along field boundaries. |
| Surfacing • Hard • Soft | Grass |
| Landscaping/natural features • Planting / vegetation / habitat • Geology • Water body | n/a |

| Other built features Club House Maintenance shed Play Equipment | Health centre |
|--|--------------------------|
| Facilities Sports grounds Toilets/ Changing room Slipway Furniture Bins / Dog waste disposal | n/a |
| Access/entrances Open Access Gates (type) Stiles | Open access. |
| Paths Gravel Sealed Informal / desire lines | n/a |
| Car Parking Within the open spaces In close proximity None | Behind the health centre |
| Signage Welcome Regulatory Informative / interpretation | Signage for the centre |

Open Space Function:

| Recreation Sports/Games Walking/Jogging/Running Art | n/a |
|---|-----|
| Education Sports/Games Wildlife/Plants Play formal / informal Social | n/a |
| Events Local Agricultural Shows Music Events Tournaments / leagues | n/a |

| Visual Amenity Views within the site Views out of the site Open space provides a beneficial setting | Good views across the bay |
|--|---------------------------|
| BiodiversityPlanted areasNatural areas | n/a |
| Cultural/Historical Within the site View out of the site Open space provides a beneficial setting | n/a |

Usage:

| User Group: | | | Χ | Comments |
|-----------------------|---|------------|-----------|--------------------------|
| Children | | | | Space doesn't look used. |
| Teenager/ Young Adult | | | | |
| Adults | | | | |
| Families | | | | |
| Elderly | | | | |
| When space is used: | X | Comments | | I |
| Morning | | Space does | sn't look | used. |
| Afternoon | | - | | |
| Evening | | _ | | |
| Seasonal Use: | X | Comments | | |
| Spring | | Space doe | sn't look | used. |
| Summer | | _ | | |
| Autumn | | _ | | |
| Winter | | | | |
| 1 | | | | |

Site Scoring – Quality Assessment

Scoring System:

| 4- Excellent | 3. Good condition | 2. Fair condition, | 1. Poor condition, | 0. Not fit for |
|-------------------|----------------------|--------------------|--------------------|----------------------|
| condition, no | no immediate | minor maintenance | immediate | purpose/unsafe, |
| improvement | improvements. | required. See | maintenance | major action |
| necessary. Review | Review in 5yrs time. | actions. | required. See | required before use. |
| in 10yrs time. | | | actions. | See actions |
| | | | | immediately. |

| Accessible and well connected | Score | Comment | Potential Action |
|---|-------|---|---|
| Well located, close to community | 3 | On edge of settlement boundary | None required. |
| Disabled access | 1 | Currently grass so would pose difficulty in wet weather. | Creating paths. |
| Quality Paths, fit for purpose | 0 | No paths. | Creating paths. |
| Accessible entrances in the right places | n/a | Open access | None required. |
| Connected to path network/ core path | n/a | Not relevant. | None required. |
| Good signage | 2 | Signage for the health centre | None required currently |
| | | | |
| Attractive and Appealing | Score | | Potential Action |
| Attractive with positive image | 3 | Limited noise but located next to a quiet road, very little evidence of litter or vandalism. | None required. |
| Quality materials used | n/a | Not relevant. | None required. |
| Quality furniture Bins Cycle stands Seating | 0 | No furniture. | Seating could be a good addition for people waiting to pick up patients or to relax in the space. |
| Quality equipment | n/a | None required. | None required. |
| Provide built facilities in clean, safe and usable condition | 4 | Health centre well maintained. | None required. |
| Contains attractive plants and landscape elements | 0 | Only grass. | Include more planting. |
| landscape elements | 3 | Grass cut well, very few | None required. |

| Bio diverse supporting ecological networks | Score | Comment | Potential Action |
|---|-------|--|--|
| Contribute positively to biodiversity (habitats and species) | 0 | Opportunity to support biodiversity not taken. | Include planting on site. |
| Contribute positively to landscape setting | 1 | Imbalance between uses. | Planting could create better balance between natural and amenity uses. |
| Connect with wider green networks | 3 | Integrated well into wider green networks. | None required. |
| Promote activity, health and well being | Score | Comment | Potential Action |
| Provide diverse play, sport and recreational facilities | n/a | Not relevant. | None required. |
| Provide places for social interaction | 2 | Some social interaction. | Seating and planting could create more opportunity for social interaction. |
| Contains high quality appropriate and carefully sited facilities to meet user needs | 3 | Good facilities sited appropriately for most users. | None required. |
| Community benefits | Score | Comment | Potential Action |
| Safe and welcoming | 4 | No areas of poor visibility or entrapment points. | None required. |
| Appropriate lighting levels | n/a | None required. | None required. |
| Provide good routes to wider community facilities | 2 | Not connected to designated routes but quiet roads. | None required. |
| Sense of local identity and place | 2 | Small sense of local identity and place through view to surrounding area. | Site could be developed into a garden to give a local identity and place. |
| Opportunities for community involvement in management | 0 | No community involvement. | Community involvement could reduce maintenance costs. |

Additional Comments:

The space is quite large and could potentially be good garden space for people using the health centre and the wider community. This would give the centre a nice setting and help people to relax and hopefully improve their health and wellbeing.

Open Space Survey Form

Site Description

| Open Space: St Colm's Play Park | | | yed by: Charlotte Slater |
|---------------------------------|---------------------|--|--------------------------|
| Ownership: Public | Managed by: Council | | Area: Longhope |

Type of open space:

| 6.1 Public Parks and Gardens | | 6.6 Green Corridors | |
|---|---|--|--|
| 6.2 Private Gardens or Grounds | | 6.7 Natural/Semi-Natural Greenspace | |
| 6.3 Amenity Greenspace | | 6.8 Other Functional Greenspace | |
| 6.4 Playspace for Children and Teenagers | X | 6.9 Civic Space | |
| 6.5 Sports Areas | | 6.10 Other Open Space | |

Description:

| Description: | |
|--------------------------------------|-------------------|
| Play area within housing area | |
| Boundary Features | Wooden fence |
| WallFence | |
| Planting | |
| Landscape feature | |
| Surfacing | Grass and matting |
| • Hard | 5 |
| Soft | |
| Landscaping/natural | Only grass |
| features | |
| Planting / vegetation / habitat | |
| Geology Water bedy | |
| Water body | |

| Other built features Club House Maintenance shed Play Equipment | Play equipment- swings, roundabout etc. |
|--|--|
| Facilities Sports grounds Toilets/ Changing room Slipway Furniture Bins / Dog waste disposal | Benches and bins |
| Access/entrances Open Access Gates (type) Stiles | Kissing gates |
| Paths Gravel Sealed Informal / desire lines | Concrete path |
| Car Parking Within the open spaces In close proximity None | Residential parking close by. |
| Signage Welcome Regulatory Informative / interpretation | Sign from bottom of main road up to the space. |

Open Space Function:

| Recreation Sports/Games Walking/Jogging/Running Art | games |
|---|---------------|
| Education Sports/Games Wildlife/Plants Play formal / informal Social | Games, social |
| Events Local Agricultural Shows Music Events Tournaments / leagues | n/a |

| Visual Amenity Views within the site Views out of the site Open space provides a beneficial setting | Great views out of site. |
|--|--------------------------|
| BiodiversityPlanted areasNatural areas | n/a |
| Cultural/Historical Within the site View out of the site Open space provides a beneficial setting | n/a |

Usage:

| Usage: | | | | |
|-----------------------|---|-----------|--------|--------------------|
| User Group: | | | X | Comments |
| Children | | | Х | |
| Teenager/ Young Adult | | | Х | - |
| Adults | | | | - |
| Families | | | Х | - |
| Elderly | | | | - |
| When space is used: | X | Comments | | 1 |
| Morning | Х | Depending | on wea | ther/ time of year |
| | | | | |
| Afternoon | Х | | | |
| Evening | X | - | | |
| Seasonal Use: | X | Comments | | |
| Spring | Х | Depending | on wea | ther |
| Summer | X | _ | | |
| Autumn | X | - | | |
| Winter | X | - | | |
| | | | | |

Site Scoring – Quality Assessment

Scoring System:

| 4- Excellent | 3. Good condition | 2. Fair condition, | 1. Poor condition, | 0. Not fit for |
|-------------------|----------------------|--------------------|--------------------|----------------------|
| condition, no | no immediate | minor maintenance | immediate | purpose/unsafe, |
| improvement | improvements. | required. See | maintenance | major action |
| necessary. Review | Review in 5yrs time. | actions. | required. See | required before use. |
| in 10yrs time. | | | actions. | See actions |
| - | | | | immediately. |

| Score | Comment | Potential Action |
|-------|---|--|
| 4 | In the heart of housing area | None required. |
| | Complete wheelchair access. | None required. |
| | Suitable materials used. | None required currently. |
| 3 | Entry points in a good location and accessible. | None required. |
| 4 | Clearly defined paths to and through the site. | None required. |
| 3 | Sign from road to space. | None required. |
| 0 | 0 | DeterrichAstien |
| | | Potential Action |
| 3 | Limited noise but located away from roads, very little evidence of litter or vandalism. | None required. |
| 2 | Suitable materials used. | None required currently. |
| 2 | Seating and bins in average condition. | None required currently |
| 2 | Equipment and surface in reasonable condition, potential improvements needed in the future. | None required. |
| n/a | Not relevant. | None required. |
| 0 | No planting in space. | Including planting would improve site. |
| 3 | Grass cleanly cut, very | None required. |
| | 4 3 2 3 4 3 Score 3 Score 3 2 2 2 2 2 2 2 1 2 | 4 In the heart of housing area 3 Complete wheelchair access. 2 Suitable materials used. 3 Entry points in a good location and accessible. 4 Clearly defined paths to and through the site. 3 Sign from road to space. 3 Limited noise but located away from roads, very little evidence of litter or vandalism. 2 Suitable materials used. 2 Seating and bins in average condition. 2 Seating and bins in average condition. 2 Equipment and surface in reasonable condition, potential improvements needed in the future. n/a Not relevant. 0 No planting in space. |

| Bio diverse supporting ecological networks | Score | Comment | Potential Action |
|---|-------|--|---|
| Contribute positively to biodiversity (habitats and species) | 0 | Opportunity to support biodiversity not taken. | Including planting in the space could increase biodiversity. |
| Contribute positively to landscape setting | 1 | Imbalance between uses. | Planting would create better balance for nature and amenity. |
| Connect with wider green networks | 2 | Connected in part, could be improved. | Planting would help integrate space better. |
| Promote activity, health and well being | Score | Comment | Potential Action |
| Provide diverse play, sport and recreational facilities | 2 | Fair amount of activities but more could be provided. | Creating a space for more than one age group could be beneficial. |
| Provide places for social interaction | 3 | Good opportunity for social interaction. | None required. |
| Contains high quality appropriate and carefully sited facilities to meet user needs | n/a | Not relevant. | None required. |
| Community benefits | Score | Comment | Potential Action |
| Safe and welcoming | 4 | No areas of poor visibility or entrapment points. | None required. |
| Appropriate lighting levels | n/a | None required could create unwanted light pollution. | None required. |
| Provide good routes to wider community facilities | 4 | Well connected to designated routes and public transport. | None required. |
| Sense of local identity and place | 2 | Small sense of local identity through views to surrounding area. | Planting or public art could give space identity. |
| Opportunities for community involvement in management | 0 | No community involvement. | Community involvement could reduce maintenance costs. |

Additional Comments:

I like how people have gates from their back gardens straight into the space but the space itself lacks any character. Some planting or a piece of public art could give it some identity.

Open Space Survey Form

Site Description

| Open Space: St Colm's Quadrant | | Surve | yed by: Charlotte Slater |
|--------------------------------|---------------------------------------|-------|--------------------------|
| Ownership: Public | Ownership: Public Managed by: Council | | Area: Longhope |

Type of open space:

| 6.1 Public Parks and Gardens | | 6.6 Green Corridors | |
|---|---|--|--|
| 6.2 Private Gardens or Grounds | | 6.7 Natural/Semi-Natural Greenspace | |
| 6.3 Amenity Greenspace | Х | 6.8 Other Functional Greenspace | |
| 6.4 Playspace for Children and Teenagers | | 6.9 Civic Space | |
| 6.5 Sports Areas | | 6.10 Other Open Space | |

Description:

| Area of grass in front of housi | ng area. | |
|--|---------------|--|
| Boundary Features Wall Fence Planting Landscape feature | Concrete wall | |
| Surfacing Hard Soft | Grass | |
| Landscaping/natural features • Planting / vegetation / habitat • Geology • Water body | Some shrubs. | |

| Other built features Club House Maintenance shed Play Equipment | n/a |
|--|------------------------------------|
| Facilities Sports grounds Toilets/ Changing room Slipway Furniture Bins / Dog waste disposal | n/a |
| Access/entrances Open Access Gates (type) Stiles | Open access |
| Paths Gravel Sealed Informal / desire lines | Concrete/ tarmac |
| Car Parking Within the open spaces In close proximity None | Residential parking behind housing |
| Signage Welcome Regulatory Informative / interpretation | n/a |

Open Space Function:

| Recreation • Sports/Games • Walking/Jogging/Running • Art | n/a |
|---|-----|
| Education Sports/Games Wildlife/Plants Play formal / informal Social | n/a |
| Events Local Agricultural Shows Music Events Tournaments / leagues | n/a |

| Visual Amenity Views within the site Views out of the site Open space provides a beneficial setting | Views down to the pier. |
|--|-------------------------|
| BiodiversityPlanted areasNatural areas | Some shrub planting |
| Cultural/Historical Within the site View out of the site Open space provides a beneficial setting | n/a |

Usage:

| User Group: | | | X | Comments |
|-----------------------|---|----------|---|--|
| Children | | | | Used mainly to connect housing to pier |
| Teenager/ Young Adult | | | | |
| Adults | | | | |
| Families | | | | |
| Elderly | | | | |
| When space is used: | Χ | Comments | I | |
| Morning | | | | |
| Afternoon | | _ | | |
| | | | | |
| Evening | | - | | |
| | | | | |
| Seasonal Use: | Χ | Comments | | |
| Spring | | | | |
| Summer | | _ | | |
| | | _ | | |
| Autumn | | | | |
| Winter | | 1 | | |
| | | | | |

Site Scoring – Quality Assessment

Scoring System:

| 4- Excellent | 3. Good condition | 2. Fair condition, | 1. Poor condition, | 0. Not fit for |
|-------------------|----------------------|--------------------|--------------------|----------------------|
| condition, no | no immediate | minor maintenance | immediate | purpose/unsafe, |
| improvement | improvements. | required. See | maintenance | major action |
| necessary. Review | Review in 5yrs time. | actions. | required. See | required before use. |
| in 10yrs time. | | | actions. | See actions |
| - | | | | immediately. |

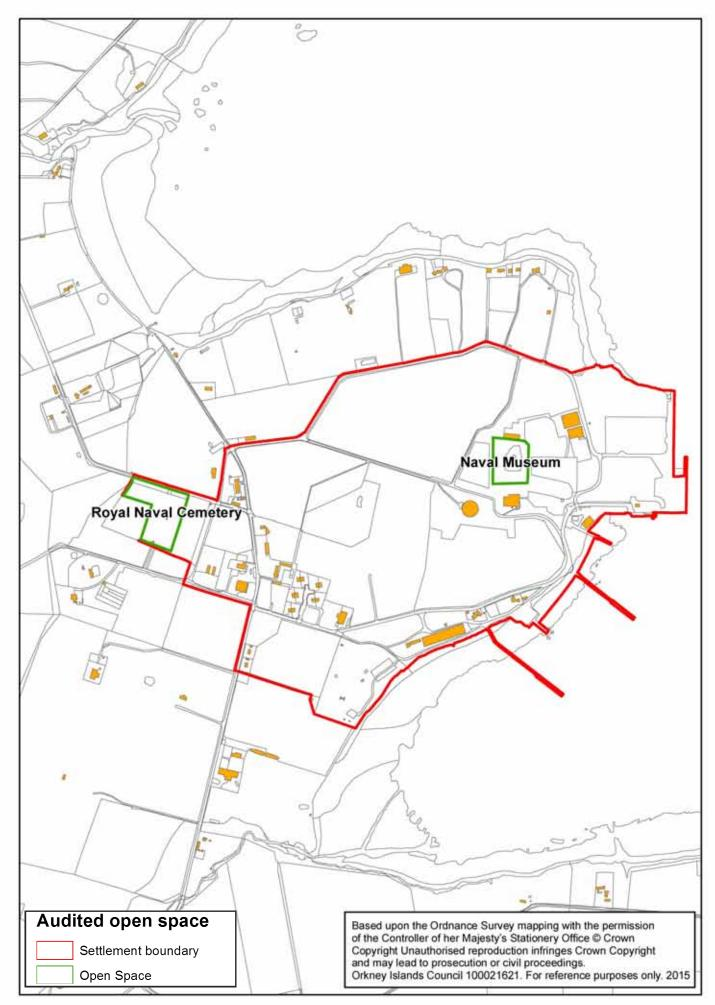
| Accessible and well connected | Score | Comment | Potential Action |
|--|-------|---|--|
| Well located, close to community | 4 | In front of housing area. | None required |
| Disabled access | 3 | Good wheelchair access. | None required |
| Quality Paths, fit for purpose | 3 | Paths generally good. | None required |
| Accessible entrances in the right places | n/a | Open access. | None required |
| Connected to path network/ core path | 2 | Paths within site, quiet roads. | None required |
| Good signage | n/a | Not relevant. | None required |
| | | | |
| Attractive and Appealing | Score | Comment | Potential Action |
| Attractive with positive image | 3 | Limited noise located next to a quiet road, very little evidence of litter or vandalism. | None required |
| Quality materials used | 2 | Suitable materials used. | None required currently |
| Quality furniture • Bins • Cycle stands • Seating | 0 | No furniture and space would benefit from it. | Seating could be included in the site. |
| Quality equipment | n/a | None required | None required |
| Provide built facilities in clean, safe and usable condition | n/a | Not relevant | None required |
| Contains attractive plants and landscape elements | 2 | Some variety of planting but could be improved. | Including more planting on site could give space some character. |
| Well maintained (natural features) | 3 | Grass cleanly cut. | None required |

| Bio diverse supporting ecological networks | Score | Comment | Potential Action |
|---|-------|--|---|
| Contribute positively to biodiversity (habitats and species) | 2 | Vegetation mainly for informal amenity in adequate condition. | More variety of planting could increase biodiversity. |
| Contribute positively to landscape setting | 2 | Adequate relationship. | None required |
| Connect with wider green networks | 3 | Integrated well into the wider green network | None required |
| Promote activity, health and well being | Score | Comment | Potential Action |
| Provide diverse play, sport and recreational facilities | n/a | Site too steep for recreational use. | None required |
| Provide places for social interaction | 1 | Layout of space prevents much social interaction. | Not much that can be done. |
| Contains high quality appropriate and carefully sited facilities to meet user needs | n/a | Not relevant. | None required |
| Community benefits | Score | Comment | Potential Action |
| Safe and welcoming | | No areas of poor visibility or entrapment points. | None required |
| Appropriate lighting levels | 2 | Lighting along paths through site. | None required |
| Provide good routes to wider community facilities | 3 | Not connected to designated routes but quiet roads. Bus stop on site. | None required |
| Sense of local identity and place | 2 | Sense of local identity and place through views to the surrounding area | Incorporating more planting or public art could give space some identity. |
| Opportunities for community involvement in management | 0 | No community involvement. | Community involvement could reduce maintenance costs. |

Additional Comments:

More of a "transition" space used to connect housing down to the pier and local shop. More planting and maybe some sating could be potential actions to create an interesting space.

Lyness



| | Overall Overall | score % | 80 | | | 85 | | |
|--------|----------------------------|--------------|-----------------------------------|-----------|-------------|------------------------|----------------|------------|
| | Overall | score | 75 81 48/60 | | | 50 83 58/68 | | |
| | % | CB | 81 | | | 83 | | |
| | akdown | ΡA | 75 | | | 50 | | |
| | ria brea | BD | 83 | | | 83 | | |
| | Score criteria breakdown % | AWC AA BD PA | 88 83 | | | 96 83 | | |
| | Scc | AWC | 67 | | | 81 | | |
| | Sub Category | | 6.72 Open Semi- | natural | | 6.83 Cemetery | | |
| | PAN65 Typology | | 6.7 Natural/Semi- 6.72 Open Semi- | natural | Greenspace | 6.8 Other | Functional | Greenspace |
| | Management | | Scapa Flow | Landscape | Partnership | Commonwealth 6.8 Other | War Grave | Commission |
| | Name of Site | | Lyness Naval | Museum | | Lyness Royal | Naval Cemetery | |
| Lyness | Reference | | LY01 | | | LY02 | | |

Score criteria key: AWC - Accessible and well connected; AA- Attractive and appealing; BD- Bio diverse supporting ecological networks; PA- Promote activity, health and wellbeing; and CB- Community benefits.

Open Space Survey Form

Site Description

| Open Space: Lyness Naval War Museum | | Surve | yed by: Charlotte Slater |
|-------------------------------------|---|-------|--------------------------|
| | Managed by: Scapa F Landscape Partnershi | | Area: Lyness |

Type of open space:

| 6.1 Public Parks and Gardens | 6.6 Green Corridors | |
|---|--|---|
| 6.2 Private Gardens or Grounds | 6.7 Natural/Semi-Natural Greenspace | Х |
| 6.3 Amenity Greenspace | 6.8 Other Functional Greenspace | |
| 6.4 Playspace for Children and Teenagers | 6.9 Civic Space | |
| 6.5 Sports Areas | 6.10 Other Open Space | |

Description:

| Description: | |
|---|-----------------------------------|
| Disused quarry turned into a | pond area. |
| Boundary Features | Steep sides |
| • Wall | |
| FencePlanting | |
| Landscape feature | |
| Surfacing | Grass |
| • Hard | |
| • Soft | |
| Landscaping/natural | Mixed trees and shrubs, deep pond |
| features | |
| Planting / vegetation / habitatGeology | |
| GeologyWater body | |
| - 114101 5049 | |

| Other built features Club House Maintenance shed Play Equipment | Romney hut and railway track |
|--|------------------------------|
| Facilities Sports grounds Toilets/ Changing room Slipway Furniture Bins / Dog waste disposal | Seating |
| Access/entrances Open Access Gates (type) Stiles | Open access. |
| Paths Gravel Sealed Informal / desire lines | Informal |
| Car Parking Within the open spaces In close proximity None | In front of museum. |
| Signage Welcome Regulatory Informative / interpretation | n/a |

Open Space Function:

| Recreation Sports/Games Walking/Jogging/Running Art | Walking |
|---|------------------------------|
| Education Sports/Games Wildlife/Plants Play formal / informal Social | Wildlife, historical, social |
| Events Local Agricultural Shows Music Events Tournaments / leagues | n/a |

| Visual Amenity Views within the site Views out of the site Open space provides a beneficial setting | Good visual amenity within site. |
|--|--------------------------------------|
| BiodiversityPlanted areasNatural areas | Tree planting and water plants. |
| Cultural/Historical Within the site View out of the site Open space provides a beneficial setting | Significance during both world wars. |

Usage:

| Usage: | | 1 | 1- |
|-----------------------|---|-------------------|------------------------------|
| User Group: | | X | Comments |
| Children | | X | Used by all user groups. |
| Teenager/ Young Adult | | X | _ |
| Adults | | X | _ |
| Families | | X | _ |
| Elderly | | X | _ |
| When space is used: | Χ | Comments | |
| Morning | Х | Mainly during the | day |
| Afternoon | X | _ | |
| | | | |
| Evening | | | |
| Seasonal Use: | X | Comments | |
| Spring | Х | Most during sumn | ner when the museum is open. |
| Summer | X | - | |
| Autumn | X | - | |
| | | | |

Site Scoring – Quality Assessment

Scoring System:

| 4- Excellent | 3. Good condition | 2. Fair condition, | 1. Poor condition, | 0. Not fit for |
|-------------------|----------------------|--------------------|--------------------|----------------------|
| condition, no | no immediate | minor maintenance | immediate | purpose/unsafe, |
| improvement | improvements. | required. See | maintenance | major action |
| necessary. Review | Review in 5yrs time. | actions. | required. See | required before use. |
| in 10yrs time. | | | actions. | See actions |
| - | | | | immediately. |

| Accessible and well connected | Score | Comment | Potential Action | |
|---|-------|--|------------------|--|
| Well located, close to community | 4 | Close to the museum. | None required. | |
| Disabled access | 2 | Could be tricky in wet weather. | None required. | |
| Quality Paths, fit for purpose | 2 | Suitable materials. | None required. | |
| Accessible entrances in the right places | n/a | Open access. | None required. | |
| Connected to path network/ core path | n/a | Not relevant. | None required. | |
| Good signage | n/a | Not relevant. | None required. | |
| | | | | |
| Attractive and Appealing | Score | Comment | Potential Action | |
| Attractive with positive image | 4 | No noise, very peaceful. No litter or vandalism. | None required. | |
| Quality materials used | n/a | Not relevant. | None required. | |
| Quality furniture Bins Cycle stands Seating | 3 | Seating in good condition. | None required. | |
| Quality equipment | n/a | Not relevant | None required. | |
| Provide built facilities in clean, safe and usable condition | n/a | Not relevant. | None required. | |
| Contains attractive plants and landscape elements | 4 | Planting is varied and appealing and contributes to the overall quality of the space. | None required. | |
| Well maintained (natural features) | 3 | Planting well maintained, grass cleanly cut. | None required. | |
| | | | | |

| Bio diverse supporting ecological networks | Score | Comment | Potential Action |
|---|-------|---|------------------|
| Contribute positively to biodiversity (habitats and species) | 3 | Good example of a semi- natural space. | None required. |
| Contribute positively to landscape setting | 3 | Good balance between elements. | None required. |
| Connect with wider green networks | 4 | Integrated very well into wider green network. | None required. |
| Promote activity, health and well being | Score | Comment | Potential Action |
| Provide diverse play, sport and recreational facilities | n/a | Not relevant. | None required. |
| Provide places for social interaction | 3 | Good opportunity for social interaction | None required. |
| Contains high quality appropriate and carefully sited facilities to meet user needs | n/a | Not relevant. | None required. |
| Community benefits | Score | Comment | Potential Action |
| Safe and welcoming | 4 | No areas of poor visibility or entrapment points. | None required. |
| Appropriate lighting levels | n/a | Could cause unwanted light pollution. | None required. |
| Provide good routes to wider community facilities | 2 | Not connected to designated routes but quiet roads. | None required. |
| Sense of local identity and place | 4 | Clear sense of local identity and place. | None required. |
| Opportunities for community involvement in management | 3 | Active community involvement. | None required. |

Additional Comments:

Really peaceful spot, more variety of planting could be included but not essential.

Open Space Survey Form

Site Description

| Open Space: Lyness Royal | Naval Cemetery | Surve | yed by: Charlotte Slater |
|--------------------------|---|-------|--------------------------|
| | Managed by: Commonwealth War G Commission | | Area: Lyness |

Type of open space:

| 6.1 Public Parks and Gardens | 6.6 Green Corridors | |
|---|--|---|
| 6.2 Private Gardens or Grounds | 6.7 Natural/Semi-Natural Greenspace | |
| 6.3 Amenity Greenspace | 6.8 Other Functional Greenspace | Х |
| 6.4 Playspace for Children and Teenagers | 6.9 Civic Space | |
| 6.5 Sports Areas | 6.10 Other Open Space | |

Description: Cemetery containing graves from both World Wars.



| Boundary Features Wall Fence Planting Landscape feature | Stone wall. |
|--|-------------|
| Surfacing • Hard • Soft | Grass |
| Landscaping/natural features • Planting / vegetation / habitat • Geology • Water body | Planting |

| Other built features Club House Maintenance shed Play Equipment | Small shelters? |
|--|----------------------------|
| Facilities Sports grounds Toilets/ Changing room Slipway Furniture Bins / Dog waste disposal | Some benches |
| Access/entrances Open Access Gates (type) Stiles | Wooden gate |
| Paths Gravel Sealed Informal / desire lines | n/a |
| Car Parking Within the open spaces In close proximity None | Car parking outside space. |
| Signage Welcome Regulatory Informative / interpretation | Engraved into stone wall |

Open Space Function:

| Recreation • Sports/Games • Walking/Jogging/Running • Art | n/a |
|---|------------------|
| Education Sports/Games Wildlife/Plants Play formal / informal Social | Military history |
| Events Local Agricultural Shows Music Events Tournaments / leagues | Remembrance day |

| Visual Amenity Views within the site Views out of the site Open space provides a beneficial setting | Planting gives space good visual amenity. |
|--|--|
| BiodiversityPlanted areasNatural areas | Planted areas |
| Cultural/Historical Within the site View out of the site Open space provides a beneficial setting | Graveyard was built in 1915 as part of the Lyness base and contains graves of many different nationalities. |

Usage:

| Usage: | | 1 | |
|-----------------------|---|------------------|--|
| User Group: | | X | Comments |
| Children | | | Mainly people with an interest in military |
| Teenager/ Young Adult | | | history or looking for relatives |
| Adults | | X | |
| Families | | | _ |
| Elderly | | X | |
| When space is used: | X | Comments | |
| Morning | Х | Depending on tim | e of year |
| Afternoon | X | - | |
| Evening | X | - | |
| Seasonal Use: | X | Comments | |
| Spring | Х | Depending on the | e weather. |
| Summer | X | - | |
| Autumn | X | - | |
| | | 1 | |

Site Scoring – Quality Assessment

Scoring System:

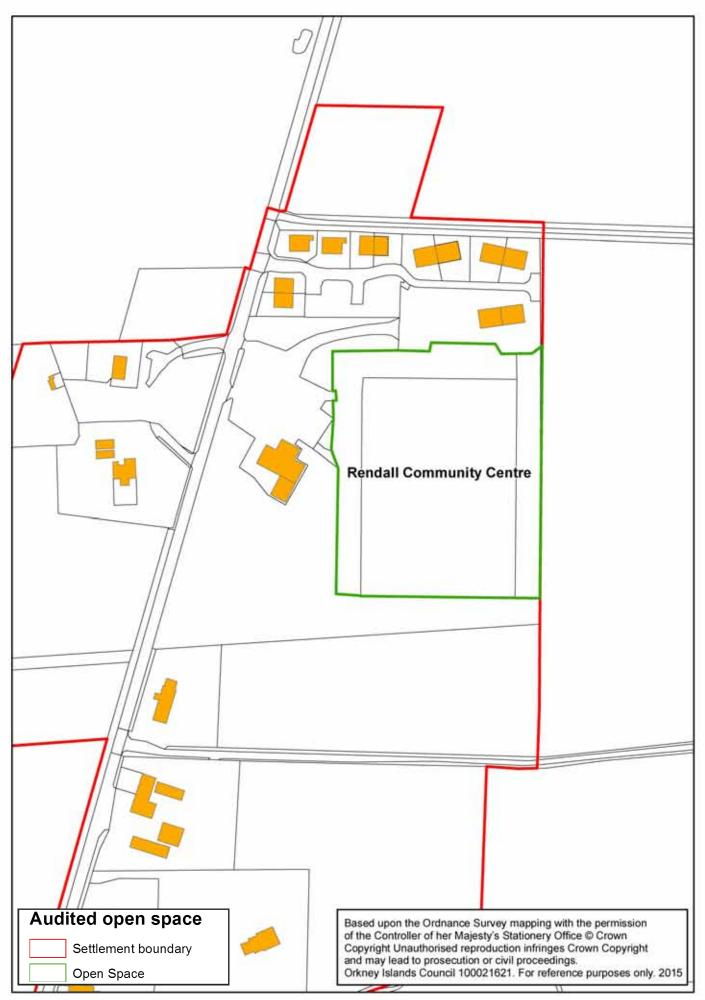
| 4- Excellent | 3. Good condition | 2. Fair condition, | 1. Poor condition, | 0. Not fit for |
|-------------------|----------------------|--------------------|--------------------|----------------------|
| condition, no | no immediate | minor maintenance | immediate | purpose/unsafe, |
| improvement | improvements. | required. See | maintenance | major action |
| necessary. Review | Review in 5yrs time. | actions. | required. See | required before use. |
| in 10yrs time. | | | actions. | See actions |
| | | | | immediately. |

| Accessible and well connected | Score | Comment | Potential Action |
|---|-------|---|--------------------------|
| Well located, close to community | 3 | Bus criteria less applicable on isles. Within buffer zone. | None required. |
| Disabled access | 3 | Complete wheelchair access, grass could pose difficult in wet weather. | None required currently. |
| Quality Paths, fit for purpose | n/a | Not relevant. | None required. |
| Accessible entrances in the right places | 4 | Entry point well placed and accessible. In good condition | None required. |
| Connected to path network/ core path | n/a | Not relevant. | None required. |
| Good signage | 3 | Some information available. | None required. |
| Attractive and Appealing | Score | Comment | Potential Action |
| Attractive with positive image | 3 | Limited noise, located next to a quiet road. | None required. |
| Quality materials used | 4 | Excellent quality materials used and maintained to a high standard. | None required. |
| Quality furniture Bins Cycle stands Seating | 4 | Seating in good condition. | None required. |
| Quality equipment | n/a | Not relevant. | None required. |
| Provide built facilities in clean, safe and usable condition | 4 | Shelters well maintained. | None required. |
| Contains attractive plants and landscape elements | 4 | Planting is varied, appealing and contributes to the overall quality of the space. | None required. |
| Well maintained (natural features) | 4 | Planting very well maintained, grass cleanly cut. | None required. |

| Bio diverse supporting ecological networks | Score | Comment | Potential Action |
|---|-------|---|------------------|
| Contribute positively to biodiversity (habitats and species) | 3 | Vegetation actively managed for formal amenity. | None required. |
| Contribute positively to landscape setting | 3 | Good balance between elements. | None required. |
| Connect with wider green networks | 4 | Integrated into the wider green network very well. | None required. |
| Promote activity, health and well being | Score | Comment | Potential Action |
| Provide diverse play, sport and recreational facilities | n/a | Not relevant. | None required. |
| Provide places for social interaction | 2 | Some social interaction. | None required. |
| Contains high quality appropriate and carefully sited facilities to meet user needs | n/a | Not relevant. | None required. |
| Community benefits | Score | Comment | Potential Action |
| Safe and welcoming | 4 | No areas of poor visibility or entrapment points. | None required. |
| Appropriate lighting levels | n/a | Not appropriate for site. | None required. |
| Provide good routes to wider community facilities | 2 | Not connected to designated routes but quiet roads. | None required. |
| Sense of local identity and place | 4 | Clear sense of local identity and place on site. | None required. |
| Opportunities for community involvement in management | n/a | Not relevant currently | None required. |

Additional Comments:





| Reference Na | | | | | | | | | | | |
|--------------|-------------|-------------|--|--|-----|-----------|----------------------------|-------|----|-----------------|------------|
| | ame of Site | Management | Name of Site Management PAN65 Typology | Sub Category | Sci | ore crite | Score criteria breakdown % | kdown | | Overall Overall | Overall |
| | | | | | AWC | АА | AWC AA BD PA CB | РА | B | score | score % |
| LR01 Rendall | Jall | Community | 6.5 Sports Areas | 6.51 Playing Fields 63 58 58 67 75 43/72 | 63 | 58 | 58 | 67 | 75 | 43/72 | 09 |
| Com | Community | Association | 6.7 Natural/ | 6.72 Open semi- | | | | | | | |
| Centre | re | | Semi-natural | natural | | | | | | | |
| | | | Greenspace | | | | | | | | |

Score criteria key: AWC - Accessible and well connected; AA- Attractive and appealing; BD- Bio diverse supporting ecological networks; PA- Promote activity, health and wellbeing; and CB- Community benefits.

Open Space Survey Form

Site Description

| Open Space: Rendall Community Centre | | | Surveyed by: Charlotte Slater | |
|--------------------------------------|-----------------------------------|------|-------------------------------|--|
| • | Managed by: Commun Association | nity | Area: Lyron | |

Type of open space:

| 6.1 Public Parks and Gardens | | 6.6 Green Corridors | |
|---|--|---------------------------------|---|
| 6.2 Private Gardens or Grounds | 6.7 Natural/Semi-Natural Greenspace | | Х |
| 6.3 Amenity Greenspace | | 6.8 Other Functional Greenspace | |
| 6.4 Playspace for Children and Teenagers | | 6.9 Civic Space | |
| 6.5 Sports Areas | Х | 6.10 Other Open Space | |

Description:

| Description: | |
|--|-------------------------|
| New football pitch at the Rend | |
| Community Centre and a sem | 1 natural area. |
| Boundary Features Wall Fence Planting Landscape feature | n/a |
| Surfacing • Hard • Soft | Grass, heather |
| Landscaping/natural features • Planting / vegetation / habitat • Geology • Water body | Tree planting, heather. |

| Other built features Club House Maintenance shed Play Equipment | Community centre |
|--|--------------------------|
| Facilities Sports grounds Toilets/ Changing room Slipway Furniture Bins / Dog waste disposal | Football pitch |
| Access/entrances Open Access Gates (type) Stiles | Open access |
| Paths Gravel Sealed Informal / desire lines | n/a |
| Car Parking Within the open spaces In close proximity None | Next to community centre |
| Signage Welcome Regulatory Informative / interpretation | n/a |

Open Space Function:

| Recreation Sports/Games Walking/Jogging/Running Art | Football/ games |
|---|--|
| Education Sports/Games Wildlife/Plants Play formal / informal Social | Football/ games, social, wildlife/ plants. |
| Events Local Agricultural Shows Music Events Tournaments / leagues | n/a |

| Visual Amenity Views within the site Views out of the site Open space provides a beneficial setting | View out to surrounding country side. |
|--|---------------------------------------|
| BiodiversityPlanted areasNatural areas | Tree planting, heather. |
| Cultural/Historical Within the site View out of the site Open space provides a beneficial setting | n/a |

Usage:

| Usage: | | | i- |
|-----------------------|---|--------------------|--------------------------|
| User Group: | | X | Comments |
| Children | | X | Used by all user groups. |
| Teenager/ Young Adult | | X | — |
| Adults | | X | - |
| Families | | X | |
| Elderly | | X | |
| When space is used: | X | Comments | |
| Morning | | Mainly used in the | e afternoon |
| <u> </u> | | _ | |
| Afternoon | X | | |
| Evening | | - | |
| Seasonal Use: | X | Comments | |
| Spring | | Mainly used in the | e summer. |
| Summer | X | _ | |
| Autumn | | - | |
| Winter | | - | |
| | | | |

Site Scoring – Quality Assessment

Scoring System:

| 4- Excellent | 3. Good condition | 2. Fair condition, | 1. Poor condition, | 0. Not fit for |
|-------------------|----------------------|--------------------|--------------------|----------------------|
| condition, no | no immediate | minor maintenance | immediate | purpose/unsafe, |
| improvement | improvements. | required. See | maintenance | major action |
| necessary. Review | Review in 5yrs time. | actions. | required. See | required before use. |
| in 10yrs time. | - | | actions. | See actions |
| - | | | | immediately. |

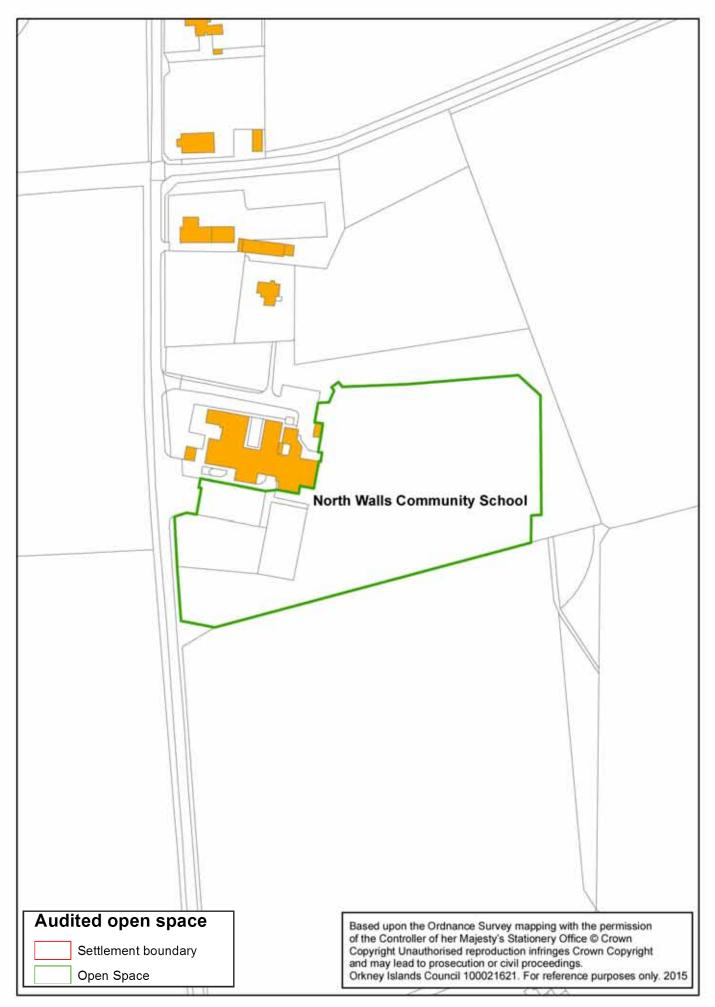
| Accessible and well connected | Score | Comment | Potential Action |
|---|-------|--|---|
| Well located, close to community | 3 | Good location for community. | None required. |
| Disabled access | 2 | Some wheel chair access. | None required currently. |
| Quality Paths, fit for purpose | n/a | None required. | None required. |
| Accessible entrances in the right places | n/a | Open access. | None required. |
| Connected to path network/ core path | n/a | Not relevant for a site in this location | None required. |
| Good signage | n/a | None required. | None required. |
| | | - | |
| Attractive and Appealing | Score | Comment | Potential Action |
| Attractive with positive image | 3 | Limited noise but quiet roads, very little evidence of litter/vandalism | None required. |
| Quality materials used | 3 | Good materials used, maintained to a good standard. | None required. |
| Quality furniture Bins Cycle stands Seating | 0 | No furniture. | Space would benefit for seating and bins. |
| Quality equipment | n/a | Not relevant | None required. |
| Provide built facilities in clean, safe and usable condition | 3 | Community centre in good condition. | None required. |
| Contains attractive plants and landscape elements | 2 | Some variety of planting but could be improved. | Add more planting to space. |
| Well maintained (natural features) | 3 | Maintained to a good standard. | None required. |
| | | | |

| Bio diverse supporting ecological networks | Score | Comment | Potential Action |
|---|-------|--|---|
| Contribute positively to biodiversity (habitats and species) | 2 | Some tree planting, semi-natural area in adequate condition. | Improve semi-natural area/ include planting around the pitch. |
| Contribute positively to landscape setting | 2 | Adequate relationship. | More planting could create a better balance. |
| Connect with wider green networks | 3 | Good connection to wider green network. | None required. |
| Promote activity, health and well being | Score | Comment | Potential Action |
| Provide diverse play, sport and recreational facilities | 2 | Fair amount of activities provided. | Could provide more but not essential. |
| Provide places for social interaction | 3 | Good opportunity for social interaction. | None required. |
| Contains high quality appropriate and carefully sited facilities to meet user needs | 3 | Good facilities appropriate for most users. | None required. |
| Community benefits | Score | Comment | Potential Action |
| Safe and welcoming | 4 | No areas of poor visibility or entrapment points. | None required. |
| Appropriate lighting levels | n/a | None required. | None required. |
| Provide good routes to wider community facilities | 2 | Not connected to designated routes but quiet roads. | None required. |
| Sense of local identity and place | 3 | Good sense of local identity and place on site and through views to surrounding area. | None required. |
| Opportunities for community involvement in management | ? | | |

Additional Comments:

New football pitch looks really well planned and executed, will be good for the community. The semi- natural area and tree planting just needs a bit more work and could be a nice recreational space.

North Walls Community School



| North Wall | s Community Schoo | l (not within near | North Walls Community School (not within nearest settlement boundary) | dary) | | | | | | | |
|------------|-------------------|--------------------|---|--------------------|-----|-----------|----------------------------|-------|----|-----------------|------------|
| Reference | Name of Site | Management | Management PAN65 Typology | Sub Category | SCI | ore crite | Score criteria breakdown % | kdown | % | Overall Overall | Overall |
| | | | | | AWC | AWC AA | BD | PA | CB | score | score % |
| NW01 | North Walls | Council | 6.2 Private | 6.22 Schools | 09 | 58 | 75 | 83 | 60 | 57/88 | 65 |
| | Community | | Gardens or | | | | | | | | |
| | School | | Grounds | | | | | | | | |
| | | | 6.4 Playspace for | 1 | | | | | | | |
| | | | Children and | | | | | | | | |
| | | | Teenagers | | | | | | | | |
| | | | 6.5 Sports Areas | 6.51 Playing Field | | | | | | | |
| | | | | 6.55 Other Sports | | | | | | | |

Score criteria key: AWC - Accessible and well connected; AA- Attractive and appealing; BD- Bio diverse supporting ecological networks; PA- Promote activity, health and wellbeing; and CB- Community benefits.

Open Space Survey Form

Site Description

| Open Space: North Walls Community School | | | yed by: Charlotte Slater |
|--|---------------------|--|--------------------------|
| Ownership: Public | Managed by: Council | | Area: Hoy |

Type of open space:

| 6.1 Public Parks and Gardens | | 6.6 Green Corridors | |
|---|---|--|--|
| 6.2 Private Gardens or Grounds | X | 6.7 Natural/Semi-Natural Greenspace | |
| 6.3 Amenity Greenspace | | 6.8 Other Functional Greenspace | |
| 6.4 Playspace for Children and Teenagers | X | 6.9 Civic Space | |
| 6.5 Sports Areas | Х | 6.10 Other Open Space | |

Description: Football pitch, outdoor sports court, dog agility course, tree planting and play areas.



| | the second of the second se |
|--|---|
| Boundary Features Wall Fence Planting Landscape feature | Wire fence, concrete block wall |
| Surfacing • Hard • Soft | Grass, tarmac |
| Landscaping/natural features • Planting / vegetation / habitat • Geology • Water body | Tree planting |

| Other built features Club House Maintenance shed Play Equipment | Play equipment, maintenance shed. |
|---|---|
| Facilities Sports grounds Toilets/ Changing room Slipway Furniture Bins / Dog waste disposal | Football pitch, all weather court for netball/basketball/ tennis/ football, seating, bins. |
| Access/entrances Open Access Gates (type) Stiles | Metal/ wooden gates. |
| Paths Gravel Sealed Informal / desire lines | Tarmac/ concrete |
| Car Parking Within the open spaces In close proximity None | Within space. |
| Signage Welcome Regulatory Informative / interpretation | Signs for school entrance. |

Open Space Function:

| Recreation Sports/Games Walking/Jogging/Running Art | Sports/games |
|---|---|
| Education Sports/Games Wildlife/Plants Play formal / informal Social | Sports/games, informal/formal play, social. |
| Events Local Agricultural Shows Music Events Tournaments / leagues | Football games. |

| Visual Amenity Views within the site Views out of the site Open space provides a beneficial setting | Views out of site. |
|--|--------------------|
| BiodiversityPlanted areasNatural areas | Tree planting |
| Cultural/Historical Within the site View out of the site Open space provides a beneficial setting | n/a |

Usage:

| User Group: | | | Χ | Comments |
|-----------------------|---|--------------|----------|---------------------|
| Children | | | Х | Main user children. |
| Teenager/ Young Adult | | | 1 | - |
| Adults | | | 1 | - |
| Families | | | Х | - |
| Elderly | | | <u> </u> | - |
| When space is used: | Χ | Comments | | |
| Morning | Х | Mainly durir | ng brea | ks |
| Afternoon | X | _ | | |
| Evening | | _ | | |
| Seasonal Use: | X | Comments | | |
| Spring | X | Depending | on the | weather. |
| Summer | X | - | | |
| Autumn | X | _ | | |
| Winter | X | - | | |
| | | | | |

Site Scoring – Quality Assessment

Scoring System:

| 4- Excellent | 3. Good condition | 2. Fair condition, | 1. Poor condition, | 0. Not fit for |
|-------------------|----------------------|--------------------|--------------------|----------------------|
| condition, no | no immediate | minor maintenance | immediate | purpose/unsafe, |
| improvement | improvements. | required. See | maintenance | major action |
| necessary. Review | Review in 5yrs time. | actions. | required. See | required before use. |
| in 10yrs time. | - | | actions. | See actions |
| | | | | immediately. |

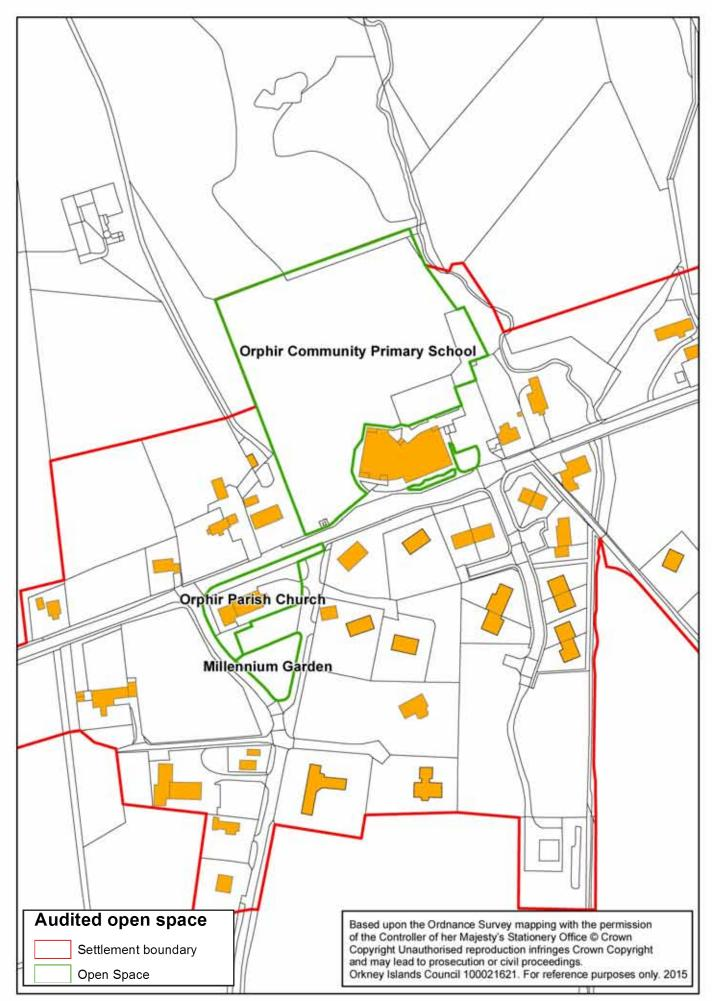
| Accessible and well connected | Score | Comment | Potential Action |
|--|-------|---|-------------------------------------|
| Well located, close to community | 1 | As outside settlement. Bus stop criteria not realistic on isle context. Located about half way between South Walls and Lyness. | None required. |
| Disabled access | 3 | Complete wheelchair access. | None required. |
| Quality Paths, fit for purpose | 3 | Paths generally very good. | None required. |
| Accessible entrances in the right places | 3 | Entry points in good locations, good condition and accessible | None required. |
| Connected to path network/ core path | n/a | Not relevant. | None required. |
| Good signage | 2 | Limited information available. | None required. |
| | | | |
| Attractive and Appealing | Score | Comment | Potential Action |
| Attractive with positive image | 3 | Close to a road but quiet area. | None required. |
| Quality materials used | 2 | Suitable materials used. | None required. |
| Quality furniture • Bins • Cycle stands • Seating | 3 | Numerous bins and seating in good condition. | None required. |
| Quality equipment | 2 | Surface and equipment in reasonable condition. | None required. |
| Provide built facilities in clean, safe and usable condition | n/a | Not relevant. | None required. |
| Contains attractive plants and landscape elements | 2 | Some variety of planting and landscape elements but could be improved. | Include more plants to give colour. |
| Well maintained (natural features) | 2 | Grass cleanly cut but trees over grown by grass/ weeds. | Maintenance on trees. |

| Bio diverse supporting ecological networks | Score | Comment | Potential Action |
|---|-------|--|---|
| Contribute positively to biodiversity (habitats and species) | 2 | Vegetation mainly for informal amenity. | Some maintenance required for the young trees. |
| Contribute positively to landscape setting | 3 | Good balance between elements. | None required. |
| Connect with wider green networks | 4 | Integrated well into wider green network. | None required. |
| Promote activity, health and well being | Score | Comment | Potential Action |
| Provide diverse play, sport and recreational facilities | 4 | Very good balance of activities for various user groups. | None required. |
| Provide places for social interaction | 3 | Good opportunity for social interaction | None required. |
| Contains high quality appropriate and carefully sited facilities to meet user needs | 3 | Good facilities sited appropriately for most users. | None required. |
| | Score | Comment | Potential Action |
| Community benefits | Score | | |
| Safe and welcoming | 4 | No areas of poor visibility or entrapment points. | None required. |
| Appropriate lighting levels | 2 | Lighting around car park. | None required currently |
| Provide good routes to wider community facilities | 2 | Not connected to designated routes but quiet roads. | None required. |
| Sense of local identity and place | 4 | Clear sense of local identity and place. | None required. |
| Opportunities for community involvement in management | 0 | No community involvement? | Community involvement could reduce maintenance costs. |

Additional Comments:

Totem pole and linked seating are quite fun and the multiple uses for the allweather court are a good idea. Trees need some work.

Orphir Village



| Orphir Village | age | | | | | | | | | | |
|----------------|----------------|------------|-------------------|--------------------|-----|-----------|----------------------------|-------|----|-------|------------|
| Reference | Name of Site | Management | PAN65 Typology | Sub Category | Sco | ore crite | Score criteria breakdown % | kdown | % | | Overall |
| | | | | | AWC | AA | BD | PA | B | Score | score % |
| OR01 | Millennium | Community | 6.1 Public Parks | - | 55 | 60 | 58 | 25 | 56 | 40/72 | 56 |
| | Garden | | and Gardens | | | | | | | | |
| OR02 | Orphir Parish | Private | 6.8 Other | 6.82 Churchyard | 63 | 55 | 33 | 50 | 75 | 39/68 | 57 |
| | Church | | Functional | | | | | | | | |
| | | | Greenspace | | | | | | | | |
| OR03 | Orphir | Council | 6.2 Private | 6.22 Schools | 62 | 63 | 75 | 75 | 70 | 66/92 | 72 |
| | Community | | Gardens or | | | | | | | | |
| | Primary School | | Grounds | | | | | | | | |
| | | | 6.4 Playspace for | ı | | | | | | | |
| | | | Children & | | | | | | | | |
| | | | Teenagers | | | | | | | | |
| | | | 6.5 Sports Area | 6.51 Playing Field | | | | | | | |
| | | | | | | | | | | | |

Score criteria key: AWC - Accessible and well connected; AA- Attractive and appealing; BD- Bio diverse supporting ecological networks; PA- Promote activity, health and wellbeing; and CB- Community benefits.

Open Space Survey Form

Site Description

| Open Space: Millennium Ga | pen Space: Millennium Garden | | Surveyed by: Charlotte Slater | |
|---------------------------|--------------------------------|------|-------------------------------|--|
| • | Managed by: Commur Council? | nity | Area: Orphir | |

Type of open space:

| 6.1 Public Parks and Gardens | X | 6.6 Green Corridors | |
|--------------------------------|---|---------------------------------|---|
| | ~ | | |
| 6.2 Private Gardens or Grounds | | 6.7 Natural/Semi-Natural | |
| | | Greenspace | |
| 6.3 Amenity Greenspace | | 6.8 Other Functional Greenspace | |
| 6.4 Playspace for Children and | | 6.9 Civic Space | |
| Teenagers | | | |
| 6.5 Sports Areas | | 6.10 Other Open Space | |
| | | | 1 |

Description:

| Area of shrubs and seating no | ext to the | |
|--|------------|--|
| Boundary Features Wall Fence Planting Landscape feature | None | |
| Surfacing • Hard • Soft | Grass | |
| Landscaping/natural features • Planting / vegetation / habitat • Geology • Water body | Shrubs | |

| Other built features Club House Maintenance shed Play Equipment | n/a |
|--|--------------------|
| Facilities Sports grounds Toilets/ Changing room Slipway Furniture Bins / Dog waste disposal | Seating |
| Access/entrances Open Access Gates (type) Stiles | Open access |
| Paths Gravel Sealed Informal / desire lines | Informal |
| Car Parking Within the open spaces In close proximity None | Next to the church |
| Signage Welcome Regulatory Informative / interpretation | n/a |

Open Space Function:

| Recreation Sports/Games Walking/Jogging/Running Art | Walking, art |
|---|--------------|
| Education Sports/Games Wildlife/Plants Play formal / informal Social | Social |
| Events Local Agricultural Shows Music Events Tournaments / leagues | n/a |

| Visual Amenity Views within the site Views out of the site Open space provides a beneficial setting | Not much visual amenity once in the site. |
|--|--|
| BiodiversityPlanted areasNatural areas | Planted shrubs. |
| Cultural/Historical Within the site View out of the site Open space provides a beneficial setting | Created to celebrate 2000 years since the birth of Christ. |

Usage:

| Usage: | | | | 1 |
|-----------------------|---|----------------|--------|-------------------------|
| User Group: | | | Χ | Comments |
| Children | | | | Used by adults/elderly. |
| Teenager/ Young Adult | | | | |
| Adults | | | Х | |
| Families | | | | |
| Elderly | | | Х | - |
| When space is used: | X | Comments | | |
| Morning | Х | Depends on th | ne tir | ne of year |
| | | _ | | |
| Afternoon | X | | | |
| Evening | X | - | | |
| Seasonal Use: | X | Comments | | |
| Spring | X | Could be a bit | muc | ddy in the winter. |
| Summer | X | - | | |
| Autumn | X | - | | |
| Winter | | - | | |
| | | | | |

Site Scoring – Quality Assessment

Scoring System:

| 4- Excellent | 3. Good condition | 2. Fair condition, | 1. Poor condition, | 0. Not fit for |
|-------------------|----------------------|--------------------|--------------------|----------------------|
| condition, no | no immediate | minor maintenance | immediate | purpose/unsafe, |
| improvement | improvements. | required. See | maintenance | major action |
| necessary. Review | Review in 5yrs time. | actions. | required. See | required before use. |
| in 10yrs time. | - | | actions. | See actions |
| | | | | immediately. |

| Accessible and well connected | Score | Comment | Potential Action | |
|--|-------|--|---|--|
| Well located, close to community | 4 | In the centre of the community. | None required. | |
| Disabled access | 2 | Some disabled access, could be difficult in wet weather. | Hard surface paths could be considered. | |
| Quality Paths, fit for purpose | 0 | Only informal paths. | Hard surface paths could be considered. | |
| Accessible entrances in the right places | 3 | Entry point in good location. | None required. | |
| Connected to path network/ core path | 2 | No paths but quiet roads. | None required. | |
| Good signage | n/a | No information needed. | None required. | |
| Attractive and Appealing | Score | Comment | Potential Action | |
| Attractive with positive image | 3 | Located next to quiet roads, very little evidence of litter/ vandalism. | None required. | |
| Quality materials used | 3 | Good quality materials used. | None required. | |
| Quality furniture • Bins • Cycle stands • Seating | 2 | Seating provided. | None required. | |
| Quality equipment | n/a | Not expected on site. | None required. | |
| Provide built facilities in clean, safe and usable condition | n/a | Not relevant. | None required. | |
| Contains attractive plants and landscape elements | 2 | Some variety of planting but very close together and high | Thin out shrubs. | |
| Well maintained (natural features) | 2 | Maintained to a good standard, some weeds. | Improved maintenance | |
| | | | | |

| Bio diverse supporting ecological networks | Score | Comment | Potential Action |
|---|-------|---|---|
| Contribute positively to biodiversity (habitats and species) | 2 | Mainly for formal amenity. | Contribute more to biodiversity. |
| Contribute positively to landscape setting | 2 | Adequate relationship | None required currently. |
| Connect with wider green networks | 3 | Good connection. | None required. |
| Promote activity, health and well being | Score | Comment | Potential Action |
| Provide diverse play, sport and recreational facilities | n/a | Not relevant. | None required. |
| Provide places for social interaction | 1 | Layout of space prevents much social interaction. | Thin out the shrubs. |
| Contains high quality appropriate and carefully sited facilities to meet user needs | n/a | Not relevant. | None required. |
| Community benefits | Score | Comment | Potential Action |
| Safe and welcoming | 2 | Some areas of poor visibility and entrapment points. | Thinning out shrubs and create wider paths. |
| Appropriate lighting levels | n/a | None required. | None required. |
| Provide good routes to wider community facilities | 2 | Not connected to designated routes but quiet roads. | None required. |
| Sense of local identity and place | 3 | Good sense of local identity on site. | None required. |
| Opportunities for community involvement in management | 2 | Some community involvement? | Could be improved? |

Additional Comments:

Space a bit claustrophobic for me, shrubs need to be thinned out slightly.

Open Space Survey Form

Site Description

| Open Space: Orphir Community Primary School | | | yed by: Charlotte Slater |
|---|---------------------------------------|--|--------------------------|
| Ownership: Public | Ownership: Public Managed by: Council | | |

Type of open space:

| 6.1 Public Parks and Gardens | | 6.6 Green Corridors | |
|---|---|--|--|
| 6.2 Private Gardens or Grounds | Х | 6.7 Natural/Semi-Natural Greenspace | |
| 6.3 Amenity Greenspace | | 6.8 Other Functional Greenspace | |
| 6.4 Playspace for Children and Teenagers | Х | 6.9 Civic Space | |
| 6.5 Sports Areas | Х | 6.10 Other Open Space | |

Description:

| Description: | |
|---|--|
| Playing fields, climbing wall, p tree planting around the prima | |
| Boundary Features Wall Fence Planting Landscape feature | Wire fence, concrete block wall |
| Surfacing Hard Soft | Grass, safety matting, tarmac and concrete |
| Landscaping/natural features • Planting / vegetation / habitat • Geology • Water body | Tree planting |

| Other built features Club House Maintenance shed Play Equipment | Maintenance shed, play equipment. |
|--|--|
| Facilities Sports grounds Toilets/ Changing room Slipway Furniture Bins / Dog waste disposal | Football pitch, climbing wall, seating and bins. |
| Access/entrances Open Access Gates (type) Stiles | Gates. |
| Paths Gravel Sealed Informal / desire lines | Concrete |
| Car Parking Within the open spaces In close proximity None | Next to school. |
| Signage Welcome Regulatory Informative / interpretation | Signs for school. |

Open Space Function:

| Recreation Sports/Games Walking/Jogging/Running Art | Sports, games, walking |
|---|--|
| Education Sports/Games Wildlife/Plants Play formal / informal Social | Sports/ games, wildlife/plants, play, social |
| Events Local Agricultural Shows Music Events Tournaments / leagues | Football games? |

| Visual Amenity Views within the site Views out of the site Open space provides a beneficial setting | Some visual amenity within site and views out to surrounding countryside. |
|--|---|
| BiodiversityPlanted areasNatural areas | Tree planting. |
| Cultural/Historical Within the site View out of the site Open space provides a beneficial setting | n/a |

Usage:

| User Group: | | | Χ | Comments |
|-----------------------|---|--------------|---------|-----------------|
| Children | | | Х | Mainly children |
| Teenager/ Young Adult | | | | |
| Adults | | | | |
| Families | | | | |
| Elderly | | | | |
| When space is used: | Χ | Comments | | |
| Morning | Х | Mainly duri | ng brea | k times |
| Afternoon | X | - | | |
| Evening | | | | |
| Seasonal Use: | X | Comments | | |
| Spring | Х | All year rou | nd | |
| Summer | X | - | | |
| Autumn | X | - | | |
| Winter | X | - | | |

Site Scoring – Quality Assessment

Scoring System:

| 4- Excellent | 3. Good condition | 2. Fair condition, | 1. Poor condition, | 0. Not fit for |
|-------------------|----------------------|--------------------|--------------------|----------------------|
| condition, no | no immediate | minor maintenance | immediate | purpose/unsafe, |
| improvement | improvements. | required. See | maintenance | major action |
| necessary. Review | Review in 5yrs time. | actions. | required. See | required before use. |
| in 10yrs time. | | | actions. | See actions |
| - | | | | immediately. |

| Accessible and well connected | Score | Comment | Potential Action |
|---|-------|---|--|
| Well located, close to community | 4 | In the centre of the village. | None required. |
| Disabled access | 3 | Good disabled access | None required. |
| Quality Paths, fit for purpose | 3 | Good quality paths. | None required. |
| Accessible entrances in the right places | 4 | Well placed and accessible, in good condition. | None required. |
| Connected to path network/ core path | 3 | Paths to and through site, some crossing of roads but not a safety issue. | None required. |
| Good signage | 2 | Information for the school. | None required. |
| | | | |
| Attractive and Appealing | Score | Comment | Potential Action |
| Attractive with positive image | 3 | Next to a main road but quiet, very little evidence of litter/ vandalism. | None required. |
| Quality materials used | 3 | Good quality materials used and maintained to a good standard. | None required. |
| Quality furniture Bins Cycle stands Seating | 3 | Seating and bins provided in average condition. | None required. |
| Quality equipment | 2 | Equipment/ surface in reasonable condition, potential requirements needed in the future. | None required currently. |
| Provide built facilities in clean, safe and usable condition | n/a | None required. | None required. |
| Contains attractive plants and landscape elements | 2 | Some variety of planting and landscape elements but could be improved. | Include planting beneath trees, plant up planters. |
| Well maintained (natural features) | 2 | Maintained to a good standard, some weeds. | Improve maintenance. |

| Bio diverse supporting ecological networks | Score | Comment | Potential Action |
|---|-------|---|---|
| Contribute positively to biodiversity (habitats and species) | 3 | Actively managed for informal amenity and biodiversity. | None required. |
| Contribute positively to landscape setting | 3 | Good balance between elements. | None required. |
| Connect with wider green networks | 3 | Integrated into wider green network well. | None required. |
| Promote activity, health and well being | Score | Comment | Potential Action |
| Provide diverse play, sport and recreational facilities | 3 | Good balance of activities. | None required. |
| Provide places for social interaction | 3 | Good opportunity for social interaction. | None required. |
| Contains high quality appropriate and carefully sited facilities to meet user needs | 3 | Good facilities sited appropriately for most users. | None required. |
| Community benefits | Score | Comment | Potential Action |
| Safe and welcoming | 4 | No areas of poor visibility or entrapment points. | None required. |
| Appropriate lighting levels | 2 | Lighting along main routes and entrances. | None required. |
| Provide good routes to wider community facilities | 4 | Well connected to designated routes. | None required. |
| Sense of local identity and place | 4 | Clear sense of local identity and place on site. | None required. |
| Opportunities for community involvement in management | 0 | No community involvement | Community involvement could reduce maintenance costs. |

Additional Comments:

Good school grounds, continual development of the tree planting areas to create a balanced woodland needed.

Open Space Survey Form

Site Description

| Open Space: Orphir Parish Church | | Surve | yed by: Charlotte |
|----------------------------------|--|-------|-------------------|
| Ownership: Public? | Dwnership: Public? Managed by: Private | | Area: Orphir |

Type of open space:

| 6.1 Public Parks and Gardens | 6.6 Green Corridors | |
|---|--|---|
| 6.2 Private Gardens or Grounds | 6.7 Natural/Semi-Natural Greenspace | |
| 6.3 Amenity Greenspace | 6.8 Other Functional Greenspace | Х |
| 6.4 Playspace for Children and Teenagers | 6.9 Civic Space | |
| 6.5 Sports Areas | 6.10 Other Open Space | |

Decorinti

| Description: | |
|--|------------------------|
| Area of grass and gravel sur Church | rounding the |
| Boundary Features Wall Fence Planting Landscape feature | Stone wall/ wire fence |
| Surfacing • Hard • Soft | Grass, gravel |
| Landscaping/natural features • Planting / vegetation / habitat • Geology • Water body | Only grass |

| Other built features Club House Maintenance shed Play Equipment | Church |
|--|-----------------------------|
| Facilities Sports grounds Toilets/ Changing room Slipway Furniture Bins / Dog waste disposal | n/a |
| Access/entrances Open Access Gates (type) Stiles | Open access |
| Paths Gravel Sealed Informal / desire lines | n/a |
| Car Parking Within the open spaces In close proximity None | Within open space. |
| Signage Welcome Regulatory Informative / interpretation | Welcome sign for the church |

Open Space Function:

| Recreation Sports/Games Walking/Jogging/Running Art | n/a |
|---|--------------------------------|
| Education Sports/Games Wildlife/Plants Play formal / informal Social | social |
| Events Local Agricultural Shows Music Events Tournaments / leagues | Religious events within church |

| Visual Amenity Views within the site Views out of the site Open space provides a beneficial setting | Church gives some visual amenity. |
|--|---------------------------------------|
| BiodiversityPlanted areasNatural areas | Only grass |
| Cultural/Historical Within the site View out of the site Open space provides a beneficial setting | Been the site for a church since 1885 |

Usage:

| User Group: | | | Χ | Comments | |
|-----------------------|---|--------------|----------|---|--|
| Children | | | | Car park used every Sunday but green space not really used | |
| Teenager/ Young Adult | | | | | |
| Adults | | | | | |
| Families | | | | | |
| Elderly | | | | | |
| When space is used: | Χ | Comments | <u> </u> | | |
| Morning | Х | Sunday mor | rnings | | |
| Afternoon | | _ | | | |
| Evening | | | | | |
| Seasonal Use: | X | Comments | | | |
| Spring | X | All year rou | nd | | |
| Summer | X | _ | | | |
| Autumn | X | - | | | |
| Winter | X | - | | | |
| | | | | | |

Site Scoring – Quality Assessment

Scoring System:

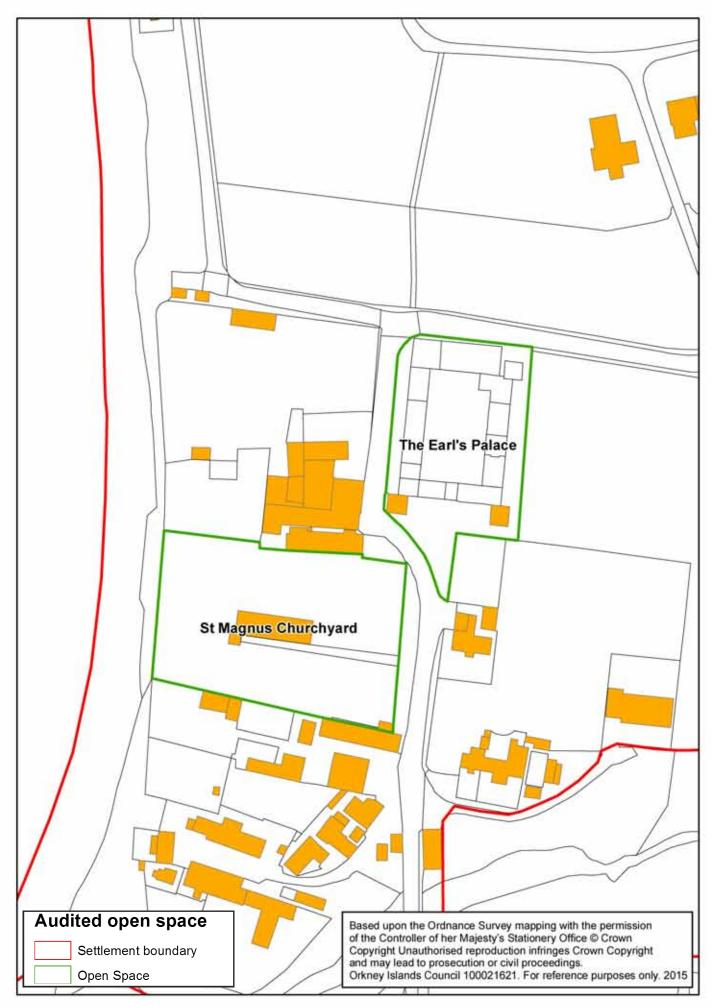
| 4- Excellent | 3. Good condition | 2. Fair condition, | 1. Poor condition, | 0. Not fit for |
|-------------------|----------------------|--------------------|--------------------|----------------------|
| condition, no | no immediate | minor maintenance | immediate | purpose/unsafe, |
| improvement | improvements. | required. See | maintenance | major action |
| necessary. Review | Review in 5yrs time. | actions. | required. See | required before use. |
| in 10yrs time. | - | | actions. | See actions |
| - | | | | immediately. |

| Accessible and well connected | Score | Comment | Potential Action |
|--|-------|--|---|
| Well located, close to community | 4 | In the centre of the village. | None required. |
| Disabled access | 2 | Some disabled access. | None required. |
| Quality Paths, fit for purpose | n/a | No paths expected. | None required. |
| Accessible entrances in the right places | n/a | Open access. | None required. |
| Connected to path network/ core path | 2 | Paths to the site. | None required. |
| Good signage | 2 | Some information available. | None required. |
| | Score | Comment | Potential Action |
| Attractive and Appealing | | | |
| Attractive with positive image | 3 | Next to a main road but not a major issue, very little evidence of litter/ vandalism. | None required. |
| Quality materials used | 2 | Good quality materials used. | None required. |
| Quality furniture • Bins • Cycle stands • Seating | 2 | Some seating provided. | None required currently. |
| Quality equipment | n/a | Not appropriate | None required. |
| Provide built facilities in clean, safe and usable condition | | Not relevant. | None required. |
| Contains attractive plants and landscape elements | 0 | Only grass. | Introduce more variety in planting around church |
| Well maintained (natural features) | 4 | Grass cleanly cut. | None required. |
| | | | |

| Bio diverse supporting ecological networks | Score | Comment | Potential Action |
|---|-------|---|--|
| Contribute positively to biodiversity (habitats and species) | 0 | Opportunity to support biodiversity not taken | Introduce more plant variety. |
| Contribute positively to landscape setting | 2 | Adequate relationship | Plant variety could create a better relationship. |
| Connect with wider green networks | 2 | Connected in parts but could be improved. | More planting could help integrate space. |
| Promote activity, health and well being | Score | Comment | Potential Action |
| Provide diverse play, sport and recreational facilities | n/a | Not relevant. | None required. |
| Provide places for social interaction | 2 | Some social interaction. | Could be improved through planting around church. |
| Contains high quality appropriate and carefully sited facilities to meet user needs | n/a | Not relevant. | None required. |
| Community benefits | Score | Comment | Potential Action |
| Safe and welcoming | | No areas of poor visibility or entrapment points | None required. |
| Appropriate lighting levels | n/a | None required. | None required. |
| Provide good routes to wider community facilities | 3 | Good connection to designated routes. | None required. |
| Sense of local identity and place | 3 | Good sense of local identity and place on site and through views to surrounding area | None required. |
| Opportunities for community involvement in management | 2 | Some community involvement, community council. | None required currently. |

Additional Comments: Some planting could really enhance the space and give the church an even better setting.

The Palace



| The Palace | | | | | | | | | | | |
|------------|----------------------------|------------|---------------------------|-----------------|-----|-----------|----------------------------|-------|----|--|------------|
| Reference | Name of Site | Management | Management PAN65 Typology | Sub Category | Scc | ore crite | Score criteria breakdown % | kdown | % | Overall Overall | Overall |
| | | | | | AWC | AA | AWC AA BD PA CB | РА | B | score | score % |
| TP01 | The Earl's Palace Historic | Historic | 6.10 Other Open | 1 | 81 | 56 | 42 | 50 | 75 | 81 56 42 50 75 38/60 | 63 |
| | | Scotland | Space | | | | | | | | |
| TP02 | St Magnus | Community | 6.8 Other | 6.82 Churchyard | 75 | 81 | 63 | 75 | 75 | 75 81 63 75 75 48/68 | 71 |
| | Churchyard | Council | Functional | | | | | | | | |
| | | | Greenspace | | | | | | | | |

Score criteria key: AWC - Accessible and well connected; AA- Attractive and appealing; BD- Bio diverse supporting ecological networks; PA- Promote activity, health and wellbeing; and CB- Community benefits.

Open Space Survey Form

Site Description

| Open Space: The Earl's Palace | | | Surveyed by: Charlotte Slater | | |
|-------------------------------|----------------------------------|--|-------------------------------|--|--|
| • | Managed by: Historic Scotland | | Area: The Palace | | |

Type of open space:

| 6.1 Public Parks and Gardens | 6.6 Green Corridors | |
|---|--|---|
| 6.2 Private Gardens or Grounds | 6.7 Natural/Semi-Natural Greenspace | |
| 6.3 Amenity Greenspace | 6.8 Other Functional Greenspace | |
| 6.4 Playspace for Children and Teenagers | 6.9 Civic Space | |
| 6.5 Sports Areas | 6.10 Other Open Space | Х |

Description

| Description: | |
|--|------------------------------|
| Area of grass within ruins. | |
| Boundary Features Wall Fence Planting Landscape feature | Fence, stone wall and ruins. |
| Surfacing • Hard • Soft | grass |
| Landscaping/natural features • Planting / vegetation / habitat • Geology • Water body | well |

| Other built features Club House Maintenance shed Play Equipment | Ruins |
|--|--------------------------------|
| Facilities Sports grounds Toilets/ Changing room Slipway Furniture Bins / Dog waste disposal | n/a |
| Access/entrances Open Access Gates (type) Stiles | Kissing gate |
| Paths Gravel Sealed Informal / desire lines | n/a |
| Car Parking Within the open spaces In close proximity None | Along roadside. |
| Signage Welcome Regulatory Informative / interpretation | Informative about the history. |

Open Space Function:

| Recreation Sports/Games Walking/Jogging/Running Art | n/a |
|---|---------|
| Education Sports/Games Wildlife/Plants Play formal / informal Social | History |
| Events Local Agricultural Shows Music Events Tournaments / leagues | n/a |

| Visual Amenity Views within the site Views out of the site Open space provides a beneficial setting | Ruins. |
|--|---|
| BiodiversityPlanted areasNatural areas | Only grass |
| Cultural/Historical Within the site View out of the site Open space provides a beneficial setting | The Palace was built between 1569 and 1579 by Earl Robert Stewart an illegitimate child of King James V. |

Usage:

| Usage: | | | | |
|-----------------------|---|--|--|--|
| User Group: | | X | Comments | |
| Children | | Х | Visited by people interested in the Earldom of Orkney and school field trips. | |
| Teenager/ Young Adult | | Х | | |
| Adults | | X | _ | |
| Families | | X | _ | |
| Elderly | | X | _ | |
| When space is used: | Χ | Comments | | |
| Morning | Х | Used at various points through the day | | |
| A (| | _ | | |
| Afternoon | X | | | |
| Evening | X | - | | |
| Seasonal Use: | X | Comments | | |
| Spring | | Mainly during the | summer when there are more tourists about. | |
| Summer | X | - | | |
| Autumn | | - | | |
| Winter | | - | | |
| | | | | |

Site Scoring – Quality Assessment

Scoring System:

| 4- Excellent | 3. Good condition | 2. Fair condition, | 1. Poor condition, | 0. Not fit for |
|-------------------|----------------------|--------------------|--------------------|----------------------|
| condition, no | no immediate | minor maintenance | immediate | purpose/unsafe, |
| improvement | improvements. | required. See | maintenance | major action |
| necessary. Review | Review in 5yrs time. | actions. | required. See | required before use. |
| in 10yrs time. | | | actions. | See actions |
| | | | | immediately. |

| Accessible and well connected | Score | Comment | Potential Action |
|--|------------|---|--|
| Well located, close to community | 4 | In the centre of the village | None required. |
| Disabled access | 2 | Wheelchair access but no designated disabled parking. | None required. |
| Quality Paths, fit for purpose | n/a | None expected. | None required. |
| Accessible entrances in the right places | 3 | Well placed and in good condition. | None required. |
| Connected to path network/ core path | n/a | Connectivity not relevant. | None required. |
| Good signage | 4 | Lots of interpretation boards around the site, leaflets available | None required. |
| | - | - | |
| Attractive and Appealing | Score | Comment | Potential Action |
| Attractive with positive image | 3 | No noise and no vandalism, some litter in the well. | Try to clean out litter but may not be possible. |
| Quality materials used | 2 | Suitable materials used. | None required. |
| Quality furniture • Bins • Cycle stands | n/a | None required. | None required. |
| Seating | | | |
| Seating Quality equipment | n/a | None required. | None required. |
| | n/a n/a | None required. | None required. None required. |
| Quality equipment Provide built facilities in clean, safe | | | |
| Quality equipment Provide built facilities in clean, safe and usable condition Contains attractive plants and | n/a | None required. | None required. Some variety of planting could |

| Bio diverse supporting ecological networks | Score | Comment | Potential Action |
|---|-------|--|---------------------------------|
| Contribute positively to biodiversity (habitats and species) | 0 | There is a sign saying about a wildflower area but it is only grass. | Actually plant the wildflowers. |
| Contribute positively to landscape setting | 2 | Adequate relationship. | None required. |
| Connect with wider green networks | 3 | Integrated into the wider green network well. | None required. |
| Promote activity, health and well being | Score | Comment | Potential Action |
| Provide diverse play, sport and recreational facilities | n/a | Not relevant. | None required. |
| Provide places for social interaction | 2 | Some social interaction. | None required. |
| Contains high quality appropriate and carefully sited facilities to meet user needs | n/a | Not relevant. | None required. |
| Community benefits | Score | Comment | Potential Action |
| Safe and welcoming | 3 | Some areas of poor visibility but no entrapment points. | None required. |
| Appropriate lighting levels | n/a | None required. | None required. |
| Provide good routes to wider community facilities | 2 | Not designated to routes but quiet roads. | None required. |
| Sense of local identity and place | 4 | Clear sense of local identity and place on site. | None required. |
| Opportunities for community involvement in management | n/a | Not relevant managed by Historic Scotland. | None required. |

Additional Comments:

Interesting history to site, could actually plant up their wildflower area though.

Open Space Survey Form

Site Description

| Open Space: St Magnus Churchyard | | | yed by: Charlotte Slater |
|----------------------------------|-------------------------------|------|--------------------------|
| | Managed by: Commur Council | nity | Area: The Palace |

Type of open space:

| 6.1 Public Parks and Gardens | 6.6 Green Corridors | |
|---|--|---|
| 6.2 Private Gardens or Grounds | 6.7 Natural/Semi-Natural Greenspace | |
| 6.3 Amenity Greenspace | 6.8 Other Functional Greenspace | Х |
| 6.4 Playspace for Children and Teenagers | 6.9 Civic Space | |
| 6.5 Sports Areas | 6.10 Other Open Space | |

Description:

| Description: | | |
|--|-------------|--|
| Church and churchyard. | | |
| Boundary Features Wall Fence Planting Landscape feature | Stone wall. | |
| Surfacing • Hard • Soft | Grass. | |
| Landscaping/natural features • Planting / vegetation / habitat • Geology • Water body | n/a | |

| Other built features Club House Maintenance shed Play Equipment | Church |
|--|-------------------------|
| Facilities Sports grounds Toilets/ Changing room Slipway Furniture Bins / Dog waste disposal | Church |
| Access/entrances Open Access Gates (type) Stiles | Wooden gates. |
| Paths Gravel Sealed Informal / desire lines | gravel |
| Car Parking Within the open spaces In close proximity None | Park along roadside. |
| Signage Welcome Regulatory Informative / interpretation | Welcome sign for church |

Open Space Function:

| Recreation Sports/Games Walking/Jogging/Running Art | n/a |
|---|--|
| Education Sports/Games Wildlife/Plants Play formal / informal Social | n/a |
| Events Local Agricultural Shows Music Events Tournaments / leagues | Events held in the church throughout the year. |

| Visual Amenity Views within the site Views out of the site Open space provides a beneficial setting | Fantastic views out into the bay. |
|--|--|
| BiodiversityPlanted areasNatural areas | n/a |
| Cultural/Historical Within the site View out of the site Open space provides a beneficial setting | Recognised as the site where St Magnus was laid to rest before being moved to St Olaf's in Kirkwall. |

Usage:

| Usage: | | | 1- |
|-----------------------|---|-----------------|--|
| User Group: | | X | Comments |
| Children | | | Mainly adult and elderly users but used by |
| Teenager/ Young Adult | | | — others too. |
| Adults | | X | |
| Families | | | |
| Elderly | | Х | |
| When space is used: | Χ | Comments | |
| Morning | Х | Depends on wea | ther conditions. |
| | | | |
| Afternoon | X | | |
| Evening | X | - | |
| Seasonal Use: | X | Comments | |
| Spring | X | All year round. | |
| Summer | X | - | |
| Autumn | X | - | |
| | | | |

Site Scoring – Quality Assessment

Scoring System:

| 4- Excellent | 3. Good condition | 2. Fair condition, | 1. Poor condition, | 0. Not fit for |
|-------------------|----------------------|--------------------|--------------------|----------------------|
| condition, no | no immediate | minor maintenance | immediate | purpose/unsafe, |
| improvement | improvements. | required. See | maintenance | major action |
| necessary. Review | Review in 5yrs time. | actions. | required. See | required before use. |
| in 10yrs time. | | | actions. | See actions |
| - | | | | immediately. |

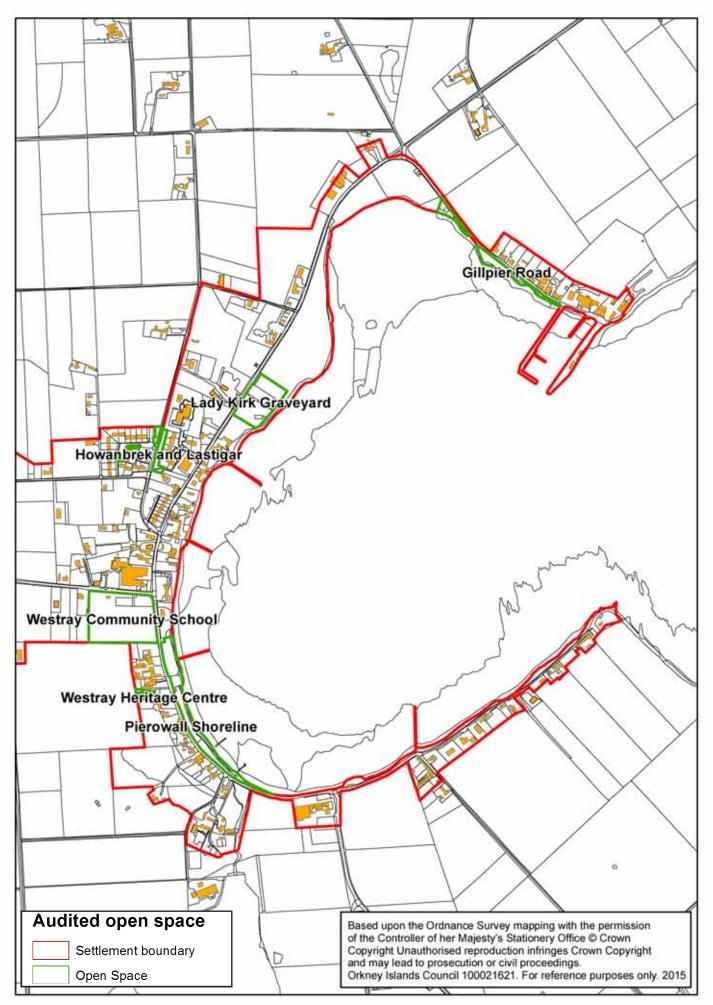
| Score | Comment | Potential Action |
|-------|--|--|
| 4 | In the heart of the village. | None required. |
| 2 | Some disabled access. | None required. |
| 3 | Path generally good. | None required. |
| 3 | In good location and in good condition. | None required. |
| n/a | Not available in this location | None required. |
| 3 | Some information. | None required. |
| Score | Comment | Potential Action |
| 3 | Limited noise but quiet road. Very little evidence | None required. |
| 3 | Good quality materials maintained to a good standard. | None required. |
| n/a | None required. | None required. |
| n/a | Not appropriate for this site. | None required. |
| 4 | Well signed off-site toilets and church accessible. | None required. |
| n/a | Not relevant to site | None required. |
| 3 | Maintained to a good | None required. |
| | 4 2 3 3 7 7 8 7 8 7 7 7 7 7 7 7 7 7 7 7 7 7 | 4In the heart of the village.2Some disabled access.3Path generally good.3In good location and in good condition.n/aNot available in this location3Some information.3Some information.3Limited noise but quiet road. Very little evidence of litter/ vandalism3Good quality materials maintained to a good standard.n/aNot appropriate for this site.4Well signed off-site toilets and church accessible.n/aNot relevant to site |

| Bio diverse supporting ecological networks | Score | Comment | Potential Action |
|---|-------|---|------------------|
| Contribute positively to biodiversity (habitats and species) | n/a | Not relevant. | None required. |
| Contribute positively to landscape setting | 2 | Adequate relationship | None required. |
| Connect with wider green networks | 3 | Good connection to the wider green network. | None required. |
| Promote activity, health and well being | Score | Comment | Potential Action |
| Provide diverse play, sport and recreational facilities | n/a | Not relevant | None required. |
| Provide places for social interaction | 3 | Good opportunity for social interaction | None required. |
| Contains high quality appropriate and carefully sited facilities to meet user needs | n/a | Not relevant | None required. |
| Community benefits | Score | Comment | Potential Action |
| Safe and welcoming | 4 | No areas of poor visibility or entrapment points. | None required. |
| Appropriate lighting levels | n/a | None required | None required. |
| Provide good routes to wider community facilities | 2 | Not connected to designated routes but quiet roads. | None required. |
| Sense of local identity and place | 4 | Clear sense of local identity and place on site. | None required. |
| Opportunities for community involvement in management | 2 | Some community involvement. | None required. |

Additional Comments:

Depending on your view of graveyards, can be quite a nice quiet place to visit. The gate and nearby bench compliment the space well in terms of its relationship with the shore.

Pierowall



| ReferenceName of SiteManagementPAN65 TypologySub CategoryScore criteria breakdown %OverallOver | Pierowall | | | | | | | | | | | |
|--|-----------|-----------------|----------------|-------------------|--------------------|-----|-----------|-----------|--------|----|---------|------------|
| AllAllAllBDPACBConcGillpier RoadCouncil6.3 Amenity6.3 Transport5850755040/72Gillpier RoadCouncil6.3 Amenity6.3 Amenity6.3 Transport5850755045Howanbrek andCouncil and6.3 Amenity6.3 Amenity6.3 Amenity6.3 Amenity5.3 Transport754442504535/68LastigarCommunity6.8 Other6.8 Other6.83 Cemetery7575508339/52Lady KirkCommunity6.8 Other6.83 Cemetery7575508339/52PierowallAdjacent6.3 Amenity6.3 Transport7550758148/72NestrayCouncil6.2 Private6.3 Transport7554758148/72SchoolCouncil6.2 Private6.2 Schools75543756/9256/92VestrayCouncil6.2 Private6.2 Schools75543756/9256/92VestrayCouncil6.2 Private6.5 Softer Sports75547556/9256/92MestrayMestrayMestrayMestray6.2 Private6.5 Softer Sports755869/80MestrayMestrayMestrayMestray6.2 Private6.1 Playing Field7575757575MestrayMestrayMestray6.2 Privat | Reference | | Management | PAN65 Typology | Sub Category | SCI | ore crite | eria brea | akdown | % | Overall | Overall |
| Gilpier RoadCouncil6.3 Amenity6.3 Transport58507550755040/72Howanbrek andCouncil and6.3 Amenity6.3 Amenity6.8 Cenerspace75< | | | | | | AWC | AA | BD | PA | CB | Score | score % |
| Image: constraint of the state of the sta | P101 | Gillpier Road | Council | 6.3 Amenity | 6.33 Transport | 58 | 55 | 50 | 75 | 50 | 40/72 | 56 |
| HowanbrekandCouncil and Lastigar6.3 Amenity Community6.3 Amenity Greenspace6.3 Amenity | | | | Greenspace | | | | | | | | |
| I astigarOHALGreenspace6.8 Other6.8 Other8 Other <td>P102</td> <td>Howanbrek and</td> <td>Council and</td> <td>6.3 Amenity</td> <td>6.31 Residential</td> <td>75</td> <td>44</td> <td>42</td> <td>50</td> <td>45</td> <td>35/68</td> <td>51</td> | P102 | Howanbrek and | Council and | 6.3 Amenity | 6.31 Residential | 75 | 44 | 42 | 50 | 45 | 35/68 | 51 |
| Lady Kirk Gaveyard GaveyardCommunity Greenspace Council6.8 Other Functional6.83 Cemetery Functional7575508339/528Pierowall ShorelineAdjacent householders6.3 Amenity Greenspace6.33 Transport7558758148/728Vestray CommunityGouncil householders6.2 Private Gardens or Grounds6.2 Schools755433756356/927Vestray CommunityGounds Grounds6.2 Private Grounds6.2 Schools755433756356/927Vestray SchoolCommunity Grounds6.2 Private Grounds6.2 Schools755433756356/927Vestray CommunityGrounds Grounds6.2 Private Grounds6.2 Schools755433756356/927Vestray BachersGrounds Grounds6.2 Private Grounds6.2 Private Grounds75547575757575Vestray BachersGrounds6.2 Private Grounds6.2 Private Grounds90 | | Lastigar | OHAL | Greenspace | | | | | | | | |
| GraveyardCouncilFunctionalF | P103 | Lady Kirk | Community | 6.8 Other | 6.83 Cemetery | 75 | 75 | 75 | 50 | 83 | 39/52 | 75 |
| intervalGreenspaceGreenspaceintervalGreenspaceintervali | | Graveyard | Council | Functional | | | | | | | | |
| PierowallAdjacent6:3 Amenity6:3 Amenity6:3 Tansport755850758148/7281ShorelinehouseholdersGreenspace6:2 Private6:2 Private6:2 Private555433756356/9275WestrayCouncil6:2 Private6:2 Private6:2 Schools755433756356/9275CommunityGrounds6:4 Playspace for11111Community6:4 Playspace for133756356/927School6:4 Playspace for11111Community6:4 Playspace for111111Community6:4 Playspace for54111111Community6:4 Playspace for5411 | | | | Greenspace | | | | | | | | |
| ShorelinehouseholdersGreenspaceiiiiWestrayCouncil6.2 Private6.2 Schools755433756356/92CommunityGardens orGardens orGardens or6.2 Schools755433756356/92SchoolGardens orGroundsGroundsCommunity111CommunityGardens orGrounds111CommunityGroundsGrounds111CommunityGardens or11111CommunityKestrayGardens or11111WestrayWestrayWestrayGardens orGardens909667758869/80WestrayHeritage TrustGardens orGardensGardens909667758869/80 | P104 | Pierowall | Adjacent | 6.3 Amenity | 6.33 Transport | 75 | 58 | 50 | 75 | 81 | 48/72 | 67 |
| Westray Community CommunityCouncil6.2 Private Gardens or Gardens or Grounds6.2 Schools Gardens or Grounds755433756356/92School SchoolGardens or GroundsGardens or Grounds-Cundis | | Shoreline | householders | Greenspace | | | | | | | | |
| Community SchoolGardens or Gounds Grounds 6.4 Playspace for 6.4 Playspace for Children and Teenagers 6.5 Sports Areas 6.55 Other Sports 6.55 Other SportsGardens (1000000000000000000000000000000000000 | P105 | Westray | Council | 6.2 Private | 6.22 Schools | 75 | 54 | 33 | 75 | 63 | 56/92 | 61 |
| SchoolGrounds 6.4 Playspace for Children and TeenagersGrounds 6.4 Playspace for Children and TeenagersGrounds 6.5 Sports AreasGrounds 6.5 Sports AreasGrounds< | | Community | | Gardens or | | | | | | | | |
| 6.4 Playspace for Children and Teenagers </td <td></td> <td>School</td> <td></td> <td>Grounds</td> <td></td> <td></td> <td></td> <td></td> <td></td> <td></td> <td></td> <td></td> | | School | | Grounds | | | | | | | | |
| Children and TeenagersChildren and TeenagersChildren and TeenagersChildren and TeenagersKestray6.5 Sports Areas 6.5 Strate6.51 Playing Field 6.55 Other Sports6.5 Playing Field 6.55 Other Sports8< 69/80 | | | | 6.4 Playspace for | I | | | | | | | |
| TeenagersTeenagers6.5 Sports Areas6.51 Playing Field6.5 Sports Areas6.55 Other SportsWestrayWestrayWestrayWestrayWestrage CentreHeritage CentreHeritage CentreHeritage TrustGroundsGrounds | | | | Children and | | | | | | | | |
| 6.5 Sports Areas6.51 Playing FieldWestray6.5 Other SportsWestrayWestray6.2 Private9096677588Heritage CentreHeritage TrustGardens orGardens </td <td></td> <td></td> <td></td> <td>Teenagers</td> <td></td> <td></td> <td></td> <td></td> <td></td> <td></td> <td></td> <td></td> | | | | Teenagers | | | | | | | | |
| WestrayWestray6.2 Private6.55 Other Sports </td <td></td> <td></td> <td></td> <td>6.5 Sports Areas</td> <td>6.51 Playing Field</td> <td></td> <td></td> <td></td> <td></td> <td></td> <td></td> <td></td> | | | | 6.5 Sports Areas | 6.51 Playing Field | | | | | | | |
| WestrayWestray6.2 Private6.2 I Private909667758869/80Heritage CentreHeritage TrustGardens orGardensGardensGardensMainMainMainMainMainMainGroundsGroundsGroundsGardensMainMainMainMainMainMainMain | | | | | 6.55 Other Sports | | | | | | | |
| Heritage Trust Gardens or Grounds | P106 | Westray | Westray | 6.2 Private | 6.21 Private | 06 | 96 | 67 | 75 | 88 | 69/80 | 86 |
| Grounds | | Heritage Centre | Heritage Trust | Gardens or | Gardens | | | | | | | |
| | | | | Grounds | | | | | | | | |

Score criteria key: AWC - Accessible and well connected; AA- Attractive and appealing; BD- Bio diverse supporting ecological networks; PA- Promote activity, health and wellbeing; and CB- Community benefits.

Open Space Survey Form

Site Description

| Open Space: Gillpier Road | | Surve | yed by: Charlotte Slater |
|---------------------------|---------------------|-------|--------------------------|
| Ownership: Public | Managed by: Council | | Area: Pierowall |

Type of open space:

| 6.1 Public Parks and Gardens | | 6.6 Green Corridors | |
|--|---|--|--|
| 6.2 Private Gardens or Grounds | | 6.7 Natural/Semi-Natural Greenspace | |
| 6.3 Amenity Greenspace | Х | 6.8 Other Functional Greenspace | |
| 6.4 Playspace for Children and Teenagers | | 6.9 Civic Space | |
| 6.5 Sports Areas | | 6.10 Other Open Space | |

| Description: | |
|--|------------------------------------|
| Area of grass and seating are shoreline | a along |
| Boundary Features Wall Fence Planting Landscape feature | Wooden barrier around seating area |
| Surfacing • Hard • Soft | Grass |
| Landscaping/natural features • Planting / vegetation / habitat • Geology • Water body | Only grass, the sea. |

| Other built features Club House Maintenance shed Play Equipment | n/a |
|--|-----------------------------------|
| Facilities Sports grounds Toilets/ Changing room Slipway Furniture Bins / Dog waste disposal | Seating, pier further along. |
| Access/entrances Open Access Gates (type) Stiles | Open access |
| Paths Gravel Sealed Informal / desire lines | n/a |
| Car Parking Within the open spaces In close proximity None | Close proximity. |
| Signage Welcome Regulatory Informative / interpretation | Information on funding for space. |

Open Space Function:

| Recreation • Sports/Games • Walking/Jogging/Running • Art | n/a |
|---|-----|
| Education Sports/Games Wildlife/Plants Play formal / informal Social | n/a |
| Events Local Agricultural Shows Music Events Tournaments / leagues | n/a |

| Visual Amenity Views within the site Views out of the site Open space provides a beneficial setting | Views out across the bay |
|--|--------------------------|
| BiodiversityPlanted areasNatural areas | Natural shoreline |
| Cultural/Historical Within the site View out of the site Open space provides a beneficial setting | n/a |

Usage:

| Usage: User Group: | | X | Comments |
|-----------------------|---|-------------------|---------------------------------|
| Children | | X | Used by various user groups. |
| Teenager/ Young Adult | | X | - |
| Adults | | Х | |
| Families | | X | |
| Elderly | | Х | |
| When space is used: | X | Comments | |
| Morning | Х | Used at various p | oints depending on the weather. |
| Afternoon | X | | |
| Evening | X | - | |
| Seasonal Use: | X | Comments | |
| Spring | Х | Used at various p | oints depending on the weather. |
| Summer | Х | | |
| Autumn | X | - | |
| Winter | X | 4 | |
| | | | |

Site Scoring – Quality Assessment

Scoring System:

| 4- Excellent | 3. Good condition | 2. Fair condition, | 1. Poor condition, | 0. Not fit for |
|-------------------|----------------------|--------------------|--------------------|----------------------|
| condition, no | no immediate | minor maintenance | immediate | purpose/unsafe, |
| improvement | improvements. | required. See | maintenance | major action |
| necessary. Review | Review in 5yrs time. | actions. | required. See | required before use. |
| in 10yrs time. | | | actions. | See actions |
| - | | | | immediately. |

| Accessible and well connected | Score | Comment | Potential Action |
|--|-------|---|--|
| Well located, close to community | 4 | In front of houses. | None required |
| Disabled access | 1 | Gravel could pose difficult for wheelchairs | Change of surface could be considered |
| Quality Paths, fit for purpose | n/a | Not relevant | None required |
| Accessible entrances in the right places | n/a | Not relevant | None required |
| Connected to path network/ core path | n/a | Not relevant | None required |
| Good signage | 2 | Information on funding | None required |
| Attractive and Appealing | Score | Comment | Potential Action |
| Attractive with positive image | 3 | Next to a road but quite quiet. | None required |
| Quality materials used | 2 | Suitable materials used, small maintenance issue. | Weeds coming through the gravel. |
| Quality furniture • Bins • Cycle stands • Seating | 3 | Seating in average condition. | None required |
| Quality equipment | n/a | Not relevant. | None required |
| Provide built facilities in clean, safe and usable condition | n/a | None required | None required |
| Contains attractive plants and landscape elements | 0 | Only grass. | Some alternative planting could enhance the space. |
| Well maintained (natural features) | 3 | Grass cleanly cut, few weeds. | None required |
| Bio diverse supporting ecological networks | Score | Comment | Potential Action |
| Contribute positively to biodiversity (habitats and species) | 0 | Opportunity to support biodiversity not taken. | Including plants in space to increase biodiversity. |

| Contribute positively to landscape setting | 2 | Adequate relationship. | More planting could create a better balance between elements |
|---|-------|--|--|
| Connect with wider green networks | 4 | Integrated very well into the wider green networks. | None required |
| | | | |
| Promote activity, health and well being | Score | Comment | Potential Action |
| Provide diverse play, sport and recreational facilities | n/a | Not the nature of the site. | None required |
| Provide places for social interaction | 3 | Good opportunity for social interaction. | None required |
| Contains high quality appropriate and carefully sited facilities to meet user needs | 3 | Good facilities sited appropriately for most users. | None required |
| | | | |
| Community benefits | Score | Comment | Potential Action |
| Safe and welcoming | 4 | No areas of poor visibility or entrapment points, | None required |
| Appropriate lighting levels | 2 | Lighting along main road. | None required |
| Provide good routes to wider community facilities | 2 | Not connected to designated routes but quiet roads. | None required |
| Sense of local identity and place | 2 | Sense of local identity and place through views to surrounding area. | None required |
| Opportunities for community involvement in management | 0? | No community involvement | Community involvement could reduce maintenance costs. |

Additional Comments:

Nice little seating area with a good view across the bay. Some planting could enhance the space.

Open Space Survey Form

Site Description

| Open Space: Howanbrek and Lastigar | | Surve | yed by: Charlotte Slater |
|------------------------------------|-------------------------------|-------|--------------------------|
| • | Managed by: Council a OHAL | and | Area: Pierowall |

Type of open space:

| 6.1 Public Parks and Gardens | | 6.6 Green Corridors | |
|---|---|--|--|
| 6.2 Private Gardens or Grounds | | 6.7 Natural/Semi-Natural Greenspace | |
| 6.3 Amenity Greenspace | X | 6.8 Other Functional Greenspace | |
| 6.4 Playspace for Children and Teenagers | | 6.9 Civic Space | |
| 6.5 Sports Areas | | 6.10 Other Open Space | |

Description:

| Grass areas through housing | |
|--|------------------------------|
| Boundary Features Wall Fence Planting Landscape feature | Low wooden fence, wire fence |
| Surfacing • Hard • Soft | Grass |
| Landscaping/natural features • Planting / vegetation / habitat • Geology • Water body | Grass |

| Other built features Club House Maintenance shed Play Equipment | Football goal |
|--|---------------------|
| Facilities Sports grounds Toilets/ Changing room Slipway Furniture Bins / Dog waste disposal | n/a |
| Access/entrances Open Access Gates (type) Stiles | Open access |
| Paths Gravel Sealed Informal / desire lines | Sealed. |
| Car Parking Within the open spaces In close proximity None | Residential parking |
| Signage Welcome Regulatory Informative / interpretation | n/a |

Open Space Function:

| Recreation Sports/Games Walking/Jogging/Running Art | football |
|---|----------|
| Education Sports/Games Wildlife/Plants Play formal / informal Social | n/a |
| Events Local Agricultural Shows Music Events Tournaments / leagues | n/a |

| Visual Amenity Views within the site Views out of the site Open space provides a beneficial setting | Not much visual amenity. |
|--|--------------------------|
| BiodiversityPlanted areasNatural areas | Only grass |
| Cultural/Historical Within the site View out of the site Open space provides a beneficial setting | n/a |

Usage:

| | | X | Comments |
|---|--------------------------------------|---|---|
| | 2 | Х | Residents of the housing around spaces. |
| | 2 | X | |
| | | X | |
| | | X | |
| | | X | |
| Χ | Comments | | <u> </u> |
| Х | Depending on t | ime | of year |
| | | | |
| X | | | |
| X | | | |
| X | Comments | | |
| X | Depending on t | he ۱ | veather. |
| X | - | | |
| X | - | | |
| X | - | | |
| | X X X X X X X X | X Comments X Comments X X Comments X Comments X Lepending on t X X Lepending on t X X X X X X X X X X X X X X X X X X X | X Depending on time X X X X Comments X Depending on the v X X X X X X |

Site Scoring – Quality Assessment

Scoring System:

| 4- Excellent | 3. Good condition | 2. Fair condition, | 1. Poor condition, | 0. Not fit for |
|-------------------|----------------------|--------------------|--------------------|----------------------|
| condition, no | no immediate | minor maintenance | immediate | purpose/unsafe, |
| improvement | improvements. | required. See | maintenance | major action |
| necessary. Review | Review in 5yrs time. | actions. | required. See | required before use. |
| in 10yrs time. | - | | actions. | See actions |
| | | | | immediately. |

| Accessible and well connected | Score | Comment | Potential Action |
|--|-------|--|--------------------------|
| Well located, close to community | 4 | In housing areas. | None required. |
| Disabled access | 3 | Good disabled access. | None required. |
| Quality Paths, fit for purpose | 2 | Suitable materials. | None required currently. |
| Accessible entrances in the right places | n/a | Open access. | None required. |
| Connected to path network/ core path | 3 | Paths to and through sites, some crossing of roads required but no safety issues. | None required. |
| Good signage | n/a | None required. | None required. |
| Attractive and Appeoling | Score | Comment | Potential Action |
| Attractive and Appealing | | | |
| Attractive with positive image | 3 | Limited noise but located next to quiet roads. | None required. |
| Quality materials used | 2 | Suitable materials used. | None required currently. |
| Quality furniture Bins Cycle stands Seating | n/a | None required. | None required. |
| Q | n/a | None required. | None required. |
| Quality equipment | n/a | | |
| Quality equipment Provide built facilities in clean, safe and usable condition | n/a | None relevant. | None required. |
| Provide built facilities in clean, safe | | | |

| Bio diverse supporting ecological networks | Score | Comment | Potential Action |
|---|-------|--|---|
| Contribute positively to biodiversity (habitats and species) | 0 | Opportunity to support biodiversity not taken, | Include more planting on site. |
| Contribute positively to landscape setting | 2 | Adequate relationship. | More planting could create a better relationship. |
| Connect with wider green networks | 3 | Integrated well. | More planting could integrate it better. |
| | | | |
| Promote activity, health and well being | Score | Comment | Potential Action |
| Provide diverse play, sport and recreational facilities | n/a | Not relevant. | None required. |
| Provide places for social interaction | 2 | Some social interaction. | None required. |
| Contains high quality appropriate and carefully sited facilities to meet user needs | n/a | Not relevant. | None required. |
| | | | |
| Community benefits | Score | Comment | Potential Action |
| Safe and welcoming | 4 | No areas of poor visibility or entrapment points. | None required. |
| Appropriate lighting levels | 2 | Lighting along main routes. | None required currently. |
| Provide good routes to wider community facilities | 3 | Good connection to designated routes, | None required. |
| Sense of local identity and place | 0 | No sense of local identity or place. | Some planting could bring vibrancy to the spaces |
| Opportunities for community involvement in management | 0 | No community involvement. | Community involvement could reduce maintenance costs. |

Additional Comments:

Quite bland at the moment, some planting could give the spaces a sense of place and link them together.

Open Space Survey Form

Site Description

| Open Space: Lady Kirk Graveyard | | Surve | yed by: Charlotte Slater |
|---------------------------------|------------------------------|-------|--------------------------|
| • | Managed by: Commu Council | nity | Area: Pierowall |

Type of open space:

| 6.1 Public Parks and Gardens | 6.6 Green Corridors | |
|---|--|---|
| 6.2 Private Gardens or Grounds | 6.7 Natural/Semi-Natural Greenspace | |
| 6.3 Amenity Greenspace | 6.8 Other Functional Greenspace | Х |
| 6.4 Playspace for Children and Teenagers | 6.9 Civic Space | |
| 6.5 Sports Areas | 6.10 Other Open Space | |

Description:

| Description. | • | |
|---|------------|-------------|
| Graveyard with Lady Kirk ruir | | And Antonio |
| Boundary Features Wall Fence Planting Landscape feature | Stone wall | |
| Surfacing • Hard • Soft | Grass | |
| Landscaping/natural features • Planting / vegetation / habitat • Geology • Water body | n/a | |

| Other built features Club House Maintenance shed Play Equipment | Ruins of Lady Kirk |
|--|-----------------------------------|
| Facilities Sports grounds Toilets/ Changing room Slipway Furniture Bins / Dog waste disposal | n/a |
| Access/entrances Open Access Gates (type) Stiles | Metal gates. |
| Paths Gravel Sealed Informal / desire lines | Informal |
| Car Parking Within the open spaces In close proximity None | Layby next to space. |
| Signage Welcome Regulatory Informative / interpretation | Informative about history of kirk |

Open Space Function:

| Recreation Sports/Games Walking/Jogging/Running Art | n/a |
|---|------------|
| Education Sports/Games Wildlife/Plants Play formal / informal Social | Historical |
| Events Local Agricultural Shows Music Events Tournaments / leagues | n/a |

| Visual Amenity Views within the site Views out of the site Open space provides a beneficial setting | Views looking out of the site. |
|--|---------------------------------|
| BiodiversityPlanted areasNatural areas | n/a |
| Cultural/Historical Within the site View out of the site Open space provides a beneficial setting | Lady Kirk is a medieval church. |

Usage:

| User Group: | | | Χ | Comments |
|-----------------------|---|-----------|--------|---|
| Children | | | | Interesting for people looking for ancestors/ |
| Teenager/ Young Adult | | | | links to the isle. |
| Adults | | | Х | _ |
| Families | | | | |
| Elderly | | | X | |
| When space is used: | Χ | Comments | I | |
| Morning | Х | Depending | on wea | ather |
| Afternoon | X | - | | |
| Evening | X | | | |
| Seasonal Use: | X | Comments | | |
| Spring | Х | Depending | on wea | ather |
| Summer | X | - | | |
| Autumn | X | | | |
| Winter | X | _ | | |
| | | | | |

Site Scoring – Quality Assessment

Scoring System:

| 4- Excellent | 3. Good condition | 2. Fair condition, | 1. Poor condition, | 0. Not fit for |
|-------------------|----------------------|--------------------|--------------------|----------------------|
| condition, no | no immediate | minor maintenance | immediate | purpose/unsafe, |
| improvement | improvements. | required. See | maintenance | major action |
| necessary. Review | Review in 5yrs time. | actions. | required. See | required before use. |
| in 10yrs time. | - | | actions. | See actions |
| | | | | immediately. |

| Accessible and well connected | Score | Comment | Potential Action |
|---|-------|---|--------------------------|
| Well located, close to community | 4 | On the edge of the village | None required. |
| Disabled access | 2 | Disabled access to most of the graveyard, difficulty getting into the ruins. | None required currently. |
| Quality Paths, fit for purpose | n/a | Not relevant. | None required. |
| Accessible entrances in the right places | 3 | Entry points in good location, accessible and in good condition. | None required. |
| Connected to path network/ core path | n/a | Not relevant. | None required. |
| Good signage | 3 | Information on the history of the church available. | None required. |
| | | | |
| Attractive and Appealing | Score | Comment | Potential Action |
| Attractive with positive image | 3 | Located next a road but quite quiet. | None required. |
| Quality materials used | 3 | Good quality materials used and maintained to a good standard. | None required. |
| Quality furniture Bins Cycle stands Seating | n/a | Not relevant. | None required. |
| Quality equipment | n/a | None required. | None required. |
| Provide built facilities in clean, safe and usable condition | n/a | Not relevant. | None required. |
| Contains attractive plants and | n/a | Not relevant. | None required. |
| landscape elements Well maintained (natural features) | | Grass cleanly cut, few | |

| Bio diverse supporting ecological networks | Score | Comment | Potential Action |
|---|-------|---|--------------------------|
| Contribute positively to biodiversity (habitats and species) | n/a | Not relevant. | None required. |
| Contribute positively to landscape setting | 2 | Adequate relationship | None required currently. |
| Connect with wider green networks | 4 | Connected very well into wider green network | None required. |
| Promote activity, health and well being | Score | Comment | Potential Action |
| Provide diverse play, sport and recreational facilities | n/a | Not relevant. | None required. |
| Provide places for social interaction | 2 | Some social interaction. | None required. |
| Contains high quality appropriate and carefully sited facilities to meet user needs | n/a | Not relevant. | None required. |
| Community benefits | Score | Comment | Potential Action |
| Safe and welcoming | 4 | No areas of poor visibility or entrapment points. | None required. |
| Appropriate lighting levels | n/a | None required. | None required. |
| Provide good routes to wider community facilities | 2 | Not connected to designated routes but quiet roads. | None required. |
| Sense of local identity and place | 4 | Clear sense of local identity and place. | None required. |
| Opportunities for community involvement in management | n/a | Not relevant. | None required. |

Additional Comments: Interesting history and good views out of site. Very peaceful place to be.

Open Space Survey Form

Site Description

| Open Space: Pierowall Shoreline | | | Surveyed by: Charlotte Slater | |
|---------------------------------|--|--|-------------------------------|--|
| | | | Area: Pierowall | |

Type of open space:

| 6.1 Public Parks and Gardens | | 6.6 Green Corridors | |
|---|---|--|--|
| 6.2 Private Gardens or Grounds | | 6.7 Natural/Semi-Natural Greenspace | |
| 6.3 Amenity Greenspace | X | 6.8 Other Functional Greenspace | |
| 6.4 Playspace for Children and Teenagers | | 6.9 Civic Space | |
| 6.5 Sports Areas | | 6.10 Other Open Space | |

Description:

| Area of grass along shoreline | | |
|--|-------------|--|
| Boundary Features Wall Fence Planting Landscape feature | Open access | |
| Surfacing • Hard • Soft | Grass | |
| Landscaping/natural features • Planting / vegetation / habitat • Geology • Water body | The sea. | |

| Other built features Club House Maintenance shed Play Equipment | n/a |
|--|---|
| Facilities Sports grounds Toilets/ Changing room Slipway Furniture Bins / Dog waste disposal | Toilets, jetty, picnic benches, bus shelter |
| Access/entrances Open Access Gates (type) Stiles | Open access |
| Paths Gravel Sealed Informal / desire lines | Informal. |
| Car Parking Within the open spaces In close proximity None | Within space |
| Signage Welcome Regulatory Informative / interpretation | Interpretation board and sign for toilets. |

Open Space Function:

| Recreation Sports/Games Walking/Jogging/Running Art | Walking/jogging/running. |
|---|---------------------------------|
| Education Sports/Games Wildlife/Plants Play formal / informal Social | Informal play, wildlife, social |
| Events Local Agricultural Shows Music Events Tournaments / leagues | n/a |

| Visual Amenity Views within the site Views out of the site Open space provides a beneficial setting | Nice views out from site. |
|--|--------------------------------|
| BiodiversityPlanted areasNatural areas | Natural shoreline below space. |
| Cultural/Historical Within the site View out of the site Open space provides a beneficial setting | A part in the Orkneyinga Saga |

Usage:

| Usage: | | | 1- |
|-----------------------|---|------------------|---------------------------------------|
| User Group: | | X | Comments |
| Children | | X | Used by most of the community at some |
| Teenager/ Young Adult | | X | – point, |
| Adults | | X | _ |
| Families | | X | _ |
| Elderly | | X | _ |
| When space is used: | Χ | Comments | |
| Morning | Х | Depending on the | weather |
| A (1 | X | - | |
| Afternoon | X | | |
| Evening | X | - | |
| Seasonal Use: | X | Comments | |
| Spring | Х | Depending on the | weather. |
| Summer | X | - | |
| Autumn | X | - | |
| | | | |

Site Scoring – Quality Assessment

Scoring System:

| 4- Excellent | 3. Good condition | 2. Fair condition, | 1. Poor condition, | 0. Not fit for |
|-------------------|----------------------|--------------------|--------------------|----------------------|
| condition, no | no immediate | minor maintenance | immediate | purpose/unsafe, |
| improvement | improvements. | required. See | maintenance | major action |
| necessary. Review | Review in 5yrs time. | actions. | required. See | required before use. |
| in 10yrs time. | | | actions. | See actions |
| - | | | | immediately. |

| Accessible and well connected | Score | Comment | Potential Action |
|--|-------|---|--|
| Well located, close to community | 4 | In the heart of the village. | None required. |
| Disabled access | 2 | Some accessibility. | None required. |
| Quality Paths, fit for purpose | n/a | Not relevant. | None required. |
| Accessible entrances in the right places | n/a | Open access. | None required. |
| Connected to path network/ core path | n/a | Not relevant. | None required. |
| Good signage | 3 | Some information available. | None required. |
| Attractive and Appealing | Score | Comment | Potential Action |
| Attractive with positive image | 3 | Located next to a road but quiet area. | None required. |
| Quality materials used | 2 | Suitable materials used. | None required. |
| Quality furniture • Bins • Cycle stands • Seating | 3 | In good condition. | More bins could be provided. |
| Quality equipment | n/a | Not relevant. | None required. |
| Provide built facilities in clean, safe and usable condition | 3 | On site toilets | None required. |
| Contains attractive plants and landscape elements | 0 | Just grass | Some variety in planting could enhance the space and reduce maintenance costs. |
| Well maintained (natural features) | 3 | Grass cleanly cut, some weeds. | None required. |
| Bio diverse supporting ecological networks | Score | Comment | Potential Action |
| Contribute positively to biodiversity (habitats and species) | 0 | Mainly grass. | Give space some variety in planting. |

| Contribute positively to landscape setting | 2 | Adequate relationship. | Planting could create a better balance between elements. |
|---|-------|--|--|
| Connect with wider green networks | 4 | Integrated into the wider green networks very well. | None required. |
| | | | |
| Promote activity, health and well being | Score | Comment | Potential Action |
| Provide diverse play, sport and recreational facilities | n/a | Not relevant. | None required. |
| Provide places for social interaction | 3 | Good opportunity for social interaction. | None required. |
| Contains high quality appropriate and carefully sited facilities to meet user needs | 3 | Good facilities sited appropriately for most users. | None required. |
| | | | |
| Community benefits | Score | Comment | Potential Action |
| Safe and welcoming | 4 | No areas of poor visibility or entrapment points. | None required. |
| Appropriate lighting levels | n/a | Not relevant. | None required. |
| Provide good routes to wider community facilities | 2 | Not connected to designated routes but quiet roads. | None required. |
| O an a set la set i dentito en el miser | 3 | Good sense of local None required. identity and place onsite and through views to the surrounding area. | |
| Sense of local identity and place | 0 | identity and place onsite and through views to the | |

Additional Comments:

Space would benefit from more planting. Nice place to sit and enjoy the view on a bonny day.

Open Space Survey Form

Site Description

| Open Space: Westray Community School | | Surve | yed by: Charlotte Slater |
|--------------------------------------|---------------------|-------|--------------------------|
| Ownership: Public | Managed by: Council | | Area: Pierowall |

Type of open space:

| 6.1 Public Parks and Gardens | | 6.6 Green Corridors | |
|---|---|--|--|
| 6.2 Private Gardens or Grounds | Х | 6.7 Natural/Semi-Natural Greenspace | |
| 6.3 Amenity Greenspace | | 6.8 Other Functional Greenspace | |
| 6.4 Playspace for Children and Teenagers | Х | 6.9 Civic Space | |
| 6.5 Sports Areas | X | 6.10 Other Open Space | |

Description:

| Description: | |
|--|--|
| Play area, football pitch, netb | all court |
| Boundary Features Wall Fence Planting Landscape feature | Stone wall, metal fence and wooden fence |
| Surfacing • Hard • Soft | Grass, tarmac, safety matting and concrete |
| Landscaping/natural features • Planting / vegetation / habitat • Geology • Water body | Only grass |

| Other built features Club House Maintenance shed Play Equipment | Play equipment |
|--|---|
| Facilities Sports grounds Toilets/ Changing room Slipway Furniture Bins / Dog waste disposal | Football pitch, netball court, indoor swimming pool, some seating |
| Access/entrances Open Access Gates (type) Stiles | Kissing gates into the play area |
| Paths Gravel Sealed Informal / desire lines | Tarmac |
| Car Parking Within the open spaces In close proximity None | Car parking at the rear of the school |
| Signage Welcome Regulatory Informative / interpretation | About the funding for the play area and no dogs sign |

Open Space Function:

| Recreation Sports/Games Walking/Jogging/Running Art | Sports/ games |
|---|--|
| Education Sports/Games Wildlife/Plants Play formal / informal Social | Sports/games, formal/informal play, social |
| Events Local Agricultural Shows Music Events Tournaments / leagues | Football games (parish cup?) inter island games. |

| Visual Amenity Views within the site Views out of the site Open space provides a beneficial setting | Views out of the bay. |
|--|-----------------------|
| BiodiversityPlanted areasNatural areas | n/a |
| Cultural/Historical Within the site View out of the site Open space provides a beneficial setting | n/a |

Usage:

| User Group: | | | Χ | Comments |
|---|-------------|--------------|----------|--------------------------------------|
| Children | | | Х | Mainly children during school breaks |
| Teenager/ Young Adult | | | | |
| Adults | | | | - |
| Families | | | Х | - |
| Elderly | | | | - |
| When space is used: | Χ | Comments | 1 | |
| Morning | Х | During brea | ak times | 3 |
| Afternoon | X | _ | | |
| Evening | | | | |
| Seasonal Use: | X | Comments | | |
| Spring | Х | All year rou | nd | |
| Summer | X | - | | |
| Autumn | X | _ | | |
| Winter | X | - | | |
| Seasonal Use: Spring Summer Autumn | X X X | _ | nd | |

Site Scoring – Quality Assessment

Scoring System:

| 4- Excellent | 3. Good condition | 2. Fair condition, | 1. Poor condition, | 0. Not fit for |
|-------------------|----------------------|--------------------|--------------------|----------------------|
| condition, no | no immediate | minor maintenance | immediate | purpose/unsafe, |
| improvement | improvements. | required. See | maintenance | major action |
| necessary. Review | Review in 5yrs time. | actions. | required. See | required before use. |
| in 10yrs time. | | | actions. | See actions |
| | | | | immediately. |

| Accessible and well connected | Score | Comment | Potential Action |
|--|-------|--|---|
| Well located, close to community | 4 | In the heart of the village | None required |
| Disabled access | 3 | Good wheelchair access | None required |
| Quality Paths, fit for purpose | 3 | Paths generally very good. | None required |
| Accessible entrances in the right places | 3 | Entry points in good location, accessible and in good condition. | None required |
| Connected to path network/ core path | 3 | Paths to and through the site, some crossing of roads required but not a safety issue. | None required |
| Good signage | 2 | Limited information available. | None required currently. |
| | | | |
| Attractive and Appealing | Score | Comment | Potential Action |
| Attractive with positive image | 2 | Located next to a main road but would not deter users. Some litter but doesn't detract from overall appearance of site. | Tidy up litter. |
| Quality materials used | 2 | Suitable materials used. | None required |
| Quality furniture • Bins • Cycle stands • Seating | 2 | Adequate litter bins (no dogs allowed) and seating in average condition. | None required currently |
| Quality equipment | 2 | Equipment and surface in reasonable condition, potential improvements needed in the future. | Improvements may be required in future. |
| Provide built facilities in clean, safe and usable condition | 4 | Easy access to school and swimming pool, well signed. | None required |
| Contains attractive plants and landscape elements | 0 | Only grass. | More variety in planting |

| Well maintained (natural features) | 3 | Grass cleanly cut, few weeds. | None required |
|---|-------|---|---|
| Bio diverse supporting ecological networks | Score | Comment | Potential Action |
| Contribute positively to biodiversity (habitats and species) | 0 | Opportunity to support biodiversity not taken. | Include more planting in the space. |
| Contribute positively to landscape setting | 1 | Good recreational and amenity but no natural elements. | Include more planting to give variety. |
| Connect with wider green networks | 3 | Integrated into the wider green network well. | None required |
| Promote activity, health and well being | Score | Comment | Potential Action |
| Provide diverse play, sport and recreational facilities | 3 | Good balance of activities for various user groups. | None required |
| Provide places for social interaction | 3 | Good opportunity for social interaction. | None required |
| Contains high quality appropriate and carefully sited facilities to meet user needs | 3 | Good facilities sited appropriately for most users. | None required |
| Community bonofito | Score | Comment | Potential Action |
| Community benefits | | | |
| Safe and welcoming | 4 | No areas of poor visibility or entrapment points. | None required |
| Appropriate lighting levels | n/a | None required | None required |
| Provide good routes to wider community facilities | 4 | Well connected to designated routes. | None required |
| Sense of local identity and place | 2 | Small sense of local identity and place through views to surrounding area. | Give space some identity with planting or art work. |
| Opportunities for community involvement in management | 0 | No community involvement. | Community involvement could reduce maintenance costs. |

Additional Comments:

Good variety of play equipment just needs some planting to improve the natural element.

Open Space Survey Form

Site Description

| Open Space: Westray Herita | age Centre | Surve | yed by: Charlotte Slater |
|----------------------------|---------------------------------------|-------|--------------------------|
| | Managed by: Westray Heritage Trust | | Area: Pierowall |

Type of open space:

| 6.1 Public Parks and Gardens | Х | 6.6 Green Corridors | |
|---|---|--|--|
| 6.2 Private Gardens or Grounds | | 6.7 Natural/Semi-Natural Greenspace | |
| 6.3 Amenity Greenspace | | 6.8 Other Functional Greenspace | |
| 6.4 Playspace for Children and Teenagers | | 6.9 Civic Space | |
| 6.5 Sports Areas | | 6.10 Other Open Space | |

Decorinti

| Description: | |
|--|-----------------------------------|
| Garden around the centre wh some larger exhibits. | ich includes |
| Boundary Features Wall Fence Planting Landscape feature | Stone wall and flagstone wall. |
| Surfacing • Hard • Soft | Grass, paving |
| Landscaping/natural features • Planting / vegetation / habitat • Geology • Water body | Rockery planting and flower beds. |

| Other built features Club House Maintenance shed Play Equipment | Heritage centre, exhibits |
|--|----------------------------|
| Facilities Sports grounds Toilets/ Changing room Slipway Furniture Bins / Dog waste disposal | Bench |
| Access/entrances Open Access Gates (type) Stiles | Open access |
| Paths Gravel Sealed Informal / desire lines | Paving stones |
| Car Parking Within the open spaces In close proximity None | Across the road |
| Signage Welcome Regulatory Informative / interpretation | Informative about exhibits |

Open Space Function:

| Recreation Sports/Games Walking/Jogging/Running Art | Walking |
|---|-----------------|
| Education Sports/Games Wildlife/Plants Play formal / informal Social | History, social |
| Events Local Agricultural Shows Music Events Tournaments / leagues | n/a |

| Visual Amenity Views within the site Views out of the site Open space provides a beneficial setting | Nice visual amenity within site and out to the bay |
|--|--|
| BiodiversityPlanted areasNatural areas | Planted flower beds and rockery |
| Cultural/Historical Within the site View out of the site Open space provides a beneficial setting | Sperm whale skeleton, boat noust and tangle dyke |

Usage:

| Usage: | | i | | |
|-----------------------|----------|-----------------|----------|---|
| User Group: | | X | K | Comments |
| Children | Children | | <u> </u> | People interested in Westray's heritage |
| Teenager/ Young Adult | | × | (| |
| Adults | | X | (| - |
| Families | | X | <u> </u> | |
| Elderly | | X | <u> </u> | |
| When space is used: | X | Comments | | |
| Morning | Х | Mainly when cer | ntre | is open |
| A (1 | | _ | | |
| Afternoon | Х | | | |
| Evening | | - | | |
| Seasonal Use: | X | Comments | | |
| Spring | X | Mainly when cer | ntre | is open (May- September) |
| Summer | X | - | | |
| Autumn | | - | | |
| Winter | | _ | | |
| | | | | |

Site Scoring – Quality Assessment

Scoring System:

| 4- Excellent | 3. Good condition | 2. Fair condition, | 1. Poor condition, | 0. Not fit for |
|-------------------|----------------------|--------------------|--------------------|----------------------|
| condition, no | no immediate | minor maintenance | immediate | purpose/unsafe, |
| improvement | improvements. | required. See | maintenance | major action |
| necessary. Review | Review in 5yrs time. | actions. | required. See | required before use. |
| in 10yrs time. | | | actions. | See actions |
| - | | | | immediately. |

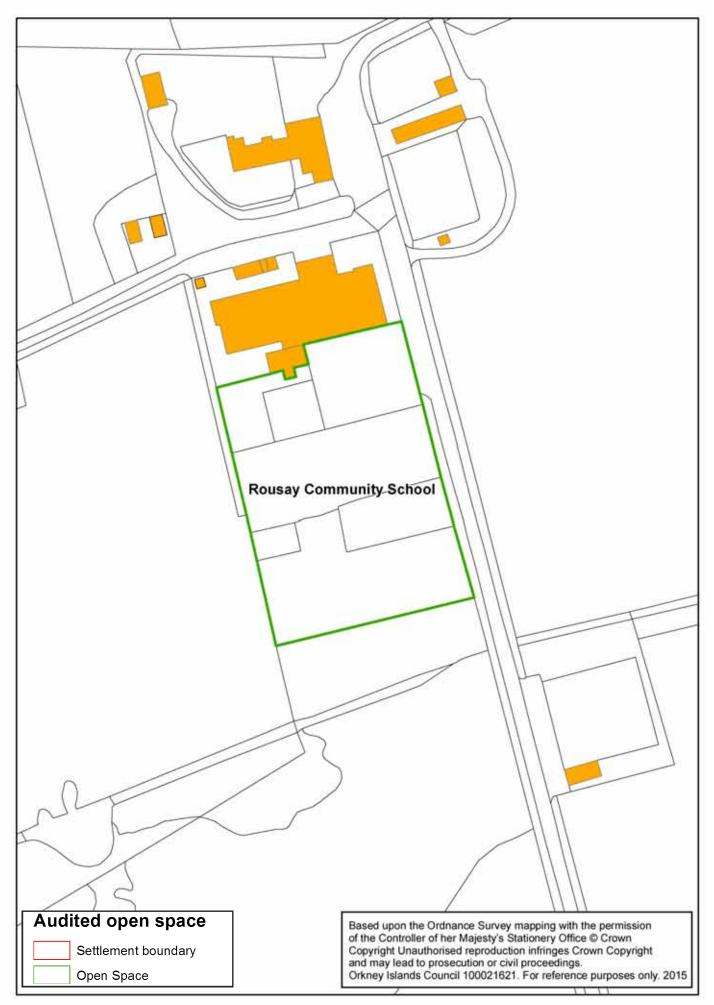
| Accessible and well connected | Score | Comment | Potential Action |
|---|-------|---|------------------|
| Well located, close to community | 4 | In the centre of the village. | None required. |
| Disabled access | 3 | Good disabled access. | None required. |
| Quality Paths, fit for purpose | 4 | In very good condition. | None required. |
| Accessible entrances in the right places | n/a | Open access | None required. |
| Connected to path network/ core path | 3 | Paths through the site, crossing of road required but not a safety issue. | None required. |
| Good signage | 4 | Information available on exhibits and heritage centre. | None required. |
| | 0 | 0 | |
| Attractive and Appealing | Score | Comment | Potential Action |
| Attractive with positive image | 4 | Very peaceful, no vandalism or litter. | None required. |
| Quality materials used | 4 | Excellent materials used and maintained to a high standard. | None required. |
| Quality furniture Bins Cycle stands Seating | 3 | Bench in good condition. | None required. |
| Quality equipment | n/a | Not relevant. | None required. |
| Provide built facilities in clean, safe and usable condition | 4 | Heritage centre well maintained. | None required. |
| Contains attractive plants and landscape elements | 4 | Planting is varied, appealing and contributes to the overall quality of the space. | None required. |
| Well maintained (natural features) | 4 | Planting very well maintained. | None required. |
| | | | |

| Bio diverse supporting ecological networks | Score | Comment | Potential Action |
|---|-------|---|----------------------------|
| Contribute positively to biodiversity (habitats and species) | 2 | Mainly for informal amenity | More work on biodiversity. |
| Contribute positively to landscape setting | 3 | Good balance between elements. | None required. |
| Connect with wider green networks | 3 | Integrated into the wider green network well. | None required. |
| Promote activity, health and well being | Score | Comment | Potential Action |
| Provide diverse play, sport and recreational facilities | n/a | Not relevant | None required. |
| Provide places for social interaction | 3 | Good opportunity for social interaction. | None required. |
| Contains high quality appropriate and carefully sited facilities to meet user needs | 3 | Good facilities sited appropriately for most users. | None required. |
| Community benefits | Score | Comment | Potential Action |
| Safe and welcoming | 4 | No areas of poor visibility or entrapment points. | None required. |
| Appropriate lighting levels | n/a | Not relevant. | None required. |
| Provide good routes to wider community facilities | 2 | Not connected to designated routes but quiet roads. | None required. |
| Sense of local identity and place | 4 | Clear sense of local identity and place. | None required. |
| Opportunities for community involvement in management | 4 | Active community involvement. | None required. |

Additional Comments:

Good space and excellent idea to continue the exhibition outside.

Rousay Community School



| S | mmunity School (no | t within nearest s | Rousay Community School (not within nearest settlement boundary) | () | | | | | | | |
|-----------|--------------------|--------------------|--|--------------------|-----|-----------|----------------------------|--------|----|-----------------|------------|
| Reference | Name of Site | Management | Management PAN65 Typology | Sub Category | Sco | ore crite | Score criteria breakdown % | ıkdown | | Overall Overall | Overall |
| | | | | | AWC | AA | AWC AA BD | ΡA | CB | ocore | score % |
| R001 | Rousay | Council | 6.2 Private | 6.22 Schools | 63 | 88 | 100 | 75 | 63 | 92/65 | 78 |
| _ | Community | | Gardens or | | | | | | | | |
| _ | School | | Grounds | | | | | | | | |
| _ | | | 6.4 Playspace for | I | | | | | | | |
| _ | | | Children and | | | | | | | | |
| _ | | | Teenagers | | | | | | | | |
| | | | 6.5 Sports Areas | 6.51 Playing Field | | | | | | | |

Score criteria key: AWC - Accessible and well connected; AA- Attractive and appealing; BD- Bio diverse supporting ecological networks; PA- Promote activity, health and wellbeing; and CB- Community benefits.

Open Space Survey Form

Site Description

| Open Space: Rousay Comm | Surveyed by: Alan Muir | | |
|-------------------------|------------------------|--------------|--|
| Ownership: Council | Managed by: Council | Area: Rousay | |

Type of open space:

| 6.1 Public Parks and Gardens | | 6.6 Green Corridors | |
|--|---|--|--|
| 6.2 Private Gardens or Grounds | X | 6.7 Natural/Semi-Natural Greenspace | |
| 6.3 Amenity Greenspace | | 6.8 Other Functional Greenspace | |
| 6.4 Playspace for Children and Teenagers | X | 6.9 Civic Space | |
| 6.5 Sports Areas | X | 6.10 Other Open Space | |

Description:

School grounds composed of play area, grass field and tarmac areas. Boundary Features Stone wall, timber picket fence and timber posts with mesh. Dyke footbridge is associated with private land. Wall Fence Less rigid boundary to the west around the wildlife Planting pond is currently in development. Landscape feature Grass, grass with synthetic underlay and tarmac. Surfacing Hard Soft Landscaping/natural Grass, trees and plant box area. features Planting / vegetation / habitat

- Geology
- Water body

| Other built features Club House Maintenance shed Play Equipment | Poly tunnel, wildlife pond, plant boxes and football goals with nets. Timber sheds within planting area and play area. Play equipment includes two playhouses with slides and climbing frame, rocking horses and swings. |
|---|--|
| Facilities Sports grounds Toilets/ Changing room Slipway Furniture Bins / Dog waste disposal | Football pitch, benches and bins. |
| Access/entrances Open Access Gates (type) Stiles | Metal gates along boundary. Timber gates within grounds include a kissing gate into play area. |
| Paths Gravel Sealed Informal / desire lines | N/A |
| Car Parking Within the open spaces In close proximity None | Parking is out with boundary wall of school. |
| Signage Welcome Regulatory Informative / interpretation | School name and visitor information. Play area signage. |

Open Space Function:

| Recreation Sports/Games Walking/Jogging/Running Art | Sports, games, walking, jogging, running with artistic markings to tarmac. |
|--|--|
| Education • Sports/Games • Wildlife/Plants • Play formal / informal • Social | Sports, games, wildlife, plants, play (both formal and informal) and social. Social play aspect aided by school protocols to encourage children to play together by using particular areas of school grounds as well as making games up. |
| Events Local Agricultural Shows Music Events Tournaments / leagues | Football pitch used on Sundays but not allowed to be used during months of October to April. Grounds also used for events out with school hours including recently by the Salvation Army. |

| Visual Amenity Views within the site Views out of the site Open space provides a beneficial setting | Views to wider landscape including coastline. |
|--|---|
| BiodiversityPlanted areasNatural areas | Grass, trees, birdhouses and planting boxes. Some flowering around edge of play area and wildlife pond. |
| Cultural/Historical Within the site View out of the site Open space provides a beneficial setting | Beneficial community facility. |

Usage:

| | X | | Comments | |
|---|---------------------------------|--|--|---|
| | Х | | | |
| | Х | | | |
| | Х | | More so to supervise. | |
| | Х | | | |
| | Х | | | |
| X | Comments | | | |
| Х | | | | |
| Х | | | | |
| Х | | | | |
| X | Comments | | | |
| Х | | | | |
| Х | | | | |
| Х | | | | |
| Х | | | | |
| | X X X X X X X | X X X X X X Comments X X X Comments X X X Comments X X X X X X X X X X X X X X X X X X X | X X X X X X X Comments X X X Comments X X X Comments X X X X X X X X X X X X X X X X X X X | X X |

Site Scoring – Quality Assessment

Scoring System:

| 4- Excellent | 3. Good condition | 2. Fair condition, | 1. Poor condition, | 0. Not fit for |
|-------------------|----------------------|--------------------|--------------------|----------------------|
| condition, no | no immediate | minor maintenance | immediate | purpose/unsafe, |
| improvement | improvements. | required. See | maintenance | major action |
| necessary. Review | Review in 5yrs time. | actions. | required. See | required before use. |
| in 10yrs time. | | | actions. | See actions |
| | | | | immediately. |

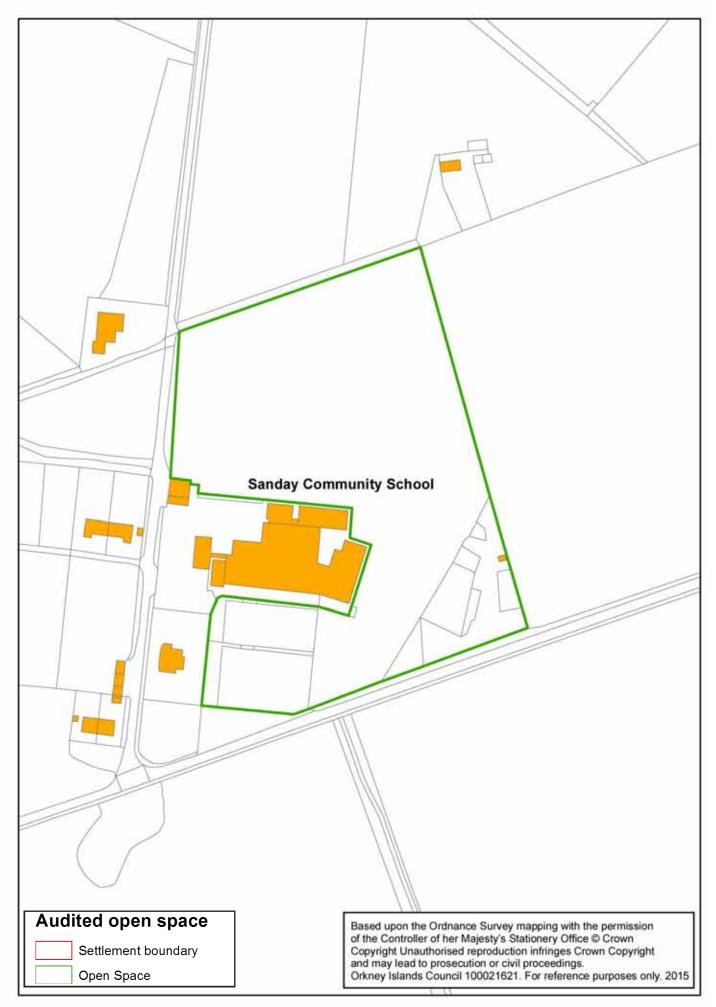
| Accessible and well connected | Score | Comment | Potential Action |
|---|------------|--|--|
| Well located, close to community | 1 | Outside settlement and some distance away. Addressing through public transport unrealistic due to isle context. Can be reached via local taxi. | None required. |
| Disabled access | 3 | Parking space available. Majority of grounds have disabled access with stepped planting area only issue. | Provide suitable access onto raised planting area. |
| Quality Paths, fit for purpose | N/A | Not relevant. | None required. |
| Accessible entrances in the right places | 4 | Good condition and numerous access points. | None required. |
| Connected to path network/ core path | N/A | Not relevant due to location. | None required. |
| Good signage | 2 | Overall in good condition. Play area information sign faded and could be replaced. | Replace play area sign. |
| | 0 | 0 amm and | Deterrick Action |
| Attractive and Appealing Attractive with positive image | Score 4 | Comment Aided by location. No litter evident. | Potential Action None required. |
| Quality materials used | 3 | Materials to a good standard. | None required. |
| Quality furniture • Bins • Cycle stands • Seating | 4 | Dog bins not applicable. Cycle stand provided. | None required. |
| Quality equipment | 4 | Play equipment in excellent condition. | None required. |
| Provide built facilities in clean, safe and usable condition | N/A | Not relevant. | None required. |

| | | [] | |
|---|-------|--|--|
| Contains attractive plants and landscape elements | 3 | Various trees and flowering complimented by pond and planting boxes. | None required. |
| Well maintained (natural features) | 3 | Some weeds but interesting details such as longer grass for football halfway line. | None required. |
| | _ | | |
| Bio diverse supporting ecological networks | Score | Comment | Potential Action |
| Contribute positively to biodiversity (habitats and species) | 4 | Birdhouses, pond, trees and planting boxes aid this. | None required. |
| Contribute positively to landscape setting | 4 | Very good balance of elements. | None required. |
| Connect with wider green networks | 4 | Aided by context and grass verges along road. | None required. |
| | | | |
| Promote activity, health and well being | Score | Comment | Potential Action |
| Provide diverse play, sport and | 3 | Focused towards | None required. |
| recreational facilities | | younger age groups but good range offered. | |
| Provide places for social interaction | 3 | Nature of school play also helped by protocols in place to focus play to particular areas. Less applicable out with school times. | None required. |
| Contains high quality appropriate and carefully sited facilities to meet user needs | N/A | Not relevant. | None required. |
| | 0 | | |
| Community benefits | Score | Comment | Potential Action |
| Safe and welcoming | 3 | Some visibility issues for northern tarmac areas but only minor. | None required. |
| Appropriate lighting levels | N/A | Not relevant to isle context but floodlighting could lengthen possible usage of playing field. | None required. |
| Provide good routes to wider community facilities | 2 | Location hinders this as out with settlement. Resolving via transport links not applicable. | None required. |
| Sense of local identity and place | 3 | Aided by views. | None required. |
| Opportunities for community involvement in management | 2 | Through events out with school times. | Check feasibility to increase ownership and resultant management of space. |

Additional Comments:

Location out with settlement detracts from what is an otherwise good quality space in terms of play equipment, sport opportunities and biodiversity attributes. Tarmac provides suitable alternative area during wet conditions with replacement of play area information sign only main issue to address.

Sanday Community School



| Sanday Cor | mmunity School (no | t within nearest s | Sanday Community School (not within nearest settlement boundary) | () () | | | | | | | |
|------------|--------------------|--------------------|--|--------------------|-----|-----------|-----------|----------------------------|----|-----------------|------------|
| Reference | Name of Site | Management | Management PAN65 Typology | Sub Category | Scc | ore crite | ria brea | Score criteria breakdown % | % | Overall Overall | Overall |
| | | | | | AWC | AA | AWC AA BD | ΡA | CB | ocore | score % |
| SA01 | Sanday | Council | 6.2 Private | 6.22 Schools | 54 | 75 | 83 | 100 | 65 | 96/69 | 72 |
| | Community | | Gardens or | | | | | | | | |
| | School | | Grounds | | | | | | | | |
| | | | 6.4 Playspace for | I | | | | | | | |
| | | | Children and | | | | | | | | |
| | | | Teenagers | | | | | | | | |
| | | | 6.5 Sports Areas | 6.51 Playing Field | | | | | | | |

Score criteria key: AWC - Accessible and well connected; AA- Attractive and appealing; BD- Bio diverse supporting ecological networks; PA- Promote activity, health and wellbeing; and CB- Community benefits.

Open Space Survey Form

Site Description

| | | | yed by: Susan Shearer |
|--|---------------------------------|-------|-----------------------|
| | Managed by: Orkney I Council | sland | Area: Sanday |

Type of open space:

| 6.1 Public Parks and Gardens | | 6.6 Green Corridors | |
|---|---|--|--|
| 6.2 Private Gardens or Grounds | Х | 6.7 Natural/Semi-Natural Greenspace | |
| 6.3 Amenity Greenspace | | 6.8 Other Functional Greenspace | |
| 6.4 Playspace for Children and Teenagers | Х | 6.9 Civic Space | |
| 6.5 Sports Areas | Х | 6.10 Other Open Space | |

Description:

| Spaces associated with school field, tennis court/ netball cou nature garden. | |
|---|--|
| Boundary Features • Wall • Fence • Planting • Landscape feature | Mixture of all |
| Surfacing • Hard • Soft | Both |
| Landscaping/natural features • Planting / vegetation / habitat • Geology • Water body | Part of open space set out as nature garden for the school |

| Other built features Club House Maintenance shed Play Equipment | Equipment shed Club house with playing fields and "stage" area |
|--|--|
| Facilities Sports grounds Toilets/ Changing room Slipway Furniture Bins / Dog waste disposal | Playing fields, tennis/netball court, toilets/ changing room, benches. |
| Access/entrances Open Access Gates (type) Stiles | gates |
| Paths Gravel Sealed Informal / desire lines | tarmac |
| Car Parking Within the open spaces In close proximity None | In close proximity for school and community facilities. |
| Signage Welcome Regulatory Informative / interpretation | For school at the front and community facilities at the back |

Open Space Function:

| Recreation Sports/Games Walking/Jogging/Running Art | Sports/games, walking/jogging/ running |
|---|---|
| Education Sports/Games Wildlife/Plants Play formal / informal Social | Sports/games, wildlife, play and social |
| Events Local Agricultural Shows Music Events Tournaments / leagues | Annual agricultural show, tournaments. |

| Visual Amenity Views within the site Views out of the site Open space provides a beneficial setting | Area at the front more attractive than at the back. Good views out to the surrounding land and seascape. |
|--|--|
| BiodiversityPlanted areasNatural areas | Small wildlife garden |
| Cultural/Historical Within the site View out of the site Open space provides a beneficial setting | n/a |

Usage:

| Usage: | | i | - i |
|-----------------------|---|-------------------|--|
| User Group: | | X | Comments |
| Children | | Х | Mainly children but will be used by all user |
| Teenager/ Young Adult | | Х | groups for agricultural show for example. |
| Adults | | Х | |
| Families | | X | |
| Elderly | | X | |
| When space is used: | X | Comments | |
| Morning | Х | Mainly during bre | ak times |
| Afternoon | X | _ | |
| Evening | | - | |
| Seasonal Use: | X | Comments | |
| Spring | Х | Used all year rou | nd. |
| Summer | X | _ | |
| Autumn | X | - | |
| | X | | |

Site Scoring – Quality Assessment

Scoring System:

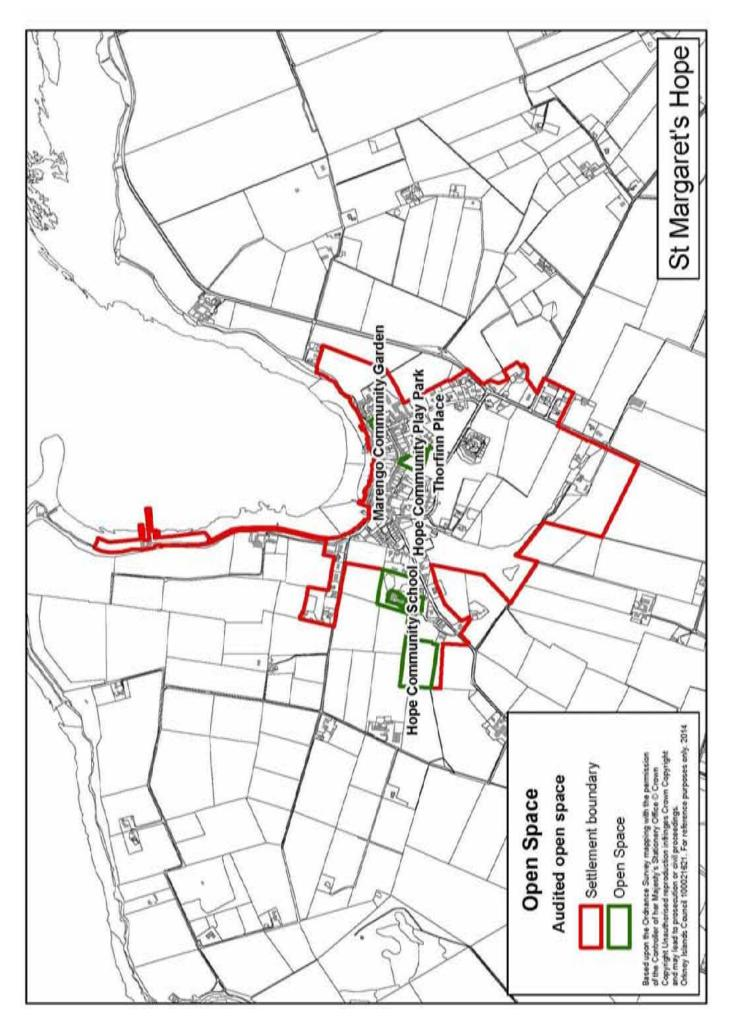
| 4- Excellent | 3. Good condition | 2. Fair condition, | 1. Poor condition, | 0. Not fit for |
|-------------------|----------------------|--------------------|--------------------|----------------------|
| condition, no | no immediate | minor maintenance | immediate | purpose/unsafe, |
| improvement | improvements. | required. See | maintenance | major action |
| necessary. Review | Review in 5yrs time. | actions. | required. See | required before use. |
| in 10yrs time. | | | actions. | See actions |
| - | | | | immediately. |

| Accessible and well connected | Score | Comment | Potential Action |
|---|-------|--|---|
| Well located, close to community | 1 | Is part of the community, in the middle of the island. | Future development could be considered around the school. |
| Disabled access | 4 | Excellent disabled access. | None required. |
| Quality Paths, fit for purpose | 3 | Paths generally good. | None required. |
| Accessible entrances in the right places | 3 | In good location and condition. | None required. |
| Connected to path network/ core path | 1 | Paths within site but not to the site. | Currently no action required. |
| Good signage | 1 | Limited information, all for the school. | Signage for outdoor space. |
| | | | |
| Attractive and Appealing | Score | Comment | Potential Action |
| Attractive with positive image | 4 | No noise, vandalism, or litter | None required. |
| Quality materials used | 3 | Good quality materials used. | None required. |
| Quality furniture • Bins • Cycle stands • Seating | 3 | Good quality furniture, no bins on site but no litter lying around either. | None required. |
| Quality equipment | 3 | Equipment in good condition | None required. |
| Provide built facilities in clean, safe and usable condition | 2 | Club house for playing fields not in good condition. | Club house needs maintenance |
| Contains attractive plants and landscape elements | 3 | | |
| Well maintained (natural features) | 3 | Good maintenance. | None required. |
| | | | |

| Bio diverse supporting ecological networks | Score | Comment | Potential Action |
|---|-------|---|---------------------------------|
| Contribute positively to biodiversity (habitats and species) | 3 | Good example of semi natural area. | None required. |
| Contribute positively to landscape setting | 3 | Good balance between elements. | None required. |
| Connect with wider green networks | 4 | Integrated into the wider green network very well. | None required. |
| Promote activity, health and well being | Score | Comment | Potential Action |
| Provide diverse play, sport and recreational facilities | 4 | Very good balance of activities for all user groups. | None required. |
| Provide places for social interaction | 4 | Plenty of opportunity for social interaction. | None required. |
| Contains high quality appropriate and carefully sited facilities to meet user needs | 4 | Very good facilities for all user groups. | None required. |
| Community benefits | Score | Comment | Potential Action |
| Safe and welcoming | 4 | No areas of poor visibility or entrapment points | None required. |
| Appropriate lighting levels | 2 | Lighting along main routes. | None required. |
| Provide good routes to wider community facilities | 2 | Not connected to designated routes but quiet roads. | None required. |
| Sense of local identity and place | 3 | Good sense of local identity on site and through views to the surrounding area | None required. |
| Opportunities for community involvement in management | 2 | Some community involvement | Potential for more involvement. |

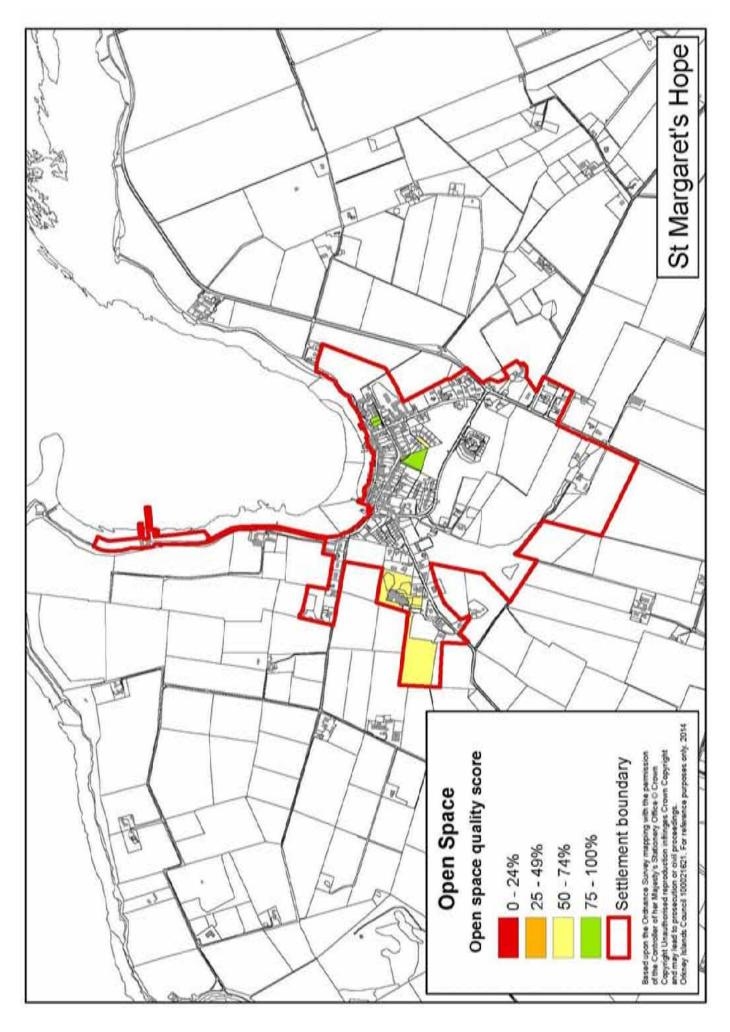
Additional Comments:

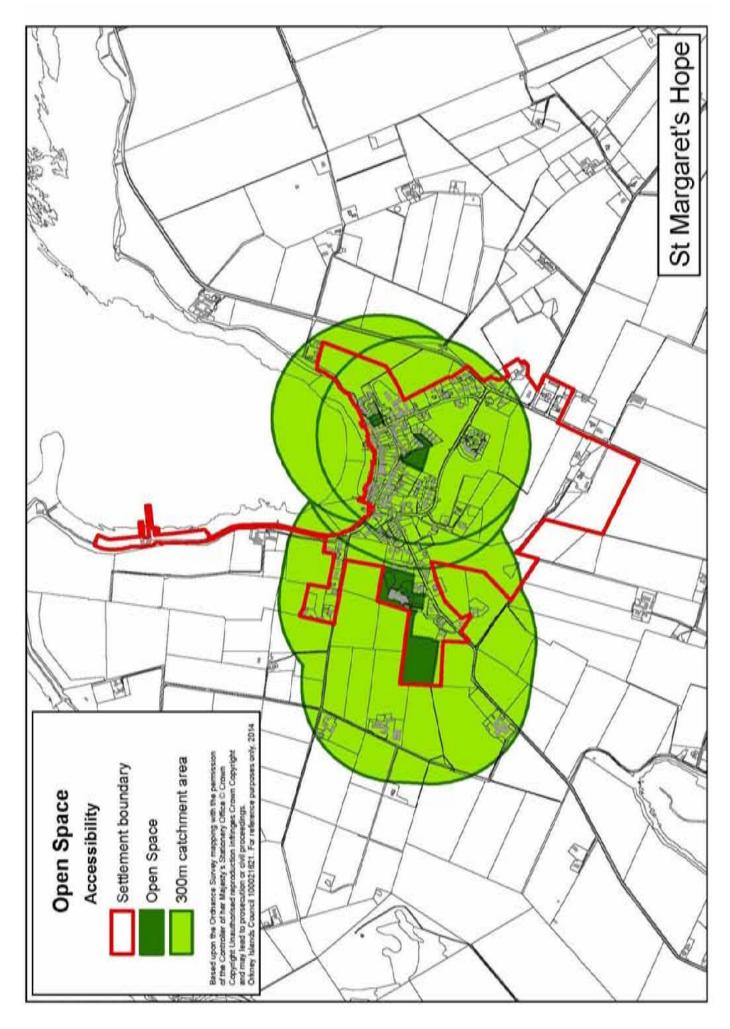
Excellent facilities at the "school end". Areas for improvement would be the changing area/ club house especially in appearance. Functionally the facilities with the fitness suite maybe used instead. School restricts the use of open space facilities to wider public until out of school hours.

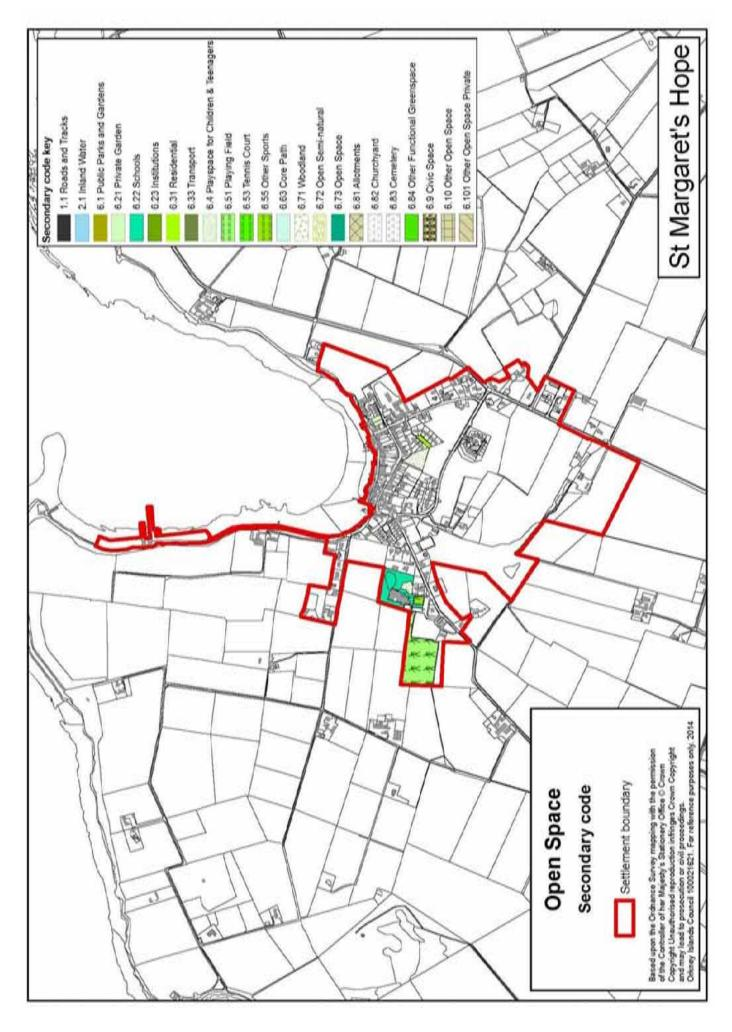


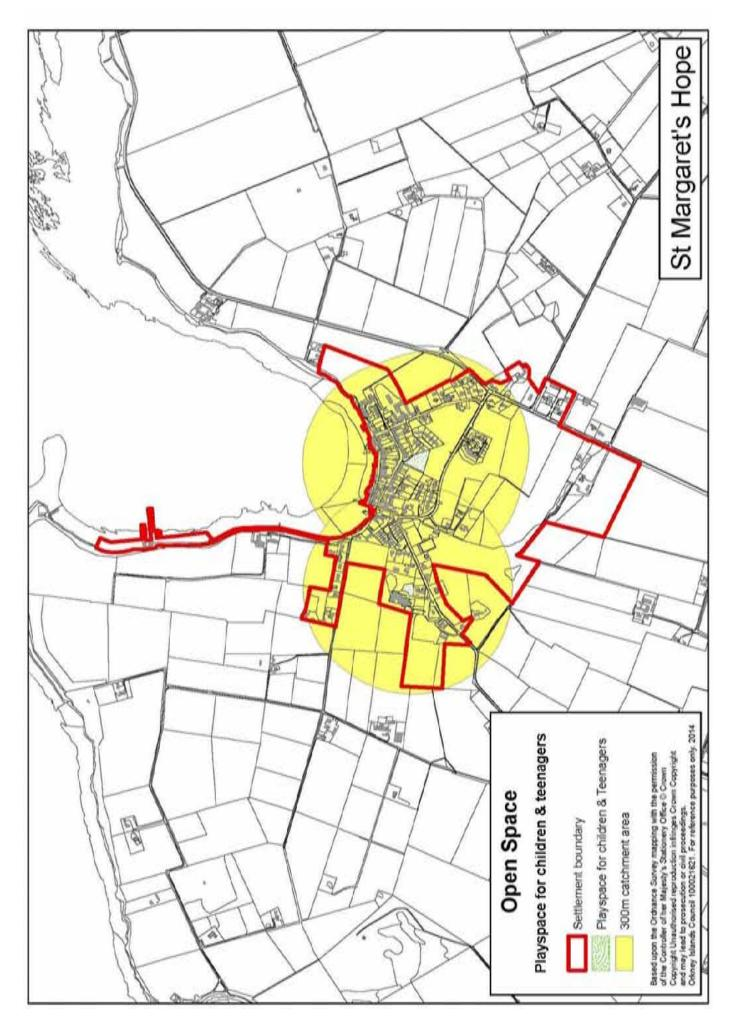
| St Margaret's Hope | et's Hope | | | | | | | | | To | Total Area: 3.02 ha | .02 ha |
|--------------------|--------------------------------|--------------------------------------|--|--|-----|----------|----------------------------|---------|-----|-------|---------------------|--------|
| Reference | Name of Site | Management | PAN65 Typology | Sub Category | Sco | re crite | Score criteria breakdown % | kdown (| % | _ | Overall | Area |
| | | | | | AWC | AA | BD | PA | B | score | score % | (na) |
| SH01 | Hope Community Play Park | Council | 6.4 Playspace for Children & Teenagers | | 88 | 88 | 75 | 88 | 100 | 74/84 | 88 | 0.34 |
| SH02 | Hope Community School | Council | 6.2 Private Gardens or Grounds 6.4 Playspace for 6.4 Playspace for Children & Teenagers 6.5 Sports Area | 6.22 Schools - 6.51 Playing field 6.55 Other Sports | 67 | 79 | 75 | 83 | 55 | 68/96 | 71 | 2.55 |
| SH03 | Marengo Community Garden | Volunteer committee of B&SRCGA | 6.1 Public Parks and Gardens | - | 88 | 06 | 83 | 50 | 81 | 64/76 | 84 | 0.08 |
| SH04 | Thorfinn Place | Council | 6.3 Amenity Greenspace | 6.31 Residential | 75 | 63 | 42 | 38 | 70 | 44/72 | 61 | 0.06 |
| | | | | | | | | | | | | |

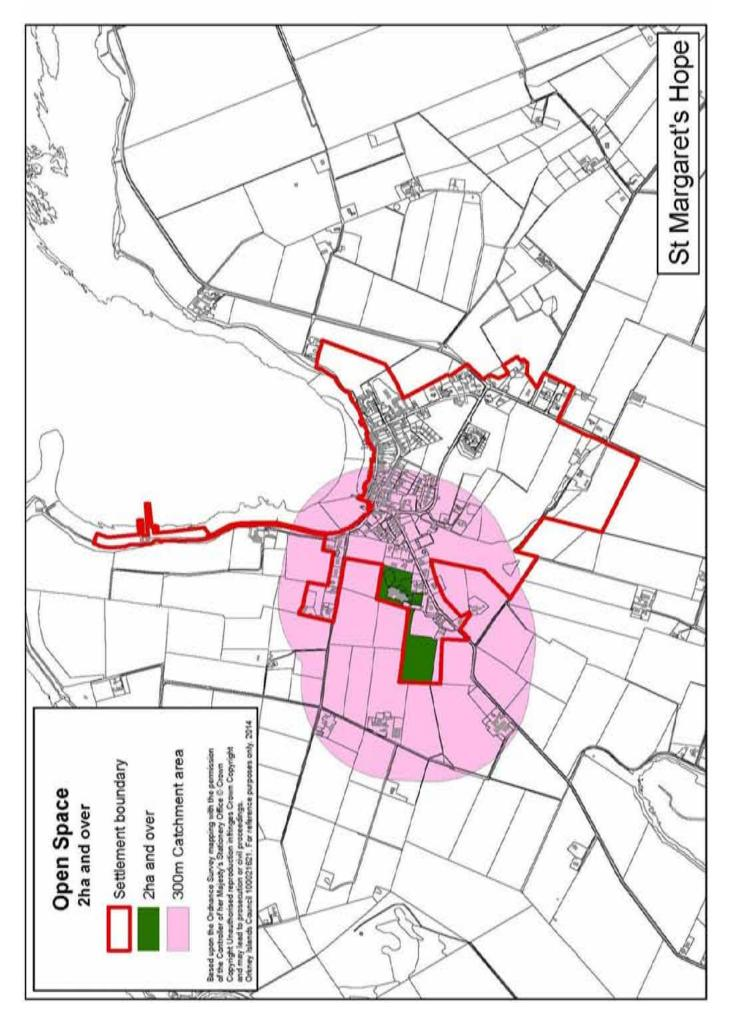
Score criteria key: AWC - Accessible and well connected; AA- Attractive and appealing; BD- Bio diverse supporting ecological networks; PA- Promote activity, health and wellbeing; and CB- Community benefits.











Open Space Survey Form

Site Description

| Open Space: Hope Community Play Park | | | yed by: Alan Muir |
|--------------------------------------|---------------------|--|--------------------------|
| Ownership: Council | Managed by: Council | | Area: St Margaret's Hope |

Type of open space:

| 6.1 Public Parks and Gardens | | 6.6 Green Corridors | |
|--|---|--|--|
| 6.2 Private Gardens or Grounds | | 6.7 Natural/Semi-Natural Greenspace | |
| 6.3 Amenity Greenspace | | 6.8 Other Functional Greenspace | |
| 6.4 Playspace for Children and Teenagers | X | 6.9 Civic Space | |
| 6.5 Sports Areas | | 6.10 Other Open Space | |

Description:

Large grass area with numerous items of play equipment. Paved path provides visual link to the space.



| Boundary Features Wall Fence Planting Landscape feature | Stone walls, timber posts with mesh and timber fencing at substation. |
|--|--|
| Surfacing • Hard • Soft | Grass, concrete paved style path, concrete plinths at picnic benches and rubber matting for play equipment. Some gravel at side of path beside substation. |
| Landscaping/natural features • Planting / vegetation / habitat • Geology • Water body | Grass with trees along east and south edges. |

| Other built features Club House Maintenance shed Play Equipment | Two sets of swings, rocket ride, climbing structure, climbing netscape, playhouse with slide and a wheelchair accessible roundabout. |
|--|---|
| Facilities Sports grounds Toilets/ Changing room Slipway Furniture Bins / Dog waste disposal | Two picnic table benches and a bin. |
| Access/entrances Open Access Gates (type) Stiles | Back Road and most southern access off Thorfinn Place are timber kissing gates. Access via route off Church Road is a metal kissing gate. |
| Paths Gravel Sealed Informal / desire lines | Concrete path with paved stone effect which goes between the Church Road and Back Road accesses. Section of mesh pulled down to allow informal access from southwest corner. |
| Car Parking Within the open spaces In close proximity None | Available on Back Road but not visible from space. Also car park off Church Road. |
| Signage Welcome Regulatory Informative / interpretation | No dogs allowed signs at each entry point. Large information sign about age guidelines for play equipment and local area. |

Open Space Function:

| Recreation Sports/Games Walking/Jogging/Running Art | Allows games, walking, jogging and running to take place. |
|---|---|
| Education Sports/Games Wildlife/Plants Play formal / informal Social | Games, play (both formal and informal) and social. |
| Events Local Agricultural Shows Music Events Tournaments / leagues | N/A |

| Visual Amenity Views within the site Views out of the site Open space provides a beneficial setting | Majority of space has views to wider open landscape but restricted to the east by houses. As progress up slope of space sea views are more apparent. |
|--|--|
| BiodiversityPlanted areasNatural areas | Grass, trees and Daffodils. Concrete access path to the space is edged with grass and planting of adjacent properties. |
| Cultural/Historical Within the site View out of the site Open space provides a beneficial setting | Beneficial place for children to exercise and play complimented with sea views. |

Usage:

| User Group: | | | Χ | Comments |
|-----------------------|---|---------------------|-------|-----------------------------|
| Children | | | Х | |
| Teenager/ Young Adult | | | Х | |
| Adults | | | Х | |
| Families | | | Х | |
| Elderly | | X | | |
| When space is used: | X | Comments | | |
| Morning | Х | Not in use at time. | | Э. |
| Afternoon | X | | | |
| Evening | X | | | |
| Seasonal Use: | X | Comments | | |
| Spring | X | | | |
| Summer | X | | | |
| Autumn | | Paving may | allov | v use during colder months. |
| Winter | | | | |
| | | | | |

Site Scoring – Quality Assessment

Scoring System:

| 4- Excellent | 3. Good condition | 2. Fair condition, | 1. Poor condition, | 0. Not fit for |
|-------------------|----------------------|--------------------|--------------------|----------------------|
| condition, no | no immediate | minor maintenance | immediate | purpose/unsafe, |
| improvement | improvements. | required. See | maintenance | major action |
| necessary. Review | Review in 5yrs time. | actions. | required. See | required before use. |
| in 10yrs time. | - | | actions. | See actions |
| | | | | immediately. |

| Accessible and well connected | Score | Comment | Potential Action |
|--|-------|---|---|
| Well located, close to community | 3 | Could be more accessible to housing to the west. Otherwise ideally located for village facilities. | Create link to the west. |
| Disabled access | 3 | No dedicated spaces but parking available. Path allows access to site and roundabout. | None required. |
| Quality Paths, fit for purpose | 4 | Provides good access and pleasant contrast to grass. | None required. |
| Accessible entrances in the right places | 3 | Most southern access reached by crossing grass area and is stepped but other access points are fully accessible. West access could be provided. | Look into establishing west access path. |
| Connected to path network/ core path | 4 | Pathway off Church Road is very good. | None required. |
| Good signage | 4 | Informative and in very good condition. | None required. |
| Attractive and Appealing | Score | Comment | Potential Action |
| Attractive with positive image | 4 | Minor bare areas look to be result of recent works. | None required. |
| Quality materials used | 4 | Paths to a very good standard. | None required. |
| Quality furniture • Bins • Cycle stands • Seating | 3 | No dog bins required. Bin does look out of place amongst newer looking equipment and furniture. | Paint or replace bin. |
| Quality equipment | 4 | Looks as good as new. Good range of equipment offered. | None required. |

| Provide built facilities in clean, safe and usable condition | N/A | Not relevant. | None required. |
|---|-------|--|---------------------------------------|
| Contains attractive plants and landscape elements | 3 | Trees and Daffodils enhance space. Most trees are saplings so will improve in future. | None required. |
| Well maintained (natural features) | 3 | Some bare areas at edge of paths and bench plinths most likely due to being recent work. Overall good standard. Southern gate could be re-stained. | Re-stain southern gate. |
| Bio diverse supporting ecological networks | Score | Comment | Potential Action |
| Contribute positively to biodiversity (habitats and species) | 3 | Balance of planting in place will create a pleasant natural aspect to the space. | None required. |
| Contribute positively to landscape setting | 3 | Good balance between natural and recreational aspects offered. | None required. |
| Connect with wider green networks | 3 | Good access path from car park and is in close proximity to other spaces. | None required. |
| | | | |
| Promote activity, health and well being | Score | Comment | Potential Action |
| Provide diverse play, sport and recreational facilities | 4 | Wide range of play equipment offered plus picnic tables. | None required. |
| Provide places for social interaction | 3 | When in use but does lack some relationship with nearby housing. | Restricted by context. None required. |
| Contains high quality appropriate and carefully sited facilities to meet user needs | N/A | Not relevant. | None required. |
| Community benefits | Score | Comment | Potential Action |
| Safe and welcoming | 4 | Minor bird noise, little else. | |
| Appropriate lighting levels | N/A | Would create unnecessary light pollution in close proximity to housing. | None required. |
| Provide good routes to wider community facilities | 4 | Provides good alternative path through village to and from bus stops on Back Road. | None required. |

| Sense of local identity and place | | Reinforced by views and information sign advising of surrounding facilities. | |
|--|---|--|----------------|
| Opportunities for community involvement in management | 4 | Involves the Hope Play Park Group. | None required. |

Additional Comments:

Well maintained space almost as if new with very good range of play equipment offered. Southern access becoming neglected due to more attractive alternative pathway from Church Road so would seem contradictory to pave this too. Main issue involves looking into creating a pathway to link space to new housing to the west.

Site Description

| Open Space: Hope Community School | | Surve | yed by: Charlotte Slater |
|-----------------------------------|---------------------|-------|--------------------------|
| Ownership: Public | Managed by: Council | | Area: St Margaret's Hope |

Type of open space:

| 6.1 Public Parks and Gardens | | 6.6 Green Corridors | |
|---|---|--|--|
| 6.2 Private Gardens or Grounds | X | 6.7 Natural/Semi-Natural Greenspace | |
| 6.3 Amenity Greenspace | | 6.8 Other Functional Greenspace | |
| 6.4 Playspace for Children and Teenagers | X | 6.9 Civic Space | |
| 6.5 Sports Areas | X | 6.10 Other Open Space | |

Description:

| Description: | |
|---|---|
| Play area and sports pitch aro primary school. | bund the |
| Boundary Features Wall Fence Planting Landscape feature | Concrete pebble dashed wall, wooden picket fence, wire fence and shrubs. |
| Surfacing • Hard • Soft | Grass, tarmac and safety matting. |
| Landscaping/natural features • Planting / vegetation / habitat • Geology • Water body | Some shrub and tree planting and also herbaceous planting. |

| Other built features Club House Maintenance shed Play Equipment | Play equipment. |
|--|--|
| Facilities Sports grounds Toilets/ Changing room Slipway Furniture Bins / Dog waste disposal | Toilets/ changing room in the school, football pitch/ netball court, some bins and seating. |
| Access/entrances Open Access Gates (type) Stiles | Various gates. |
| Paths Gravel Sealed Informal / desire lines | tarmac |
| Car Parking Within the open spaces In close proximity None | School parking on site. |
| Signage Welcome Regulatory Informative / interpretation | Signs for the school. |

| Recreation Sports/Games Walking/Jogging/Running Art | Sports/ games. |
|---|---|
| Education Sports/Games Wildlife/Plants Play formal / informal Social | Sports (netball and football), games, Formal and informal play, social. |
| Events Local Agricultural Shows Music Events Tournaments / leagues | Sports tournaments? |

| Visual Amenity Views within the site Views out of the site Open space provides a beneficial setting | Play area gives a lot of visual amenity to the site with planting and colourful play equipment. |
|--|---|
| BiodiversityPlanted areasNatural areas | Various areas of planting around the school. |
| Cultural/Historical Within the site View out of the site Open space provides a beneficial setting | ? |

| User Group: | | | Χ | Comments |
|-----------------------|---|--------------|---------|--|
| Children | | | Х | |
| Teenager/ Young Adult | | | | |
| Adults | | | | |
| Families | | | Х | |
| Elderly | | | | |
| When space is used: | Χ | Comments | | |
| Morning | X | | | |
| Afternoon | X | | | |
| Evening | + | | | |
| Seasonal Use: | X | Comments | | |
| Spring | Х | Used all yea | ır roun | d by school children during break times. |
| Summer | X | - | | |
| Autumn | X | - | | |
| Winter | X | - | | |

Site Scoring – Quality Assessment

Scoring System:

| 4- Excellent | 3. Good condition | 2. Fair condition, | 1. Poor condition, | 0. Not fit for |
|-------------------|----------------------|--------------------|--------------------|----------------------|
| condition, no | no immediate | minor maintenance | immediate | purpose/unsafe, |
| improvement | improvements. | required. See | maintenance | major action |
| necessary. Review | Review in 5yrs time. | actions. | required. See | required before use. |
| in 10yrs time. | | | actions. | See actions |
| | | | | immediately. |

| Accessible and well connected | Score | Comment | Potential Action |
|---|-------|--|---|
| Well located, close to community | 3 | Located within 300m buffer zone. | None required. |
| Disabled access | 2 | Wheel chair access to majority of site, apart from football pitch due to steps. | Easier access to the football pitch could be a consideration. |
| Quality Paths, fit for purpose | 3 | Paths generally good. | None required |
| Accessible entrances in the right places | 3 | Obvious, clean and well maintained. | None required |
| Connected to path network/ core path | 3 | Paths provided to and within the site, some crossing of roads but not a safety issue. | None required |
| Good signage | 2 | Limited information available. | More signage could be beneficial. |
| | | | |
| Attractive and Appealing | Score | Comment | Potential Action |
| Attractive with positive image | 3 | Limited noise but located away from roads. Very little evidence of vandalism or litter. | None required |
| Quality materials used | 3 | Good quality materials used maintained to a good standard. | None required |
| Quality furniture Bins Cycle stands Seating | 3 | Litter bins and seating in average condition, cycle stands in good condition. | None required |
| Quality equipment | 3 | equipment and surface in good condition. | None required |
| Provide built facilities in clean, safe and usable condition | 3 | On site toilets and changing rooms located within school, not well signed. | None required |
| Contains attractive plants and landscape elements | 4 | Numerous appropriate plantings to a high standard, full grass cover throughout, dense sward and good colour. | None required |

| Well maintained (natural features) | 3 | Planting maintained to a | None required |
|--|-------|--|---------------------------------|
| | _ | good standard, grass | |
| | | cleanly cut, very few | |
| | | weeds. | |
| | | | |
| Bio diverse supporting | Score | Comment | Potential Action |
| ecological networks | | | |
| Contribute positively to biodiversity | 2 | Vegetation managed | More wildlife habitat |
| (habitats and species) | | mainly for informal | management could be |
| | | amenity, with some wildlife habitat | beneficial. |
| | | management? | |
| Contribute positively to landscape | 4 | Very good balance | None required. |
| setting | - | between natural, amenity | None required. |
| County | | and recreational | |
| | | elements. | |
| Connect with wider green networks | 3 | Integrated well into wider | None required |
| | | green network. | |
| | | | |
| Promote activity, health and | Score | Comment | Potential Action |
| well being | | | |
| Provide diverse play, sport and | 4 | Very good balance of | None required |
| recreational facilities | | activities for various user | |
| | | groups. | |
| Provide places for social interaction | 3 | Good opportunity for | None required |
| Containa high guality appropriate | 3 | social interaction. Good facilities sited | Nego required |
| Contains high quality appropriate and carefully sited facilities to meet | 3 | appropriately for most | None required |
| user needs | | users. | |
| | | users. | |
| Community benefits | Score | Comment | Potential Action |
| | | | |
| Safe and welcoming | 3 | Some areas of poor | None required |
| | | visibility but no | |
| Appropriate lighting levels | 2 | entrapment points. Reasonable lighting | Don't think there is a need for |
| | 2 | scheme around the car | more lighting. |
| | | parking area. | more lighting. |
| Provide good routes to wider | 3 | Good connection to | None required |
| community facilities | - | paths. | |
| Sense of local identity and place | 3 | Good sense of local | None required |
| | - | identity and place on-site | |
| | | and through views to | |
| | | surrounding area. | |
| Opportunities for community | 0 | No community | Community involvement could |
| involvement in management | | involvement? | bring down maintenance costs. |
| | 1 | | |

Additional Comments:

Use of unique play structures give space a local identity and sense of place and school grounds is a welcoming environment.

Site Description

| Open Space: Marengo Community Garden | | Surveyed by: Alan Muir | |
|--------------------------------------|---|------------------------|--------------------------|
| | Managed by: Voluntee committee of B&SRC0 | | Area: St Margaret's Hope |

Type of open space:

| 6.1 Public Parks and Gardens | Х | 6.6 Green Corridors | |
|---|---|--|--|
| 6.2 Private Gardens or Grounds | | 6.7 Natural/Semi-Natural Greenspace | |
| 6.3 Amenity Greenspace | | 6.8 Other Functional Greenspace | |
| 6.4 Playspace for Children and Teenagers | | 6.9 Civic Space | |
| 6.5 Sports Areas | | 6.10 Other Open Space | |

Description:

Enclosed space with various plants and pathways. Trees and plants provide ideal surroundings for small birds to congregate.



| Boundary Features Wall Fence Planting Landscape feature | Stone walls with low walls at southern and western boundary. West boundary also has timber fencing with south composed of hedgerows which conceal the space. |
|--|---|
| Surfacing Hard Soft | Grass, paving stones and gravel. |

| Landscaping/natural features • Planting / vegetation / habitat • Geology • Water body Other built features • Club House • Maintenance shed • Play Equipment | Various plants and colours including shrubs and palm tree. Small birds flying around the space. Also bees, butterflies and insects present. Timber shed and storage in the west corner. |
|---|--|
| Facilities Sports grounds Toilets/ Changing room Slipway Furniture Bins / Dog waste disposal | Bin, two bench seating areas and a donation box. |
| Access/entrances Open Access Gates (type) Stiles | Marengo Road access is a low timber latched gate. Northern access is a high timber gate with a small hook latch. |
| Paths Gravel Sealed Informal / desire lines | Paving leads to bench with informal gravel and paving access to other areas. |
| Car Parking Within the open spaces In close proximity None | On street. |
| Signage Welcome Regulatory Informative / interpretation | Place name on gate entry with donation box close by. Road signpost at nearby junction too. Commemorative tags on seating. |

| Recreation Sports/Games Walking/Jogging/Running Art | Walking, gardening, photography, art classes and picnicking. |
|---|--|
| Education Sports/Games Wildlife/Plants Play formal / informal Social | Wildlife, gardening, art and social. |

| Events Local Agricultural Shows Music Events Tournaments / leagues | N/A |
|--|---|
| Visual Amenity Views within the site Views out of the site Open space provides a beneficial setting | South views restricted by immediate context. North views to sea and landscape beyond. |
| BiodiversityPlanted areasNatural areas | Wide variety of in-situ, potted, trees and climbing plants. |
| Cultural/Historical Within the site View out of the site Open space provides a beneficial setting | Can see ferry crossings within what is a pleasant secluded space. |

| Jser Group: | | Х | Comments | |
|-----------------------|---|----------|--|--|
| Children | | Х | | |
| Teenager/ Young Adult | | Х | | |
| Adults | | Х | Couple passed through during visit. Space also used by volunteer gardeners to maintain it. | |
| Families | | | Х | |
| Elderly | | | Х | |
| When space is used: | X | Comments | | |
| Morning | X | | | |
| Afternoon | X | | | |
| Evening | X | | | |
| Seasonal Use: | X | Comments | | |
| Spring | Х | | | |
| Summer | Х | | | |
| Autumn | Х | | | |
| Winter | Х | | | |

Site Scoring – Quality Assessment

Scoring System:

| 4- Excellent | 3. Good condition | 2. Fair condition, | 1. Poor condition, | 0. Not fit for |
|-------------------|----------------------|--------------------|--------------------|----------------------|
| condition, no | no immediate | minor maintenance | immediate | purpose/unsafe, |
| improvement | improvements. | required. See | maintenance | major action |
| necessary. Review | Review in 5yrs time. | actions. | required. See | required before use. |
| in 10yrs time. | - | | actions. | See actions |
| | | | | immediately. |

| Accessible and well connected | Score | Comment | Potential Action |
|---|-------|--|------------------|
| Well located, close to community | 4 | Provides subtle link to housing and core path. | None required. |
| Disabled access | 3 | Can access to view space. | None required. |
| Quality Paths, fit for purpose | 4 | Variety of paths kept in good condition. | None required. |
| Accessible entrances in the right places | 3 | Entry off Marengo Road is accessible. Northern entry accessed by steps or core path so not ideal. | None required. |
| Connected to path network/ core path | 4 | Proximity to core path with clear paths to and from site. | None required. |
| Good signage | 3 | Limited with no further signage necessary. | None required. |
| | Coore | Commont | Potential Action |
| Attractive and Appealing | Score | Comment | |
| Attractive with positive image | 4 | Pleasant space with only noise from small birds chirping. | None required. |
| Quality materials used | 3 | Fulfil function, well maintained. | None required. |
| Quality furniture Bins Cycle stands Seating | 3 | Bin at street entry. Some fading of benches but only minor. | None required. |
| Quality equipment | N/A | Not relevant. | None required. |
| Provide built facilities in clean, safe and usable condition | N/A | Not relevant. | None required. |
| Contains attractive plants and landscape elements | 4 | Wide variety of colours and planting. | None required. |
| Well maintained (natural features) | 4 | Very good maintenance. | None required. |
| | | | |

| Bio diverse supporting ecological networks | Score | Comment | Potential Action |
|---|----------|---|----------------------------------|
| Contribute positively to biodiversity (habitats and species) | 4 | Bird houses and plants create ideal environment. | None required. |
| Contribute positively to landscape setting | 3 | As a place to sit is ideal. | None required. |
| Connect with wider green networks | 3 | Connected to core path. | None required. |
| Promote activity, health and well being | Score | Comment | Potential Action |
| Provide diverse play, sport and recreational facilities | N/A | Not relevant. | None required. |
| Provide places for social interaction | 2 | Secluded nature of space. | Not relevant to try and improve. |
| Contains high quality appropriate and carefully sited facilities to meet user needs | N/A | Not relevant. | None required. |
| Community benefits | Score | Comment | Potential Action |
| - | | | None required. |
| Safe and welcoming | 2 | Some entrapment and visibility issues caused by planting. Scale and nature of site makes addressing this unfeasible. | None required. |
| Appropriate lighting levels | 2 N/A | visibility issues caused by planting. Scale and nature of site makes addressing this | None required. |
| | | visibility issues caused by planting. Scale and nature of site makes addressing this unfeasible. Street lighting nearby. | |
| Appropriate lighting levels Provide good routes to wider | N/A | visibility issues caused by planting. Scale and nature of site makes addressing this unfeasible. Street lighting nearby. Not relevant. Used as through route and is in close proximity to bus stops and core | None required. |

Additional Comments:

Vibrant space in terms of plants and wildlife with complimentary views of the sea. Not any realistic or necessary actions to be taken as would impact upon secluded nature of the space.

Site Description

| Open Space: Thorfinn Place | | | yed by: Alan Muir |
|----------------------------|---------------------|--|--------------------------|
| Ownership: Council | Managed by: Council | | Area: St Margaret's Hope |

Type of open space:

| 6.1 Public Parks and Gardens | | 6.6 Green Corridors | |
|---|---|--|--|
| 6.2 Private Gardens or Grounds | | 6.7 Natural/Semi-Natural Greenspace | |
| 6.3 Amenity Greenspace | Х | 6.8 Other Functional Greenspace | |
| 6.4 Playspace for Children and Teenagers | | 6.9 Civic Space | |
| 6.5 Sports Areas | | 6.10 Other Open Space | |

Description:

| Description: | |
|--|--|
| Grass area surrounded by ho | using. |
| Boundary Features Wall Fence Planting Landscape feature | Low walls and timber fencing of adjacent houses. Timber posts with wire mesh and timber gate entry for adjacent play park along west boundary. |
| Surfacing • Hard • Soft | Grass with tarmac path. |
| Landscaping/natural features • Planting / vegetation / habitat • Geology • Water body | Grass with some daisies along edge with path. |

| Other built features Club House Maintenance shed Play Equipment | N/A |
|--|---------------------|
| Facilities Sports grounds Toilets/ Changing room Slipway Furniture Bins / Dog waste disposal | N/A |
| Access/entrances Open Access Gates (type) Stiles | Open access. |
| Paths Gravel Sealed Informal / desire lines | Tarmac. |
| Car Parking Within the open spaces In close proximity None | In nearby car park. |
| Signage Welcome Regulatory Informative / interpretation | N/A |

| Recreation Sports/Games Walking/Jogging/Running Art | Walking. |
|---|---|
| Education Sports/Games Wildlife/Plants Play formal / informal Social | Level surface ideal for some form of play despite proximity to large play area. |
| Events Local Agricultural Shows Music Events Tournaments / leagues | N/A |

| Visual Amenity Views within the site Views out of the site Open space provides a beneficial setting | Extent of hilly landscape in the distance can be seen. |
|--|--|
| BiodiversityPlanted areasNatural areas | Mainly grass. |
| Cultural/Historical Within the site View out of the site Open space provides a beneficial setting | N/A |

| Not in use at time. May only be used o walk through. |
|---|
| |
| |
| |
| |
| |
| |
| |
| |
| |
| |
| |
| |
| |
| |
| |

Site Scoring – Quality Assessment

Scoring System:

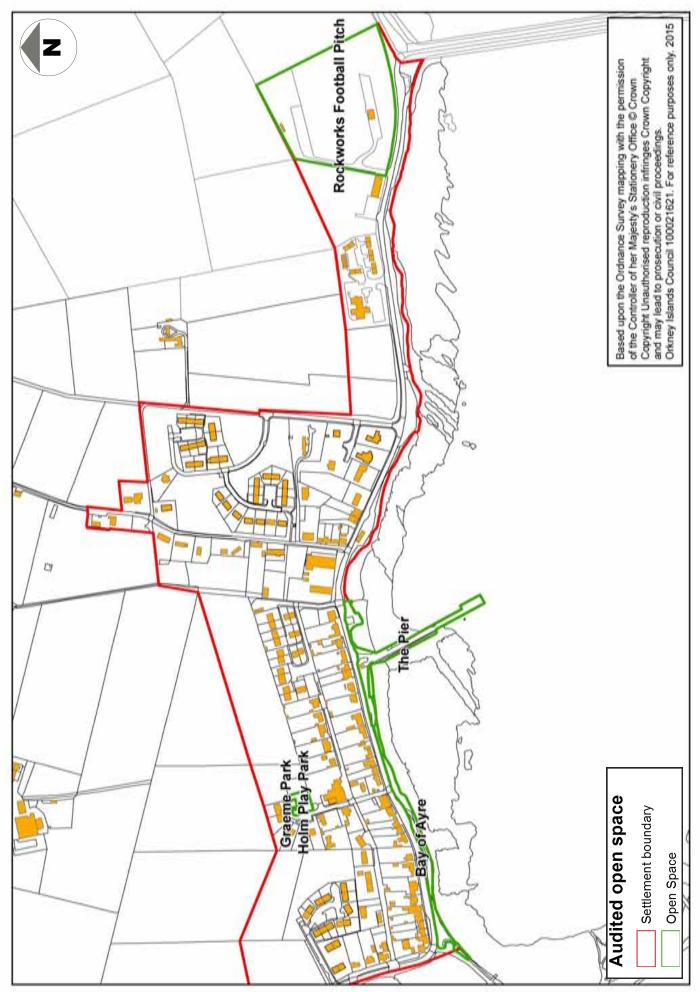
| 4- Excellent | 3. Good condition | 2. Fair condition, | 1. Poor condition, | 0. Not fit for |
|-------------------|----------------------|--------------------|--------------------|----------------------|
| condition, no | no immediate | minor maintenance | immediate | purpose/unsafe, |
| improvement | improvements. | required. See | maintenance | major action |
| necessary. Review | Review in 5yrs time. | actions. | required. See | required before use. |
| in 10yrs time. | - | | actions. | See actions |
| - | | | | immediately. |

| Accessible and well connected | Score | Comment | Potential Action |
|---|-------|--|--|
| Well located, close to community | 3 | Bus stop within walking distance. | None required. |
| Disabled access | 3 | Path provides suitable access with general parking spaces provided by nearby car park. | None required. |
| Quality Paths, fit for purpose | 3 | Some weeds and overgrowths along edging. Otherwise suitable surface. | Tidy edges. |
| Accessible entrances in the right places | N/A | Mainly open access except from adjacent play area which is not paved but allows secondary route. | None required. |
| Connected to path network/ core path | 3 | Connection with play area could be improved. | Due to existing pathway to play area and possible lack of usage of this space, may make addressing this unfeasible. |
| Good signage | N/A | Not relevant. | None required. |
| Attractive and Appealing | Score | Comment | Potential Action |
| Attractive with positive image | 3 | Litter evident but only minor. | None required. |
| Quality materials used | 3 | Fulfils function as pathway surface and is in keeping with pavement treatment. | None required. |
| Quality furniture Bins Cycle stands Seating | N/A | Not relevant. | None required. |
| Quality equipment | N/A | Not relevant. | None required. |
| Provide built facilities in clean, safe and usable condition | N/A | Not relevant. | None required. |
| Contains attractive plants and landscape elements | 2 | Mainly grass with surrounding gardens contributing. | Additional planting to add colour. |

| Well maintained (natural features) | 2 | Grass discoloured in places and weeds at edges. | Maintain grass and weeds. |
|---|-------|---|---|
| Bio diverse supporting ecological networks | Score | Comment | Potential Action |
| Contribute positively to biodiversity (habitats and species) | 2 | Greenspace amongst housing context which could offer more. | Utilise better through improved planting or functions. |
| Contribute positively to landscape setting | 1 | Nature of amenity space. | See previous. |
| Connect with wider green networks | 2 | Connected in parts but focused northwards. | Could create access to Margaret's Road to improve connections. |
| Promoto activity boolth and | Score | Comment | Potential Action |
| Promote activity, health and well being | Score | Comment | Potential Action |
| Provide diverse play, sport and recreational facilities | 1 | As a level greenspace provides opportunity for sporting activities but looks unused. | Due to proximity of housing addition of a football goal may be unrealistic unless a five a side goal to compliment size of space. |
| Provide places for social interaction | 2 | With surrounding housing should be ideal conditions but space lacks usage. | See previous to promote activity within the space. |
| Contains high quality appropriate and carefully sited facilities to meet user needs | N/A | Not relevant. | None required. |
| Community benefits | Score | Comment | Potential Action |
| Safe and welcoming | 4 | Nature of space surrounded by houses. | None required. |
| Appropriate lighting levels | 4 | Street lights within space. | None required. |
| Provide good routes to wider community facilities | 3 | Limited by context but route via play area provides wider access. | None required. |
| Sense of local identity and place | 3 | Can see wider landscape but sea views are obscured. | None required. |
| Opportunities for community involvement in management | 0 | Would enable space to be used in keeping with needs of adjacent houses. | Enquire with households to check feasibility and potential improvements. |

Additional Comments:

Due to the proximity to the nearby play area, this makes any potential improvements less pressing. Main actions would involve enhancing the space through additional planting to compliment housing or encourage use for games/sport as it provides a relatively level surface, an aspect the play area lacks. St Mary's



| St Mary's | | | | | | | | | | | |
|-----------|----------------|------------|-------------------|--------------------|-----|-----------|----------------------------|-------|----|---------|------------|
| Reference | Name of Site | Management | PAN65 Typology | Sub Category | Scc | ore crite | Score criteria breakdown % | kdown | % | Overall | Overall |
| | | | | | AWC | AA | BD | ΡA | B | score | score % |
| SM01 | Bay of Ayre | Currently | 6.7 Natural/Semi- | 6.73 Open Space | 75 | 50 | 75 | 50 | 69 | 38/60 | 63 |
| | | unmanaged | Natural | | | | | | | | |
| | | | Greenspace | | | | | | | | |
| SM02 | Graeme Park | Council | 6.3 Amenity | 6.31 Residential | 75 | 50 | 25 | 25 | 40 | 24/56 | 43 |
| | | | Greenspace | | | | | | | | |
| SM03 | Holm Play Park | Council | 6.4 Playspace for | - | 75 | 63 | 67 | 75 | 56 | 50/76 | 99 |
| | | | Children and | | | | | | | | |
| | | | Teenagers | | | | | | | | |
| SM04 | The Pier | Council | 6.8 Other | 6.84 Other | 83 | 75 | 88 | 75 | 55 | 52/72 | 72 |
| | | | Functional | functional | | | | | | | |
| | | | Greenspace | greenspace | | | | | | | |
| SM05 | Rockworks | Private | 6.5 Sports Areas | 6.51 Playing Field | 50 | 75 | 75 | 75 | 70 | 59/88 | 67 |
| | Football Pitch | | | | | | | | | | |
| | | | | | | | | | | | |

Score criteria key: AWC - Accessible and well connected; AA- Attractive and appealing; BD- Bio diverse supporting ecological networks; PA- Promote activity, health and wellbeing; and CB- Community benefits.

Site Description

| Open Space: Bay of Ayre | | Surve | yed by: Charlotte Slater |
|-------------------------|---------------------------------|-------|--------------------------|
| Ownership: Public | Managed by: Currently unmanaged | y | Area: St Mary's |

Type of open space:

| 6.1 Public Parks and Gardens | 6.6 Green Corridors | |
|---|--|---|
| 6.2 Private Gardens or Grounds | 6.7 Natural/Semi-Natural Greenspace | Х |
| 6.3 Amenity Greenspace | 6.8 Other Functional Greenspace | |
| 6.4 Playspace for Children and Teenagers | 6.9 Civic Space | |
| 6.5 Sports Areas | 6.10 Other Open Space | |

Description:

| Description: | |
|--|---------------|
| Rocky beach along front of S | Marys Village |
| Boundary Features | Wall, sea |
| WallFence | |
| Planting | |
| Landscape feature | |
| Surfacing | Rocky shore |
| Hard | |
| Soft | |
| Landscaping/natural | The Sea |
| features | |
| Planting / vegetation / habitat | |
| GeologyWater body | |
| - Water body | <u> </u> |

| Other built features Club House Maintenance shed Play Equipment | n/a |
|--|-------------------------|
| Facilities Sports grounds Toilets/ Changing room Slipway Furniture Bins / Dog waste disposal | Dog waste bin, seating. |
| Access/entrances Open Access Gates (type) Stiles | Open access |
| Paths Gravel Sealed Informal / desire lines | Informal |
| Car Parking Within the open spaces In close proximity None | At western end of site. |
| Signage Welcome Regulatory Informative / interpretation | n/a |

| Recreation Sports/Games Walking/Jogging/Running Art | walking |
|---|------------------------|
| Education Sports/Games Wildlife/Plants Play formal / informal Social | Wildlife, social, play |
| Events Local Agricultural Shows Music Events Tournaments / leagues | n/a |

| Visual Amenity Views within the site Views out of the site Open space provides a beneficial setting | Fantastic views out across the bay |
|--|------------------------------------|
| BiodiversityPlanted areasNatural areas | Rocky shore |
| Cultural/Historical Within the site View out of the site Open space provides a beneficial setting | n/a |

| Comments Used by all user groups. |
|--------------------------------------|
| Used by all user groups. |
| |
| |
| |
| |
| |
| |
| of year |
| |
| |
| |
| |
| l |
| |
| |
| |
| |

Site Scoring – Quality Assessment

Scoring System:

| 4- Excellent | 3. Good condition | 2. Fair condition, | 1. Poor condition, | 0. Not fit for |
|-------------------|----------------------|--------------------|--------------------|----------------------|
| condition, no | no immediate | minor maintenance | immediate | purpose/unsafe, |
| improvement | improvements. | required. See | maintenance | major action |
| necessary. Review | Review in 5yrs time. | actions. | required. See | required before use. |
| in 10yrs time. | | | actions. | See actions |
| | | | | immediately. |

| Accessible and well connected | Score | Comment | Potential Action | | |
|--|-------|---|--------------------------|--|--|
| Well located, close to community | 4 | Runs along front of the village. | None required. | | |
| Disabled access | n/a | Not achievable | None required | | |
| Quality Paths, fit for purpose | n/a | No paths expected on site of this type. | None required | | |
| Accessible entrances in the right places | n/a | Open access. | None required | | |
| Connected to path network/ core path | 2 | Paths alongside the site. | None required | | |
| Good signage | n/a | No information required. | None required | | |
| Attractive and Annacling | Score | Comment | Potential Action | | |
| Attractive and Appealing | | | | | |
| Attractive with positive image | 2 | Some noise intrusion (next to a main road) some litter on beach | Clean up the beach | | |
| Quality materials used | 2 | Suitable materials used. | None required | | |
| Quality furniture • Bins • Cycle stands • Seating | 2 | Dog waste bin and seating in adequate condition. | None required | | |
| Quality equipment | n/a | None required | None required | | |
| Provide built facilities in clean, safe and usable condition | n/a | Not relevant | None required | | |
| Contains attractive plants and landscape elements | 1 | Planting quite poor quality, contributing very little to the space. | Encourage native plants. | | |
| | | | | | |

| Bio diverse supporting ecological networks | Score | Comment | Potential Action |
|---|-------|--|---|
| Contribute positively to biodiversity (habitats and species) | 2 | Natural/semi- natural space in adequate condition. | Clean up beach. |
| Contribute positively to landscape setting | 3 | Good balance between elements. | None required |
| Connect with wider green networks | 4 | Integrated into the wider green network well. | None required |
| Promote activity, health and well being | Score | Comment | Potential Action |
| Provide diverse play, sport and recreational facilities | n/a | Not relevant. | None required |
| Provide places for social interaction | 2 | Some social interaction | None required |
| Contains high quality appropriate and carefully sited facilities to meet user needs | n/a | Not relevant. | None required |
| Community benefits | Score | Comment | Potential Action |
| Safe and welcoming | 4 | No areas of poor visibility or entrapment points. | None required |
| Appropriate lighting levels | n/a | None required | None required |
| Provide good routes to wider community facilities | 3 | Good connection to designated routes. | None required |
| Sense of local identity and place | 4 | Clear sense of local identity and place. | None required |
| Opportunities for community involvement in management | 0 | No community involvement | Community involvement could reduce maintenance costs. |

Additional Comments:

Great views across the bay, minor problem with litter.

Site Description

| Open Space: Graeme Park | | | yed by: Charlotte Slater |
|-------------------------|---------------------|--|--------------------------|
| Ownership: Public | Managed by: Council | | Area: St Mary's |

Type of open space:

| 6.1 Public Parks and Gardens | | 6.6 Green Corridors | |
|---|---|--|--|
| 6.2 Private Gardens or Grounds | | 6.7 Natural/Semi-Natural Greenspace | |
| 6.3 Amenity Greenspace | Х | 6.8 Other Functional Greenspace | |
| 6.4 Playspace for Children and Teenagers | | 6.9 Civic Space | |
| 6.5 Sports Areas | | 6.10 Other Open Space | |

Description:

| Area of grass in housing area | | |
|--|------------|--|
| Boundary Features Wall Fence Planting Landscape feature | n/a | |
| Surfacing • Hard • Soft | Grass | |
| Landscaping/natural features • Planting / vegetation / habitat • Geology • Water body | Only grass | |

| Other built features Club House Maintenance shed Play Equipment | n/a |
|--|-------------------------|
| Facilities Sports grounds Toilets/ Changing room Slipway Furniture Bins / Dog waste disposal | n/a |
| Access/entrances Open Access Gates (type) Stiles | Open access |
| Paths Gravel Sealed Informal / desire lines | n/a |
| Car Parking Within the open spaces In close proximity None | At the community centre |
| Signage Welcome Regulatory Informative / interpretation | n/a |

| Recreation Sports/Games Walking/Jogging/Running Art | n/a |
|---|-----|
| Education Sports/Games Wildlife/Plants Play formal / informal Social | n/a |
| Events Local Agricultural Shows Music Events Tournaments / leagues | n/a |

| Visual Amenity Views within the site Views out of the site Open space provides a beneficial setting | No great visual amenity |
|--|-------------------------|
| BiodiversityPlanted areasNatural areas | Only grass |
| Cultural/Historical Within the site View out of the site Open space provides a beneficial setting | n/a |

| User Group: | | | X | Comments |
|-----------------------|---|-------------|--------|-------------------|
| Children | | | | Doesn't look used |
| Teenager/ Young Adult | | | | • |
| Adults | | | | • |
| Families | | | | |
| Elderly | | | | |
| When space is used: | Χ | Comments | | |
| Morning | | Doesn't loo | k used | |
| Afternoon | | - | | |
| Evening | | - | | |
| Seasonal Use: | X | Comments | | |
| Spring | | Doesn't loo | k used | |
| Summer | | - | | |
| Autumn | | _ | | |
| Winter | | _ | | |
| | | | | |

Site Scoring – Quality Assessment

Scoring System:

| 4- Excellent | 3. Good condition | 2. Fair condition, | 1. Poor condition, | 0. Not fit for |
|-------------------|----------------------|--------------------|--------------------|----------------------|
| condition, no | no immediate | minor maintenance | immediate | purpose/unsafe, |
| improvement | improvements. | required. See | maintenance | major action |
| necessary. Review | Review in 5yrs time. | actions. | required. See | required before use. |
| in 10yrs time. | | | actions. | See actions |
| | | | | immediately. |

| Accessible and well connected | Score | Comment | Potential Action | |
|---|-------|---|--|--|
| Well located, close to community | 4 | In the centre of housing. | None required. | |
| Disabled access | n/a | Not achievable | None required. | |
| Quality Paths, fit for purpose | n/a | Not expected on site this size. | None required. | |
| Accessible entrances in the right places | n/a | Open access. | None required. | |
| Connected to path network/ core path | 2 | Some paths to site. | None required. | |
| Good signage | n/a | No information needed. | None required. | |
| | | | | |
| Attractive and Appealing | Score | Comment | Potential Action | |
| Attractive with positive image | 3 | Limited noise but located away from roads. Very little evidence of litter/vandalism. | None required. | |
| Quality materials used | n/a | Not relevant. | None required. | |
| Quality furniture Bins Cycle stands Seating | n/a | None required. | None required. | |
| Quality equipment | n/a | None required. | None required. | |
| Provide built facilities in clean, safe and usable condition | n/a | Not relevant | None required. | |
| Contains attractive plants and landscape elements | 0 | Only grass | More variety in planting could create more interest | |
| Well maintained (natural features) | 3 | Grass cleanly cut. | None required. | |
| Bio diverse supporting ecological networks | Score | Comment | Potential Action | |

| Contribute positively to biodiversity (habitats and species) | 0 | Opportunity to support biodiversity not taken. | Include plants in site. |
|---|-------|--|--|
| Contribute positively to landscape setting | 1 | Imbalance between elements. | Introducing planting to space could create a better balance. |
| Connect with wider green networks | 2 | Connected in parts but could be improved. | Planting could integrate space better. |
| | | | |
| Promote activity, health and well being | Score | Comment | Potential Action |
| Provide diverse play, sport and recreational facilities | n/a | Not relevant. | None required. |
| Provide places for social interaction | 1 | Lack of anything in space to encourage social interaction. | Planting/ public art could spur more social interaction. |
| Contains high quality appropriate and carefully sited facilities to meet user needs | n/a | Not relevant | None required. |
| | | | |
| Community benefits | Score | Comment | Potential Action |
| Safe and welcoming | 4 | No areas of poor visibility or entrapment points. | None required. |
| Appropriate lighting levels | 2 | Lighting along main routes. | None required. |
| Provide good routes to wider community facilities | 2 | Not connected to designated routes but quiet roads. | None required. |
| Sense of local identity and place | 0 | No sense of local identity or place | Planting/ public art could give a sense of place and identity. |
| Opportunities for community involvement in management | 0 | No community involvement. | Community involvement could reduce maintenance costs. |

Additional Comments:

Non-descript green space in housing area, some planting could give some identity to the space.

Site Description

| Open Space: Holm Play Park | | | Surveyed by: Charlotte Slater | |
|---------------------------------------|--|--|-------------------------------|--|
| Ownership: Public Managed by: Council | | | Area: St Mary's | |

Type of open space:

| 6.1 Public Parks and Gardens | | 6.6 Green Corridors | |
|---|---|--|--|
| 6.2 Private Gardens or Grounds | | 6.7 Natural/Semi-Natural Greenspace | |
| 6.3 Amenity Greenspace | | 6.8 Other Functional Greenspace | |
| 6.4 Playspace for Children and Teenagers | X | 6.9 Civic Space | |
| 6.5 Sports Areas | | 6.10 Other Open Space | |

Description

| Description: | |
|---|---------------------------|
| Small play park at the back of community centre. | |
| Boundary Features Wall Fence Planting Landscape feature | Wooden fence |
| Surfacing • Hard • Soft | grass, safety matting |
| Landscaping/natural features • Planting / vegetation / habitat • Geology • Water body | Four varieties of hedges. |

| Other built features Club House Maintenance shed Play Equipment | Play equipment |
|--|---------------------------------|
| Facilities Sports grounds Toilets/ Changing room Slipway Furniture Bins / Dog waste disposal | Picnic benches. |
| Access/entrances Open Access Gates (type) Stiles | Wooden and metal gates/ stiles. |
| Paths Gravel Sealed Informal / desire lines | n/a |
| Car Parking Within the open spaces In close proximity None | Parking at the community centre |
| Signage Welcome Regulatory Informative / interpretation | Regulatory, certificate |

| Recreation Sports/Games Walking/Jogging/Running Art | games |
|---|---------------------|
| Education Sports/Games Wildlife/Plants Play formal / informal Social | Games, play, social |
| Events Local Agricultural Shows Music Events Tournaments / leagues | n/a |

| Visual Amenity Views within the site Views out of the site Open space provides a beneficial setting | No great visual amenity. |
|--|--------------------------|
| BiodiversityPlanted areasNatural areas | Hedging |
| Cultural/Historical Within the site View out of the site Open space provides a beneficial setting | n/a |

| Usage: | | | | |
|-----------------------|---|-------------|---------|-----------------|
| User Group: | | | X | Comments |
| Children | | | X | For 5-14yr olds |
| Teenager/ Young Adult | | | Х | |
| Adults | | | | 1 |
| Families | | | Х | - |
| Elderly | | | | - |
| When space is used: | X | Comments | | |
| Morning | Х | Depending | on the | time of year |
| Afternoon | X | - | | |
| Evening | X | | | |
| Seasonal Use: | X | Comments | | |
| Spring | Х | Used all ye | ar roun | d. |
| Summer | X | - | | |
| Autumn | X | - | | |
| Winter | X | - | | |
| | | | | |

Site Scoring – Quality Assessment

Scoring System:

| 4- Excellent | 3. Good condition | 2. Fair condition, | 1. Poor condition, | 0. Not fit for |
|-------------------|----------------------|--------------------|--------------------|----------------------|
| condition, no | no immediate | minor maintenance | immediate | purpose/unsafe, |
| improvement | improvements. | required. See | maintenance | major action |
| necessary. Review | Review in 5yrs time. | actions. | required. See | required before use. |
| in 10yrs time. | | | actions. | See actions |
| - | | | | immediately. |

| Accessible and well connected | Score | Comment | Potential Action |
|---|-------|--|--------------------------|
| Well located, close to community | 4 | In centre of housing. | None required. |
| Disabled access | 2 | Some disabled access. | None required. |
| Quality Paths, fit for purpose | n/a | No paths | None required. |
| Accessible entrances in the right places | 3 | Good location and condition. | None required. |
| Connected to path network/ core path | n/a | Not relevant | None required. |
| Good signage | 3 | Some information available. | None required. |
| Attractive and Appealing | Score | Comment | Potential Action |
| Attractive with positive image | 3 | Limited noise but located away from roads, very little evidence of litter/ vandalism. | None required. |
| Quality materials used | 3 | Good quality materials used. | None required. |
| Quality furniture Bins Cycle stands Seating | 2 | Seating in adequate condition. | None required. |
| Quality equipment | 3 | Equipment and surface in good condition. | None required. |
| Provide built facilities in clean, safe and usable condition | n/a | Not relevant. | None required. |
| Contains attractive plants and landscape elements | 2 | Some variety of planting | None required currently. |
| | 2 | Grass cut well, some | Improve maintenance. |

| Bio diverse supporting ecological networks | Score | Comment | Potential Action | |
|---|-------|--|---|--|
| Contribute positively to biodiversity (habitats and species) | 3 | Mainly for informal amenity in good condition. | None required. | |
| Contribute positively to landscape setting | 3 | Good balance between elements. | None required. | |
| Connect with wider green networks | 2 | Connected in parts but could be improved. | Create links to surrounding spaces. | |
| Promote activity, health and well being | Score | Comment | Potential Action | |
| Provide diverse play, sport and recreational facilities | 3 | Good balance of activities. | None required. | |
| Provide places for social interaction | 3 | Good opportunity for social interaction | None required. | |
| Contains high quality appropriate and carefully sited facilities to meet user needs | n/a | Not relevant | None required. | |
| Community benefits | Score | Comment | Potential Action | |
| Safe and welcoming | 4 | No areas of poor visibility or entrapment points. | None required. | |
| Appropriate lighting levels | n/a | None required. | None required. | |
| Provide good routes to wider community facilities | 2 | Not connected to designated routes but quiet roads. | None required. | |
| Sense of local identity and place | 3 | Good sense of local identity on site and through views to the surrounding area. | None required. | |
| Opportunities for community involvement in management | 0 | No community involvement. | Community involvement could reduce maintenance costs. | |

Additional Comments: Good play park with plenty of equipment.

Site Description

| Open Space: The Pier | | Surve | yed by: Charlotte Slater |
|----------------------|----------------------|-------|--------------------------|
| Ownership: Public | Managed by: Council? |) | Area: St Mary's |

Type of open space:

| 6.1 Public Parks and Gardens | 6.6 Green Corridors | |
|---|--|---|
| 6.2 Private Gardens or Grounds | 6.7 Natural/Semi-Natural Greenspace | |
| 6.3 Amenity Greenspace | 6.8 Other Functional Greenspace | Х |
| 6.4 Playspace for Children and Teenagers | 6.9 Civic Space | |
| 6.5 Sports Areas | 6.10 Other Open Space | |

Description:

| Description: | |
|---|------------------|
| Area of grass with seating an top of the pier. | |
| Boundary Features Wall Fence Planting Landscape feature | Sea |
| Surfacing Hard Soft | Grass and tarmac |
| Landscaping/natural features • Planting / vegetation / habitat • Geology • Water body | Sea |

| Other built features Club House Maintenance shed Play Equipment | n/a |
|--|------------------------|
| Facilities Sports grounds Toilets/ Changing room Slipway Furniture Bins / Dog waste disposal | Toilets, pier, seating |
| Access/entrances Open Access Gates (type) Stiles | Open access |
| Paths Gravel Sealed Informal / desire lines | n/a |
| Car Parking Within the open spaces In close proximity None | Close by |
| Signage Welcome Regulatory Informative / interpretation | Information boards. |

| Recreation Sports/Games Walking/Jogging/Running Art | Walking |
|---|---------|
| Education Sports/Games Wildlife/Plants Play formal / informal Social | social |
| Events Local Agricultural Shows Music Events Tournaments / leagues | n/a |

| Visual Amenity Views within the site Views out of the site Open space provides a beneficial setting | Fantastic views across the bay |
|--|---|
| BiodiversityPlanted areasNatural areas | Some bedding plants in planters |
| Cultural/Historical Within the site View out of the site Open space provides a beneficial setting | Pier constructed between 1876-7 for herring boom. Also used during World Wars. |

| | | 1 | ia . | |
|---|--------------------------------------|--|---|--|
| | | X | Comments | |
| | | | Mainly adults (tourists) | |
| | | | | |
| | | Х | | |
| | | | | |
| | | | | |
| X | Comments | | | |
| Х | Depends or | n the tin | ne of year. | |
| | | | | |
| X | | | | |
| X | - | | | |
| X | Comments | | | |
| Х | Used all yea | ar round | ł. | |
| X | - | | | |
| X | - | | | |
| X | - | | | |
| | X X X X X X X X | X Depends or X X X X X X X Used all yes X X | X Comments X Depends on the tim X Depends on the tim X Comments X Used all year round X X X X | Mainly adults (tourists) X X X Comments X Y < |

Site Scoring – Quality Assessment

Scoring System:

| 4- Excellent | 3. Good condition | 2. Fair condition, | 1. Poor condition, | 0. Not fit for |
|-------------------|----------------------|--------------------|--------------------|----------------------|
| condition, no | no immediate | minor maintenance | immediate | purpose/unsafe, |
| improvement | improvements. | required. See | maintenance | major action |
| necessary. Review | Review in 5yrs time. | actions. | required. See | required before use. |
| in 10yrs time. | | | actions. | See actions |
| - | | | | immediately. |

| Accessible and well connected | Score | Comment | Potential Action |
|---|-------|--|----------------------------|
| Well located, close to community | 4 | Along front of the village. | None required. |
| Disabled access | 2 | Some disabled access. | None required. |
| Quality Paths, fit for purpose | n/a | No paths expected. | None required. |
| Accessible entrances in the right places | n/a | Open access | None required. |
| Connected to path network/ core path | n/a | Not relevant. | None required. |
| Good signage | 4 | Information in some detail. | None required. |
| Attractive and Appealing | Score | Comment | Potential Action |
| Attractive with positive image | 3 | Some noise intrusion but wouldn't deter users. Very little evidence of litter/ vandalism. | None required. |
| Quality materials used | 3 | Good materials used. | None required. |
| Quality furniture Bins Cycle stands Seating | 3 | Dog waste bin close by, seating and bin provide in good condition. | None required. |
| Quality equipment | n/a | None required. | None required. |
| Provide built facilities in clean, safe and usable condition | 4 | Onsite toilets well maintained. | None required. |
| Contains attractive plants and landscape elements | 2 | Some planting in planters, could be improved. | Incorporate more planting. |
| Well maintained (natural features) | 3 | Grass cleanly cut, few weeds. | None required. |
| | | | |

| Bio diverse supporting ecological networks | Score | Comment | Potential Action |
|---|-------|---|---|
| Contribute positively to biodiversity (habitats and species) | n/a | Not relevant. | None required. |
| Contribute positively to landscape setting | 3 | Good balance between elements. | None required. |
| Connect with wider green networks | 4 | Integrated very well into the wider green network | None required. |
| Promote activity, health and well being | Score | Comment | Potential Action |
| Provide diverse play, sport and recreational facilities | n/a | Not relevant. | None required. |
| Provide places for social interaction | 3 | Good opportunity for social interaction | None required. |
| Contains high quality appropriate and carefully sited facilities to meet user needs | 3 | Good facilities sited appropriately for most users. | None required. |
| Community benefits | Score | Comment | Potential Action |
| Safe and welcoming | 4 | No areas of poor visibility or entrapment points. | None required. |
| Appropriate lighting levels | 2 | Lighting along pier. | None required. |
| Provide good routes to wider community facilities | 2 | Not connected to designated routes but quiet road. | None required. |
| Sense of local identity and place | 3 | Good sense of local identity and place onsite and through views to the surrounding area. | None required. |
| Opportunities for community involvement in management | 0 | No community involvement. | Community involvement meant could reduce maintenance costs. |

Additional Comments: Good location for picnic benches, could include more planting.

Open Space Survey Form

Site Description

| Open Space: Rockworks Football Pitch | | | yed by: Alan Muir |
|--------------------------------------|--|--|-------------------|
| Ownership: Private | Ownership: Private Managed by: Private | | |

Type of open space:

| 6.1 Public Parks and Gardens | | 6.6 Green Corridors | |
|---|---|--|--|
| 6.2 Private Gardens or Grounds | | 6.7 Natural/Semi-Natural Greenspace | |
| 6.3 Amenity Greenspace | | 6.8 Other Functional Greenspace | |
| 6.4 Playspace for Children and Teenagers | | 6.9 Civic Space | |
| 6.5 Sports Areas | X | 6.10 Other Open Space | |

Description:

| Open greenspace centred arc pitch with smaller pitch at high | |
|--|--|
| | Timber and concrete posts with mesh. East boundary is a stone wall. |
| FencePlantingLandscape feature | |
| Surfacing Hard Soft | Mainly grass with gravel paths providing car access and route to maintenance shed. |
| Landscaping/natural | Grass, weeds and daisies. |
| features | |
| Planting / vegetation / habitat | |
| GeologyWater body | |

| Other built features Club House Maintenance shed Play Equipment | Pavilion and maintenance shed. |
|--|---|
| Facilities Sports grounds Toilets/ Changing room Slipway Furniture Bins / Dog waste disposal | One set of goals on main pitch with full sized goals dismantled and set to the side. Two small goals set up for smaller pitch. Totem pole and wooden seat near second entry point. |
| Access/entrances Open Access Gates (type) Stiles | Metal gate with push/pull latch. Large swing metal gates at car access point. |
| Paths Gravel Sealed Informal / desire lines | Compacted hardcore/gravel. No desire paths visible in the grass. |
| Car Parking Within the open spaces In close proximity None | Within gravel area in the space or car park near second entry point. |
| Signage Welcome Regulatory Informative / interpretation | Informs about Totem pole being part of a community project. Commemorative tag on wooden seat. |

Open Space Function:

| Recreation Sports/Games Walking/Jogging/Running Art | Sports, walking, jogging and running. |
|---|--|
| Education Sports/Games Wildlife/Plants Play formal / informal Social | Sports and social. |
| Events Local Agricultural Shows Music Events Tournaments / leagues | Amateur football league matches hosted by Holm FC. |

| Visual Amenity Views within the site Views out of the site Open space provides a beneficial setting | Open views to land and sea. |
|--|---|
| BiodiversityPlanted areasNatural areas | Grass. |
| Cultural/Historical Within the site View out of the site Open space provides a beneficial setting | Near Churchill barriers which were built during the second world war. |

Usage:

| | X | Comments | |
|---|--------------------------------------|---|---|
| | X | | |
| | X | | |
| | X | | |
| | X | | |
| | X | | |
| X | Comments | | |
| Х | | | |
| X | | | |
| X | | | |
| X | Comments | | |
| Х | | | |
| X | | | |
| X | | | |
| X | | | |
| | X X X X X X X X | X X | X X X X |

Site Scoring – Quality Assessment

Scoring System:

| 4- Excellent | 3. Good condition | 2. Fair condition, | 1. Poor condition, | 0. Not fit for |
|-------------------|----------------------|--------------------|--------------------|----------------------|
| condition, no | no immediate | minor maintenance | immediate | purpose/unsafe, |
| improvement | improvements. | required. See | maintenance | major action |
| necessary. Review | Review in 5yrs time. | actions. | required. See | required before use. |
| in 10yrs time. | - | | actions. | See actions |
| | | | | immediately. |

| Accessible and well connected | Score | Comment | Potential Action |
|--|-------|--|---|
| Well located, close to community | 3 | At edge of village with no direct pedestrian path to the space. | Provide pavement access. |
| Disabled access | 2 | Compacted gravel path may be suitable as a surface but unevenness and incline may prove difficult. Also lack of paved access to the space. | Provide pavement access to the space to connect with the rest of the village. Potential to create more accessible entry to the space. |
| Quality Paths, fit for purpose | 2 | Could be improved but use of space may make improving this unnecessary. | Provide smoother surfaced pathway. |
| Accessible entrances in the right places | 2 | Lack of access to the north. Both entries not fully accessible to all. | Address main entrance issues for easier access. |
| Connected to path network/ core path | 0 | Should provide continuous pavement route throughout village. | Provide pavement pathway. |
| Good signage | 3 | Regarding totem pole. No further information needed. | None required. |
| Attractive and Appealing | Score | Comment | Potential Action |
| Attractive with positive image | 3 | Quite a few weeds and daisies including on the playing surface. No litter evident. | None required. |
| Quality materials used | 2 | Gravel path fulfils function but could be improved. | Resurface access path. |
| Quality furniture • Bins • Cycle stands • Seating | 3 | Seating near dugouts. No bins but pavilion would be opened during match days and may be provided during such times. | None required. |
| Quality equipment | 4 | Goalposts in good condition. | None required. |

| Provide built facilities in clean, safe and usable condition | N/A | Could not access. Not relevant. | None required. |
|---|-------|---|--------------------------|
| Contains attractive plants and landscape elements | 3 | Totem pole provides interesting contrast to grass area. | None required. |
| Well maintained (natural features) | 3 | Weeds evident but grass generally well cut. | None required. |
| Bio diverse supporting ecological networks | Score | Comment | Potential Action |
| Contribute positively to biodiversity (habitats and species) | 3 | Large greenspace. | None required. |
| Contribute positively to landscape setting | 3 | Enables sporting activities to take place at various scales. | None required. |
| Connect with wider green networks | 3 | Connects with cycle route and coastal greenery. | None required. |
| | | | |
| Promote activity, health and well being | Score | Comment | Potential Action |
| Provide diverse play, sport and recreational facilities | 3 | Size of space should enable activities apart from football to occur. | None required. |
| Provide places for social interaction | 3 | During games or play activities. | None required. |
| Contains high quality appropriate and carefully sited facilities to meet user needs | N/A | Not relevant. | None required. |
| | | | |
| Community benefits | Score | Comment | Potential Action |
| Safe and welcoming | 3 | Only noise from infrequent passing of cars. | None required. |
| Appropriate lighting levels | 1 | Floodlights could be provided to prolong times of use. | Addition of floodlights. |
| Provide good routes to wider community facilities | 2 | Lacks pavement access along road. | Provide pavement access. |
| Sense of local identity and place | 4 | Open views of surrounding context. Further information available at car park near barrier crossing. | None required. |
| Opportunities for community involvement in management | 4 | Totem pole highlights involvement. | None required. |

Additional Comments:

Some form of continuous pavement route should be provided throughout the village settlement as a key priority and may promote usage out with match days. Resurfacing of access to the space and floodlight provision provide potential future improvements.



| Stenness | | | | | | | | | | | |
|-----------|----------------|------------|---------------------------|--------------------|-----|-----------|----------------------------|--------|----|-----------------|------------|
| Reference | Name of Site | Management | Management PAN65 Typology | Sub Category | Scc | ore crite | Score criteria breakdown % | ıkdown | | Overall Overall | Overall |
| | | | | | AWC | AA | AWC AA BD | PA | CB | score | score % |
| ST01 | Stenness | Council | 6.2 Private | 6.22 Schools | 71 | 58 | 67 | 75 | 63 | 75 63 55/84 | 65 |
| | Community | | Gardens or | | | | | | | | |
| | Primary School | | Grounds | | | | | | | | |
| | | | 6.4 Playspace for | I | | | | | | | |
| | | | Children & | | | | | | | | |
| | | | Teenagers | | | | | | | | |
| | | | 6.5 Sports Area | 6.51 Playing Field | | | | | | | |

Score criteria key: AWC - Accessible and well connected; AA- Attractive and appealing; BD- Bio diverse supporting ecological networks; PA- Promote activity, health and wellbeing; and CB- Community benefits.

Open Space Survey Form

Site Description

| Open Space: Stenness Community Primary School | | | yed by: Charlotte Slater |
|--|---------------------|--|--------------------------|
| Ownership: Public | Managed by: Council | | Area: Stenness |

Type of open space:

| 6.1 Public Parks and Gardens | | 6.6 Green Corridors | |
|---|---|--|--|
| 6.2 Private Gardens or Grounds | Х | 6.7 Natural/Semi-Natural Greenspace | |
| 6.3 Amenity Greenspace | | 6.8 Other Functional Greenspace | |
| 6.4 Playspace for Children and Teenagers | Х | 6.9 Civic Space | |
| 6.5 Sports Areas | X | 6.10 Other Open Space | |

Des Spo arou

| Description: | |
|--|--|
| Sports field, tree planting and around school | play area |
| Boundary Features Wall Fence Planting Landscape feature | Wooden fence/ wire fence, concrete block wall. |
| Surfacing • Hard • Soft | Concrete, tarmac, safety matting, grass. |
| Landscaping/natural features • Planting / vegetation / habitat • Geology • Water body | Trees, shrubs. |

| Other built features Club House Maintenance shed Play Equipment | Maintenance shed, play equipment. |
|--|--|
| Facilities Sports grounds Toilets/ Changing room Slipway Furniture Bins / Dog waste disposal | Playing field, netball court, seating, bins. |
| Access/entrances Open Access Gates (type) Stiles | Gates. |
| Paths Gravel Sealed Informal / desire lines | Concrete, informal. |
| Car Parking Within the open spaces In close proximity None | At the front of the school. |
| Signage Welcome Regulatory Informative / interpretation | Regulatory signs for play park |

Open Space Function:

| Recreation Sports/Games Walking/Jogging/Running Art | Sports/games |
|---|-------------------------------------|
| Education Sports/Games Wildlife/Plants Play formal / informal Social | Sports/games, plants, play, social. |
| Events Local Agricultural Shows Music Events Tournaments / leagues | Football games? |

| Visual Amenity Views within the site Views out of the site Open space provides a beneficial setting | Some visual amenity on site. |
|--|------------------------------|
| BiodiversityPlanted areasNatural areas | Tree planting and shrubs |
| Cultural/Historical Within the site View out of the site Open space provides a beneficial setting | n/a |

Usage:

| User Group: | | | X | Comments |
|-----------------------|---|--------------|----------|------------------------------------|
| Children | | - | Х | Mainly children during break times |
| Teenager/ Young Adult | | | | - |
| Adults | | | | |
| Families | | | Х | - |
| Elderly | | | | 7 |
| When space is used: | Χ | Comments | <u> </u> | |
| Morning | Х | Mainly duri | ng brea | k times |
| Afternoon | X | _ | | |
| Evening | | - | | |
| Seasonal Use: | X | Comments | | |
| Spring | Х | All year rou | ind | |
| Summer | X | _ | | |
| Autumn | X | _ | | |
| Winter | X | - | | |
| | | | | |

Site Scoring – Quality Assessment

Scoring System:

| 4- Excellent | 3. Good condition | 2. Fair condition, | 1. Poor condition, | 0. Not fit for |
|-------------------|----------------------|--------------------|--------------------|----------------------|
| condition, no | no immediate | minor maintenance | immediate | purpose/unsafe, |
| improvement | improvements. | required. See | maintenance | major action |
| necessary. Review | Review in 5yrs time. | actions. | required. See | required before use. |
| in 10yrs time. | | | actions. | See actions |
| | | | | immediately. |

| 4 2 3 3 3 2 | In the centre of the village Good disabled access. Paths generally good. In good location and accessible, in good condition. Paths to and through the site. Limited information available. | None required |
|----------------------------|--|---|
| 3 3 3 | Paths generally good. In good location and accessible, in good condition. Paths to and through the site. Limited information | None required None required None required |
| 3 | In good location and accessible, in good condition. Paths to and through the site. Limited information | None required |
| 3 | accessible, in good condition. Paths to and through the site. Limited information | None required |
| - | site. Limited information | |
| 2 | | None required |
| | | |
| ore | Comment | Potential Action |
| 2 | Some noise but quiet road, some litter. | Clean up litter. |
| 2 | Suitable materials used. | None required |
| 3 | Seating in average condition, bins provided. | None required |
| 2 | Some empty places in play area, rest of the equipment in reasonable condition. | Some improvements. |
| n/a | Not relevant. | None required |
| 2 | Some variety of planting contributing to the space but could be improved. | Planting beneath trees would be an improvement and planting up the planters. |
| 3 | Grass clean cut, few weeds. | None required |
| | 2 3 2 /a 2 | Some noise but quiet road, some litter. Suitable materials used. Seating in average condition, bins provided. Some empty places in play area, rest of the equipment in reasonable condition. Not relevant. Some variety of planting contributing to the space but could be improved. Grass clean cut, few |

| Bio diverse supporting ecological networks | Score | Comment | Potential Action |
|---|-------|--|---|
| Contribute positively to biodiversity (habitats and species) | 2 | Actively managed for formal and informal amenity. | Creating understory beneath tree planting. |
| Contribute positively to landscape setting | 3 | Good balance between elements. | None required |
| Connect with wider green networks | 3 | Integrated well. | None required |
| Promote activity, health and well being | Score | Comment | Potential Action |
| Provide diverse play, sport and recreational facilities | 3 | Good balance of activities for various user groups. | None required |
| Provide places for social interaction | 3 | Good opportunity for social interaction | None required |
| Contains high quality appropriate and carefully sited facilities to meet user needs | n/a | Not relevant. | None required |
| Community benefits | Score | Comment | Potential Action |
| Safe and welcoming | 4 | No areas of poor visibility or entrapment points. | None required |
| Appropriate lighting levels | n/a | Not relevant. | None required |
| Provide good routes to wider community facilities | 3 | Good connection to designated routes. | None required |
| Sense of local identity and place | 3 | Good sense of local identity and place on site and through views to the surrounding area. | None required |
| Opportunities for community involvement in management | 0 | No community involvement. | Community involvement could reduce maintenance costs. |

Additional Comments: Good school grounds, just some minor improvements such as more planting and the play equipment.