

# Stantec

Orkney Inter-Island Transport Study Outer North Isles Outline Business Case - Westray Public Engagement





# Summary of main outcomes

H ISLES

### Summary – Vessel and Landside Infrastructure

The final vessel specification will not be defined until the Final Business Case / design stage. However, the working assumptions are as follows:

- **4** \* circa 30-car Ro-Pax linkspan vessels which would provide interchangeability across the Outer North Isles (ONI) fleet
  - This would be expected to largely accommodate current and forecast future car-based demand
- For the infrastructure, we have assumed a maximum 65m length overall vessel (LOA) to allow for future-proofing and uncertainty in the final design of the vessel

- This is the maximum length of vessel which can be accommodated at current ONI ports without major infrastructure investment
- A drawing of the proposed landside infrastructure for **Westray** is shown on the next board
- Proposed vessel speed is **12 knots**
- Freight capacity 150T minimum. The vessels would have capacity for handling abnormal vehicle loads
- Anticipated that the vessels will use a greener fuel, although the exact fuel type would be decided through liaison with vessel designer(s) / shipyard(s)

К К



#### Orkney ONI OBC Option Development Westray (Rapness) -Berth for Design RoRo Vessel

#### Current Vessels

 3 ONI RoRo Vessels; MV Earl Sigurd, MV Earl Thorfinn and MV Varagen

#### Potential Future Vessel (Shown)

 Design RoRo Vessel, 14.3m beam and 3.7m draught, maintaining capacity of current fleet

#### Potential Solutions (Shown)

- Extend berth by 20m to accommodate Design RoRo vessel and provide increased shelter.
- Optional additional berth extension to assist with berthing and to create more shelter.
- Capital dredge to 5.7mCD to give maintained depth of 4.7mCD

#### Notes

- Exposed from south-east.
- · Vessel surges on the berth, even in calm conditions.
- · Waves reflect off shore and can increase vessel surging.
- Available water depth at LAT and MLWS shown for potential future Design RoRo vessel, with 1m UKC.
- Approximate dredge area shown to allow non tidally restricted berth for potential future Design RoRo vessel.



#### Note: Bathymetric Survey May 2006 All level are to Chart Datum.





4

0 R

S Ш

\_

S

– т

 $\vdash$ 

С

0

z

പ

ш

 $\supset$ 

0

 $\succ$ 

 $\supset$ 

S

С

0

۲

S

A N

ЧК

z

∢

I S L

KNEY INTER-

### Summary – Timetable

The below provides an **illustrative indication** of the timetable which could be provided 'from' Westray by the preferred option. Actual timetables would be defined through consultation with communities

SUMMER / WINTER	05:00 -	- 09:00	09:00 -	- 13:00	13:00 -	- 17:00	17:00 – 21	:00	21:00 -	00:00
Monday	FERRY	PLANE	FERRY		FERRY	PLANE				
Tuesday	FERRY		FERRY	PLANE	FERRY	PLANE				
Wednesday	FERRY		FERRY	PLANE	FERRY	PLANE				
Thursday	FERRY		FERRY	PLANE	FERRY	PLANE				
Friday	FERRY			PLANE	FERRY	PLANE	FERRY			
Saturday	FERRY	PLANE					FERRY		FERRY	
Sunday			FERRY			PLANE			FERRY	

REFIT	05:00	- 09:00	09:00 - 13:00	13:00 – 17:00	17:00 – 21:00	21:00 - 00:00
Monday	FERRY	PLANE	FERRY	PLANE	FERRY	
Tuesday	FERRY	PLANE		FERRY PLANE		
Wednesday	FERRY	PLANE	FERRY	FERRY PLANE		
Thursday	FERRY	PLANE		FERRY PLANE	FERRY	
Friday	FERRY	PLANE	FERRY	PLANE	FERRY	
Saturday	FERRY	PLANE			FERRY	

0

STUDY

С Ο ۰ S z  $\triangleleft$ പ  $\vdash$ Δ z ∢ \_ S Ľ ш  $\vdash$ z  $\succ$ ш z  $\mathbf{x}$ Ľ 0

### **Summary – Connections**

- The table below shows the **change in weekly 1-way connections** based on the illustrative timetable presented on the previous board
- It should be noted that this timetable is <u>illustrative only</u> and based on common assumptions across the network. However, the value of the Papa Westray – Westray flights from a tourism perspective is well-understood and the actual timetable would in reality include a combination of direct and indirect flights via Papa Westray to be agreed with the respective communities

		Total 1-way Weekly Sailings	Total Number of 1-way Direct Sailings	Total Number of 1-way Indirect Sailings	Total Number of 1- way Direct Flights	Total Number of 1- way Indirect Flights
Summer	Current Timetable	34	33	1	12	12
Summer	Preferred Timetable	40	40	0	24	0
Dofit	Current Timetable	34	33	1	12	12
Refit	Preferred Timetable	34	33	1	24	0



# The story so far...

 $\bigcirc$ 

## The story so far...

- In autumn 2015, Orkney Islands Council, in partnership with HITRANS, Highlands & Islands Enterprise and Transport Scotland Orkney commissioned the Inter-Island Transport Study (OIITS)
  - The study made the case for additional capital and revenue funding for Orkney's internal transport network, recognising that both service levels and the replacement of capital assets lagged equivalent areas of Scotland
- The initial phase of OIITS ran from September  $\bullet$ 2015 to October 2016 and developed the Strategic Business Case (SBC), which:
  - Developed the 'case for change' for investment in inter-island transport infrastructure and services across the Orkney Islands

- Developed and appraised a range of options to meet the identified transport needs of each island and shortlisted a number of these options for further consideration at Outline Business Case, the next step in the process
- The SBC concluded that the immediate priorities ۲ to progress to Outline Business Case (OBC) were:
  - Additional revenue funding to operate more services
    - The outputs of this work fed into the recent announcement of additional funding and fares reductions for Orkney Ferries' services
  - Capital investment in new vessels and supporting infrastructure for the Outer North Isles

∢

S

۲

ш  $\vdash$ 

z

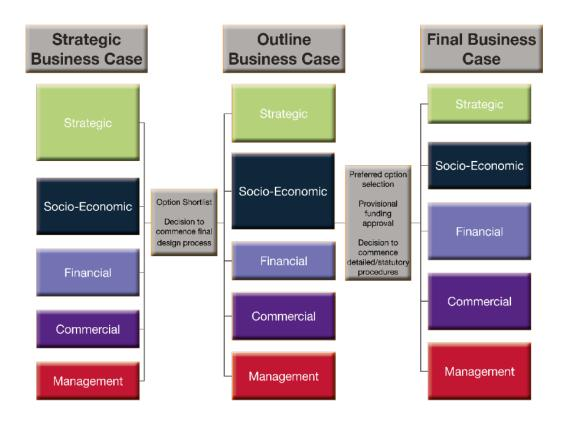
 $\succ$ 

ш z

 $\mathbf{x}$ പ

### **Transport Scotland Business Case Guidance**

- Securing investment in transport infrastructure in Scotland requires a 'business case' to be made in three stages:
  - Strategic Business Case (SBC): Develops and considers a range of options to meet an identified set of transport needs
  - Outline Business Case (OBC): Determines a preferred option and outlines the means by which it should be funded, procured and delivered
  - Final Business Case (FBC): Undertaken at the point of procurement refines the business case and finalises the funding, procurement and delivery mechanisms
- This OBC work only covers the Strategic and Socio-Economic Cases, but provides a preferred option to be taken forward



### **Outer North Isles Capital Outline Business Case**

- The SBC concluded the following for the Outer North Isles network:
  - There is a requirement for four new vessels (plus a replacement for MV Golden Mariana – now delivered) if the year-round level of service offered is to be in line with the lower end of the Transport Scotland 'Routes and Services Methodology' (RSM) – this may be either:
    - 4 Ro-Pax (roll-on / roll-off passenger vessels); or
    - 3 Ro-Pax vessels and 1 freighter (which would carry freight and cars but would be limited in terms of passenger numbers)

- The ONI Capital OBC was commissioned in late 2018 and consists of two phases:
  - Phase 1 (September 2018 September 2019)
    - Answered a set of infrastructure questions which define the future shape of the ONI network
  - Phase 2 (October 2019 January 2021)
    - Determines the preferred vessel mix, the case for a third aircraft and illustrative timetables / service levels which could be derived from this
    - Recommended preferred option package presented to Members in January 2021
    - Following budget negotiations with Scottish Government for Financial Year 2021/22 and Scottish Parliament elections, the proposed solution is now being presented to communities for comment

### What are we presenting today?

- Phase 2 of the OBC, which sets out a preferred option for the ONI air and ferry services
- In setting out the steps taken to arrive at this preferred option, these exhibition boards:
  - Recap on the outcomes of the Year 1 work
  - Provide evidence on **ferry vehicle deck utilisation** (i.e. how full is the car deck?)
  - Summarise the functioning of the **island supply-chain**, approach to **service delivery** and **personal travel** (as of 2019)
  - Establish the **preferred timetable option**

- Detail the vessel and infrastructure specification required to deliver this
- Summarise the **cost to government**
- Detail **next steps**
- A **feedback form** can be found here: <u>https://forms.office.com/r/a2mcWJkdLy</u>
  - The feedback gathered will be used to review and refine the preferred option as necessary
  - Any questions or comments for the study team can also be sent to <u>OIITS@stantec.com</u>

۲

ш

⊢ Z

 $\succ$ 

RKNE



### **Recap of Year 1 Outcomes**



### What are we trying to achieve?

- The following study objectives were set in the SBC and agreed with communities:
  - **Transport Planning Objective 1:** The capacity of the services should not act as a constraint to regular and essential personal, vehicular and freight travel between the island and Orkney mainland.
  - **Transport Planning Objective 2b:** Where an island does not have a 'commutable' combined ferry or air / drive / public transport / walk time to a main employment centre, the scheduled connections should permit at least a half-day (e.g. 4 hours) in Kirkwall or Stromness 7-days a week, all year round.
  - **Transport Planning Objective 3:** The scheduled time between connections should be

minimised to increase flexibility for passengers and freight by maximising the number of island connections across the operating day.

- **Transport Planning Objective 4:** The level of connectivity provided should minimise the variation within and between weekdays, evenings, Saturdays and Sundays.
- **Transport Planning Objective 5:** Where practicable and realistic, islanders should be provided with links to strategic onward connections without the need for an overnight stay on Orkney mainland.

### Outer North Isles – Year 1 Outcomes

- ONI Year 1 (2019) OBC focused on answering a set of 'network definition' questions:
  - Future infrastructure solutions for North
    Ronaldsay and Papa Westray
  - Whether **Stronsay ferry terminal** should be relocated to the west coast of the island
  - Whether overnight berths should be developed at Eday and Westray
- Outcomes of Year 1 work presented to:
  - North Ronaldsay, Papa Westray and Stronsay communities in summer 2019 (public exhibitions were held as the bigger potential infrastructure changes related to these islands)
  - Eday, Sanday and Westray Community Transport Representatives (19<sup>th</sup> June 2019)

- Preferred options from Year 1:
  - Papa Westray served by a new Ro-Ro service to Kirkwall, at least on the current timetable and which could be gradually expanded
  - New Papa Westray Westray passenger only vessel (MV Nordic Star)
  - Berth at North Ronaldsay converted to Ro-Ro
  - Stronsay ferry terminal retained in Whitehall in short-term
    - Longer-term option to relocate terminal at point of life expiry retained
  - Overnight berths should not be developed at Eday and Westray
    - Early morning and later evening departures facilitated by Kirkwall-based vessels operating a longer-day

# **Capacity Utilisation**



## Vehicle Deck Capacity Utilisation

- In order to inform the future vessel specification, a detailed review of vessel vehicle deck capacity utilisation was undertaken
  - Passenger capacity is rarely an issue
- This work was undertaken prior to the announcement of fares reductions, but the emerging solution has been designed to account for potential growth
- Analysis confirms that, on occasions, vehicledeck capacity can be a problem on the ONI routes:
  - 17% of sailings on the Eday-Sanday-Stronsay route combination demonstrate a vehicle deck load factor >90% (i.e. the sailing is effectively

full to capacity)

- Equivalent figure for Westray is **15%**
- Deadweight capacity is also a problem, but less frequently than vehicle deck capacity (except on the Westray route)
- There are **three recurring themes** where load factors are high:
  - Sailing is **indirect**, calling at two or three islands on a single rotation from Kirkwall
  - Sailing is operated by MV Earl Sigurd or MV
    Earl Thorfinn
  - The timetable for that day only provides **two island calls**, thus clustering demand onto a particular sailing in each direction
  - Each of these problems will be addressed in a 4-vessel solution

SLES

ER NORTH

 $\supset$ 

0

 $\succ$ 

D D

S

0 R

S ₽

z

∢

۲

⊢ □

z

∢

S L

۲

⊔ ⊢ N

 $\succ$ 

ш Z

К К

# Vehicle Deck Capacity Utilisation – Westray – 2017/18

- The chart on the right highlights sailings which have less than 10% free deck space available or are over capacity
- The key points to note are:
  - **151** Westray sailings recorded a load factor greater than 90%, which accounts for **16%** of all sailings during 2017/18
  - Immediate capacity constrained sailings (shaded red) are the:
    - 07:20 and 16:20 Kirkwall to Westray sailings
    - 09:00 Westray to Kirkwall sailing
    - Additionally, the **17:55 sailing from Westray to Kirkwall** is also occasionally capacity constrained

Time	Kirkwall Westray	Westray Kirkwall
07:00:00	Summer: 5 Winter: 0 Refit: 0	
07:20:00	Summer: 25 Winter: 7 Refit: 2	
08:30:00		Summer: 3 Winter: 0 Refit: 0
09:00:00		Summer: 21 Winter: 8 Refit: 1
09:40:00	Summer: 7 Winter: 0 Refit: 0	
13:00:00	Summer: 6 Winter: 0 Refit: 0	
13:35:00		Summer: 2 Winter: 0 Refit: 0
14:35:00		Summer: 6 Winter: 6 Refit: 1
16:20:00	Summer: 11 Winter: 10 Refit: 1	
17:00:00	Summer: 1 Winter: 1 Refit: 0	
17:55:00		Summer: 11 Winter: 4 Refit: 1
18:00:00		Summer: 9 Winter: 0 Refit: 0
18:35:00		Summer: 1 Winter: 1 Refit: 0

76

Total

75

# Weight Capacity – Westray – 2017/18

- Analysis of tonnage carried was also undertaken to identify any weight-based capacity issues
- The key points to note are:
  - 155 sailings were recorded where deadweight capacity acted as a constraint, which accounts for 17% of all sailings during 2017/18
  - **40%** of these sailings occurred during the winter timetable
  - A further **34%** were recorded as having occurred during the refit timetable
  - The sailing of most importance to note is the 16:20 Kirkwall to Westray sailing, which highlights weight capacity issues across all three timetable operational periods. This is due to the clustering of outbound freight demand to Westray on this sailing

Time	Kirkwall to Westray	Westray to Kirkwall
720	Summer: 2 Winter: 8 Refit: 6	
830		Summer: 4 Winter: 0 Refit: 0
900		Summer: 1 Winter: 8 Refit: 2
940	Summer: 1 Winter: 0 Refit: 0	
1035	Summer: 1 Winter: 2 Refit: 0	
1100	Summer: 0 Winter: 0 Refit: 1	
1200	Summer: 1 Winter: 0 Refit: 0	
1300	Summer: 4 Winter: 9 Refit: 10	
1330	Summer: 0 Winter: 12 Refit: 7	
1435		Summer: 1 Winter: 0 Refit: 0
1620	Summer: 12 Winter: 23 Refit: 26	
1700	Summer: 14 Winter: 0 Refit: 0	

139

Total

16

N A

ЧВ

D Z

SLA

പ

ш Н

z


≻ ш

R K N

## Supply-Chain, Services and Personal Travel

This section profiles the supply-chain, services and personal travel characteristics of the six islands, with a focus on Westray

Note that the data were largely collected in <u>2019</u>



### Why are the services used?

- To inform the ONI preferred option, a research programme was carried out to understand the use of the ferry and air services.
- Supply-chain
  - Depth interviews with hauliers and the ONI distribution centre at Hatston 2018

- Service delivery (e.g. education, health, veterinary services, banking etc)
  - Depth interviews with service providers 2019
- Personal travel
  - Stakeholder consultation (e.g. businesses, island transport providers) - 2019
  - ONI resident survey large sample size, as shown in the table below 2019

	No. of Responses	Population at 2011 Census	Response as % of Total Population
Eday	33	160	21%
North Ronaldsay	17	72	24%
Papa Westray	54	90	60%
Sanday	131	494	27%
Stronsay	147	353	42%
Westray	168	588	29%

# Supply-Chain

- Overall, the ONI freight market is marginal and requires workarounds to deliver a satisfactory level of service to customers
  - Current ferry timetables to some extent reflect this requirement
- Livestock exports account for a significant proportion of the overall freight traffic heavy concentration in September and October
- All 'less than full load' goods being moved to Eday, Sanday, Stronsay and Westray are consolidated at the ONI hub in Hatston Industrial Estate
- Island hauliers have developed operating systems within the constraints imposed by the low demand and the current assets and timetables
  - There is a focus on **minimising the vehicle-deck footprint** of freight (less so on the Westray route), meaning that loads are often very heavy relative to the length of the vehicle, and thus amplify the deadweight capacity issues on the vessels



# Supply-Chain

### Westray

- Haulage arrangements in Westray are similar to mainstream haulage arrangements in other islands of a comparable size, Barra for example
- Single main haulier which uses conventional commercial vehicles and comparatively high-levels of self haulage, reflecting higher overall volumes in Westray
- Westray market overall is the largest of the ONI, with a range of products being moved from the island including livestock, bakery products and aquaculture amongst others

### • Eday

- Served by the Stronsay haulier, primarily using a trans-shipment model, with goods dropped off at a container at the foot of the pier and picked up by the island Co-op van.
  - Eday Stronsay service is therefore a key connection in the current timetable
- Anticipated to be growth in the export of liquid hydrogen in the years ahead, which may present a timetabling and capacity challenge given its 'dangerous goods' categorisation

### Stronsay

- On-island haulier with flexible fleet of vehicles
- Outwith general consumables, the main movements are related to the livestock sector i.e. outbound movement of livestock and inbound movement of feed, hay etc

### Sanday

- Similar to Stronsay, albeit the haulier serves that island only
- Island community shop has its own van that is used for the collection of supplies – level of self-haulage generally higher than Stronsay

### Papa Westray and North Ronaldsay

- Lo-Lo freight service Orkney Ferries acts as the *de facto* haulier
- Small / loose freight moved between Westray and Papa Westray on passenger only vessel
- Air service plays a role in delivery of consumables to islands, particularly during refit

SLES

ER NORTH

 $\supset$ 

0

~

D

S

പ

0

۵

თ Z

R

 $\vdash$ 

Δ

z

∢

S S

Ľ

ш

z

 $\succ$ 

ш Z

 $\mathbf{x}$ 

## Service Delivery – Westray

### Education

- Westray has a Junior High, but S5-S6 pupils travel into Kirkwall
- Pupils travel into Kirkwall on the Sunday evening ferry and then back on the Friday afternoon ferry
- This leads to a truncated weekend where children are only at home from Friday evening until Sunday evening
- There is also significant layover time in Kirkwall on the Friday school finishes at 12:20 and the ferry does not depart until 16:20
- Itinerant teachers travel on the air service this means that the first flight of the day to Westray / Papa Westray and the last departure from the islands has between 1-4 teachers onboard

### • Health

- Westray has on-island GP cover and community nurses, so the ferry and air services are not used for daily transport
- The three island GPs live off-island and travel in by ferry / air
- Medical supplies, samples etc move on the ferry as part of the general island supply-chain
- Waste Management
  - ONI ferry service moves all waste and recyclate from the ONI to

Orkney mainland for processing and / or onward transportation

- Westray is the only island with a scheduled Council collection alternate weekly collection between general waste and recyclate
- Understood that refuse lorry travels on 16:20 ferry on a Tuesday and returns on the 09:00 from Westray the next day
- Veterinary Services
  - Use of both ferry and air services for visits to the isles. Ferry timetable can act as a constraint, as can capacity on the air service
  - Animals also brought into Kirkwall by ferry for appointments
- Banking
  - Royal Bank of Scotland branch on Westray opened on Wednesday only
  - Banker flies in on first flight and returns to Kirkwall on the last flight
- Utilities
  - Regular utilities related traffic will generally travel in owncompany vehicles and will be absorbed within the wider car carryings data for the ferry network.

### Personal Travel – Resident Survey, ONI-wide

- Use of the ONI air and ferry service is relatively infrequent:
  - Half of residents typically make **1-3 journeys per month**
  - More frequent trip making is observed on islands with fewer services or industries such as Eday
  - Nonetheless, almost all island residents make at least a handful of trips to Orkney mainland each year, highlighting the importance of Kirkwall as the main service centre for the isles
- Use of ferry typically because residents want to take a car or are conveying goods, luggage or animals which cannot be taken on the plane. Securing a booking on the air service is an issue in the larger population islands
- Outwith North Ronaldsay / Papa Westray, no dominant reason for residents choosing to use the air service - main reasons clustered around time sensitive trips where the journey time, arrival time into Kirkwall or connection with an onward flight or ferry to the Scottish mainland are of importance
- ONI services are used for a wide variety of purposes,

dominated by **personal business and leisure activities**. Whilst shopping, health, business travel and visiting friends and relatives are the main reasons for travelling, any single trip is likely to combine multiple activities

- ONI residents are broadly satisfied overall with secondary schooling arrangements, but a common concern is children having to travel into Kirkwall for school on a Sunday afternoon (truncated weekend)
- Around 75% of respondents do not consider the current services as sufficient for their family's day-to-day needs now and in the future
- The common factor across islands is that the number of **vessels, aircraft and human resource are too few** to deliver a level of service comparable with national benchmarks
- There is an overwhelming desire (90% of respondents answered in favour) for improved connectivity to Orkney mainland amongst island communities

### Personal Travel – Westray Residents

### • Travel frequency and mode:

- **45%** of residents travel to Orkney mainland 2-3 times per month
- 24% travel at least weekly to Orkney mainland
- **70%** of respondents always use the ferry service to make their journey to Orkney mainland during the summer, while **26%** use both the ferry and air services
- During the winter and refit periods, the percentage of those travelling by ferry reduces marginally, as some users switch to solely using the air service during these periods
- In the previous 12-month period, **51%** of respondents had not visited another ONI island
- Main Journey Purpose:
  - 23% of respondents mainly travel to attend health appointments, followed by visiting friends & family

(18%) and travel to and from work and business travel at 13% respectively

- Current and future connections:
  - Only 27% of respondents believe that the current air and ferry connections are sufficient for their family's day-to-day needs now and in the future
  - 33% of respondents felt that the current air and ferry connections are not sufficient to ensure the long-term sustainability of Westray
  - Overall, 90% of people agreed that improved connectivity between Westray and Orkney mainland would make Westray a more attractive place to live and bring up families in the future

Z ∀

SL

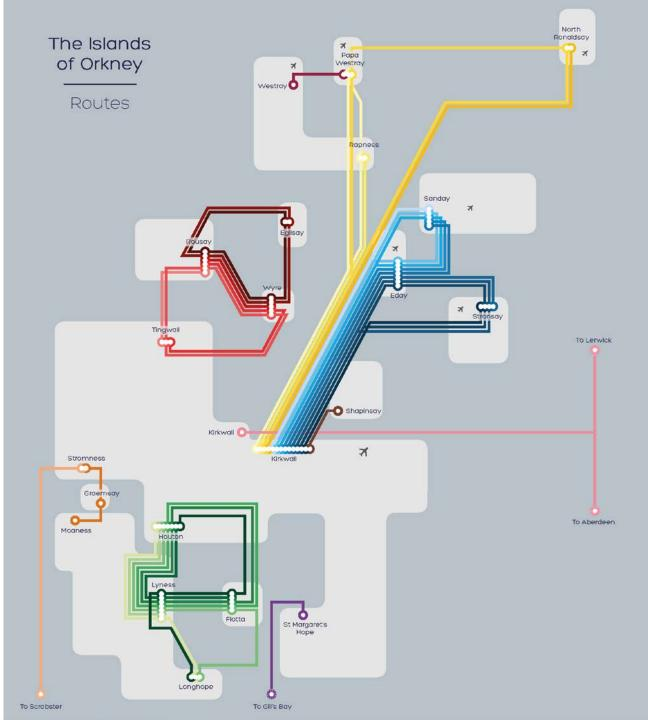
Ц Ш

⊢ Z

≻ ш

R K N

### Illustrative Timetables – ONI Network Plan



 $\bigcirc$ 

## **Community Aspirations**

- Through desk-based research, the resident survey and consultation, the following community timetable aspirations were identified:
- Limited appetite for daily '9 'til 5' commuting although the ability to work on mainland a handful of days a week considered beneficial (likely to be an even more prominent position post-COVID)
- Regular and reliable access to Orkney mainland for services
  - Equality issue several island residents highlighted that they are paying Council Tax for services which they cannot regularly access, particularly at weekends
- No significant aspiration for scaling-up of service beyond 3 \* return sailings per day – morning, 'middle' and evening ferry

- Later last departure on a Friday and Saturday (19:30-20:00)
- Early Monday arrival into Kirkwall education, non-daily commuting and marts
- Early afternoon departure from Kirkwall on Friday for school children travelling home
- Improved connectivity with 'middle' Pentland
  Ferries / seasonal NorthLink southbound sailings
- Scaling up of North Ronaldsay and Papa Westray to minimum 3-sailings per week
- Reduced multi-leg air services

### **Timetable Principles**

- The community aspirations were used to develop a set of timetable principles, which are set out below
  - Note that there are conflicts within them and not all can be satisfied – a detailed timetabling exercise would need to be undertaken as the solution progresses

### Timetable principles

- Ability to offer a **consistent summer and winter timetable**
- **Refit timetable** offering same number of connections as **current summer timetable**
- Eday, Sanday, Stronsay and Westray
  - 3 return connections per day Monday Saturday
  - 2 return connections per day Sunday
  - Early Monday arrival, although potential long-

term requirement for a second Kirkwall linkspan

- Friday and Saturday evening connections
- Sunday morning and early evening connection for children travelling to Kirkwall Grammar School
- **Timetable built around direct connections**, but incorporates Eday–Stronsay freight link as a key requirement in the current timetable
  - Some additional indirect connections on Papa
    Westray and North Ronaldsay days
- Papa Westray and North Ronaldsay
  - 2-3 days per week service
- Air service
  - Focus 3rd aircraft on reducing multi-leg journeys
  - Improved resilience

### **Preferred Timetable Option**

A working timetable has been developed within the constraints imposed by infrastructure, vessels and crewing hours. Several options were considered and the following identified as the preferred timetable option:

Option 2: Single crew, combination of 'standard' (i.e. no break except in the middle of the day) and split-shift days

- Standard timetable as follows:
  - Monday: 'standard day' with early start e.g. 05:00-17:00
  - Tuesday Thursday: 'standard day' e.g. 06:00-18:00
  - Friday & Saturday: split-shift e.g. 06:00-13:30 break 18:00-22:00
  - Sunday: Two rotations e.g. 09:00-13:00 break 17:00-21:00
  - On North Ronaldsay and Papa Westray days, the timetable for these islands would be largely structured as at present

### Indicative 'from' Westray Timetable

The below provides an **illustrative indication** of the timetable which could be provided 'from' Westray by the preferred option. Actual timetables would be defined through consultation with communities

SUMMER / WINTER	05:00 ·	- 09:00	09:00 -	- 13:00	13:00 -	- 17:00	17:00 – 21:00	21:00 - 00:00
Monday	FERRY	PLANE	FERRY		FERRY	PLANE		
Tuesday	FERRY		FERRY	PLANE	FERRY	PLANE		
Wednesday	FERRY		FERRY	PLANE	FERRY	PLANE		
Thursday	FERRY		FERRY	PLANE	FERRY	PLANE		
Friday	FERRY			PLANE	FERRY	PLANE	FERRY	
Saturday	FERRY	PLANE					FERRY	FERRY
Sunday			FERRY			PLANE		FERRY


REFIT	05:00	- 09:00	09:00 - 13:00	13:00 – 17:00	17:00 - 21:00	21:00 - 00:00
Monday	FERRY	PLANE	FERRY	PLANE	FERRY	
Tuesday	FERRY	PLANE		FERRY PLANE		
Wednesday	FERRY	PLANE	FERRY	FERRY PLANE		
Thursday	FERRY	PLANE		FERRY PLANE	FERRY	
Friday	FERRY	PLANE	FERRY	PLANE	FERRY	
Saturday	FERRY	PLANE			FERRY	

# **Benefits of Preferred Timetable Option**

- The benefits of the preferred timetable solution for Westray are:
  - Broadly delivers the minimum Routes & Services Methodology outcome
  - Provides a half-day and full-day in Kirkwall Monday to Saturday
  - Facilitates a **Sunday day-return** to Kirkwall
  - Provides for later evening sailings on a Friday and Saturday
  - 3<sup>rd</sup> aircraft would eliminate most of the multi-leg journeys, creating a largely point-to-point air network
  - There is considerable scope to flex this model in response to the annual timetable consultation process
  - The table below shows the **change in weekly 1-way connections** based on the illustrative timetable presented on the previous board
  - It should be noted that this timetable is <u>illustrative only</u> and based on common assumptions across the network. However, the value of the Papa Westray – Westray flights from a tourism perspective is wellunderstood and the actual timetable would in reality include a combination of direct and indirect flights via Papa Westray to be agreed with the respective communities

		Total 1-way Weekly Sailings	Total Number of 1-way Direct Sailings	Total Number of 1-way Indirect Sailings	Total Number of 1-way Direct Flights	Total Number of 1-way Indirect Flights
Summer	Current Timetable	34	33	1	12	12
Summer	Preferred Timetable	40	40	0	24	0
Dofit	Current Timetable	34	33	1	12	12
Refit	Preferred Timetable	34	33	1	24	0

# Vessel and Infrastructure Specification



 $\bigcirc$ 

### **Vessel and Infrastructure Specification**

- Options presented are based on 4 \* circa 30 Passenger Car Unit Ro-Pax linkspan vessels which would provide interchangeability across the ONI fleet
  - This would be expected to largely accommodate current and forecast future car-based demand
- Vessel design is not confirmed until Final Business Case stage. However, for the infrastructure, we have assumed a maximum
   65m length overall vessel (LOA) to allow for future-proofing and uncertainty in the final design of the vessel.
  - This is the maximum length of vessel which can be accommodated at current ONI ports without major infrastructure investment
- Proposed vessel speed is **12 knots**
- Freight capacity 150T minimum. The

vessels would have capacity for handling abnormal vehicle loads

- Anticipated that the vessels will use a greener fuel, although the exact fuel type would be through liaison with vessel designer(s) / shipyard(s)
- The initial focus would be on the most vulnerable part of the network first – North Ronaldsay and Papa Westray
  - Removing the reliance on Lo-Lo would allow a full Ro-Ro timetable to be developed
- A drawing of the proposed **landside infrastructure** solution for **Westray** is shown on the next board



#### Orkney ONI OBC Option Development Westray (Rapness) -Berth for Design RoRo Vessel

#### Current Vessels

 3 ONI RoRo Vessels; MV Earl Sigurd, MV Earl Thorfinn and MV Varagen

#### Potential Future Vessel (Shown)

 Design RoRo Vessel, 14.3m beam and 3.7m draught, maintaining capacity of current fleet

#### Potential Solutions (Shown)

- Extend berth by 20m to accommodate Design RoRo vessel and provide increased shelter.
- Optional additional berth extension to assist with berthing and to create more shelter.
- Capital dredge to 5.7mCD to give maintained depth of 4.7mCD

#### Notes

- Exposed from south-east.
- · Vessel surges on the berth, even in calm conditions.
- · Waves reflect off shore and can increase vessel surging.
- Available water depth at LAT and MLWS shown for potential future Design RoRo vessel, with 1m UKC.
- Approximate dredge area shown to allow non tidally restricted berth for potential future Design RoRo vessel.



#### Note: Bathymetric Survey May 2006 All level are to Chart Datum.





0 R

 $\bigcirc$ 

S Ш

\_

S

– т

 $\vdash$ 

R

0

z

പ

ш

 $\supset$ 

0

 $\succ$ 

 $\supset$ 

S

С

0

۲

S

A N

ЧК

z

∢

I S L

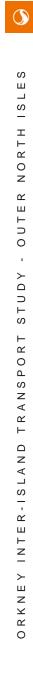
KNEY INTER-

### **Cost to Government**

Landside Infrastructure Works	Capital Expenditure 2021 (£m)		
Sanday	£1.6		
Eday	£4.3		
Stronsay (Whitehall)	£4.9		
Westray (Rapness)	£4.1		
Papa Westray	£17.9		
North Ronaldsay	£17.4		
Total	£50.2		

- Vessel build costs are subject to design (in response to output specification) and could vary widely depending on procurement and market conditions
  - Purchase of sister ships will provide bulk buying economies

- Operating costs can be expected to increase from around £5.8m to £8.0m per annum
- The annual operating deficit could be expected to increase from £4.4m to £6.0m



## Next Steps



### **Next Steps**

- Following the community engagement process, the Stantec, Mott MacDonald and OIC team will incorporate the findings and finalise the OBC report in late Summer 2021
- The OBC will report will be submitted to Scottish Government as part of the Council 'ask' for funding
- As discussions progress, the Commercial, Financial and Management Cases will be developed setting out how the preferred option will be funded, procured, delivered and managed
- If / when a position in principle can be reached on how the vessels and infrastructure will be

funded, **detailed design** of both the vessels and infrastructure would commence.

 The completion of the Final Business Case would be undertaken at the point of procurement, updating the OBC to reflect final costs, procurement approach etc

## What to do next

- The boards you have just read provide some areas you may wish to feed back on, but we would be happy to hear any views that you have
- As a reminder, the feedback form can be found here:

https://forms.office.com/r/a2mcWJkdLy

Any questions or comments for the study team can also be sent to <u>OIITS@stantec.com</u>

### Thank you for taking the time to read this material

